MOUNTAINS UNCOVERED

Intercomparable Maps and Statistics for 100 Selected Global Mountain Ranges

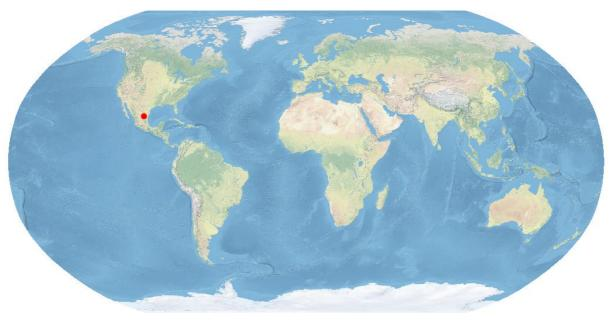
Sierra Madre Oriental

#81



Sierra Madre Oriental

The *Mountains Uncovered* series has been developed by GEO Mountains to provide a set of easily understandable and inter-comparable maps, tables, and figures spanning a range of thematic areas for 100 selected global mountain ranges. This is the report for the **Sierra Madre Oriental** mountain range. The index page shows an overview of all mountain ranges in the series.



Location of the Sierra Madre Oriental mountain range [1][2].





Table of Contents

- 1. General Information
- 2. Land Cover and Land Use
- 3. Topography
- 4. Climate
- 5. Hydrology
- 6. Cryosphere
- 7. Measurement Locations
- References
- Index
- About the Series
- About GEO Mountains

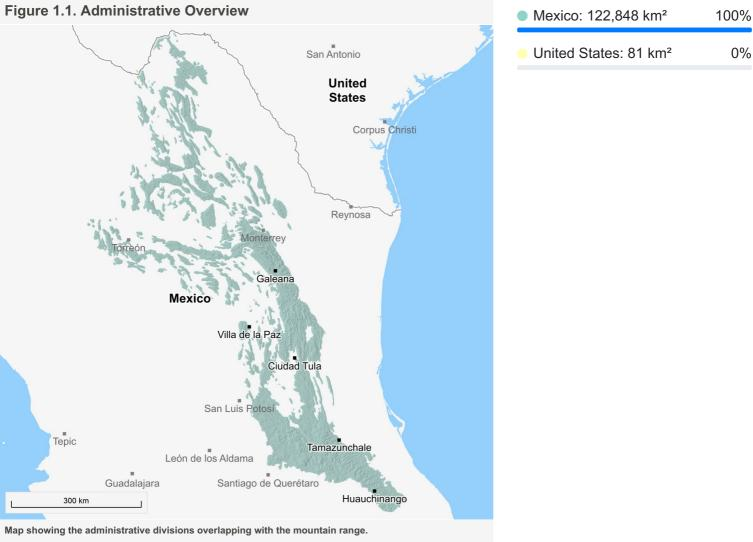




1. General Information

1.1. Administrative

The mountain range has spatial overlap with **two** different countries, as shown in Figure 1.1. The overview is based on the GADM dataset [3] of administrative divisions at Level 0.



Data: GADM [3] Background: GMBA [2], GADM [3], Natural Earth [3], Geonames [4], World Bank [22].



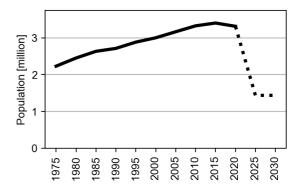


1.2. Demographics

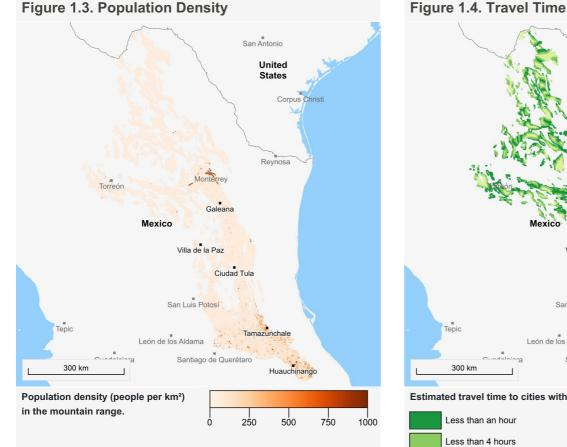
Data on the mountain range's human population are sourced from the European Commission's GHS-POP dataset [5]. According to this source, it is estimated that **3 million** people lived in the area in 2020. This is expected to **decrease to 1 million** by 2030. The largest settlements within the mountain range are **San Pedro Garza García**, **Huauchinango, Santiago, Zacatlán,** and **Tamazunchale**.

In 2020, the human population in this mountain range was estimated to be 3 million.

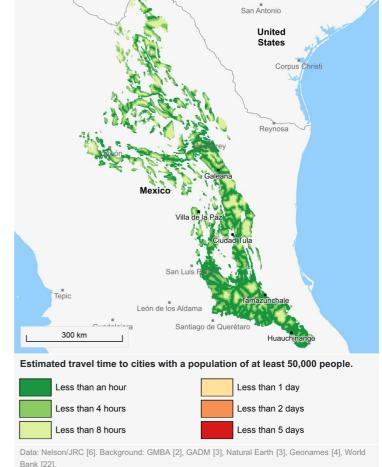
Figure 1.2. Population estimates in the mountain range from 1975-2030. The data after 2020 are projections.



The maps show the population density in the mountain range (Figure 1.3), and estimated travel time to the nearest population centre with more than 50,000 inhabitants (Figure 1.4). Estimated travel time can be useful for evaluating accessibility to services and markets.



Data: GHS-POP[5]. Background: GMBA [2], GADM [3], Natural Earth [3], Geonames [4], World Bank [22].





Mountains Uncovered v1.0, GEO Mountains 2023



Page 5 of 23

1.3. Development and Economic Indicators

The Human Development Index (HDI) is determined by a combination of indicators such as life expectancy, literacy rate, access to electricity, Gross Domestic Product (GDP), and others. In 2015, the average HDI in this mountain range was estimated to be **0.78**. This is considered to be a **high level of development**.

Table 1.2. GDP and HDI Indicators over Time

	1990	2000	2015
Gross Domestic Product	\$40 bn	\$50 bn	\$64 bn
Human Development Index	0.66	0.71	0.78
Source: Kummu et al. [7]			

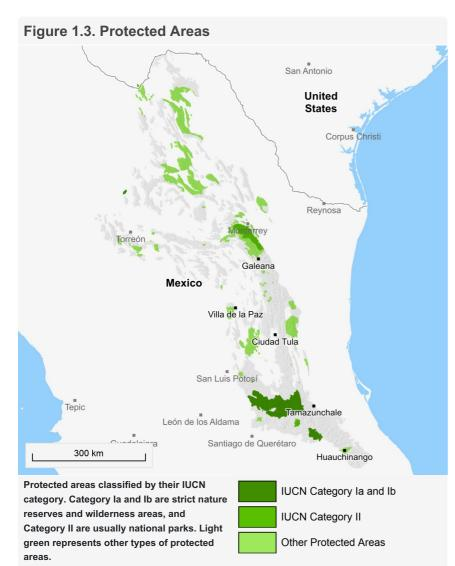
The total GDP within this mountain range in 2015 was estimated to be **\$64 billion**, an **increase of \$14 billion since 2000**. Table 1.2. shows an overview of the HDI and GDP indicators over time.





1.4. Protected Areas

Figure 1.3 shows the spatial coverage of protected areas in the mountain range according to the World Database of Protected Areas (WDPA) [8]. A total of **24%** of the mountain range is covered by a protected area. The establishment of protected areas represents a key measure to protect and conserve valuable mountain biodiverisity and ecosystems. These areas vary broadly in their aims, regulations, and effectiveness, however.



Data: World Database of Protected Areas (WDPA) [8]. Background: GMBA [2], GADM [3], Natural Earth [3], Geonames [4], World Bank [22].

A total of 24% of the mountain range is classified as protected in the World Database of Protected Areas.

The largest protected areas are:

1. C.A.D.N.R. 004 Don Martín Natural Resources Protection Area	15,202 km²
2. Río Sabinas Ramsar Site, Wetland of International	6,052 km ² Importance
3. Sierra Gorda UNESCO-MAB Biosphere Reserve	3,859 km²
4. Sierra Gorda Biosphere Reserve	3,851 km²
5. Ocampo Flora and Fauna Protection Area	3,446 km²

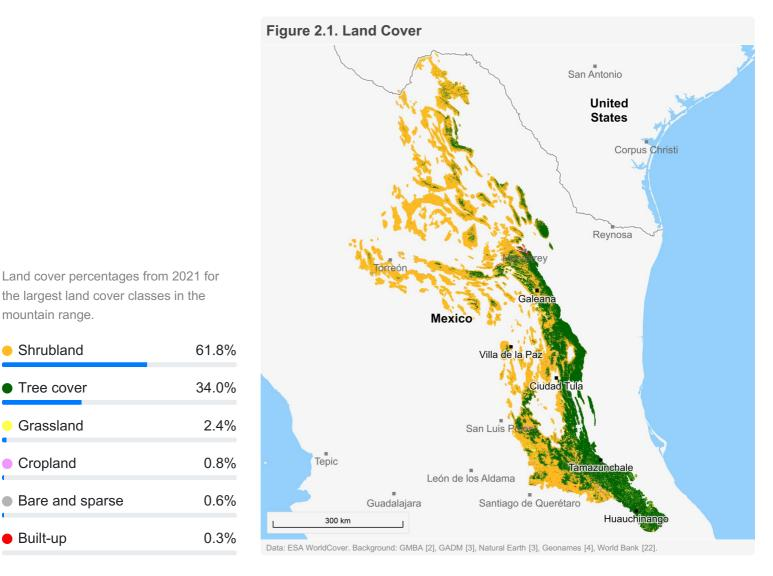




2. Land cover

2.1. Land Cover

According to the ESA WorldCover dataset [9], the most dominant land cover types in 2021 were **shrubland (61.8%)** and **tree cover (34.0%)**.



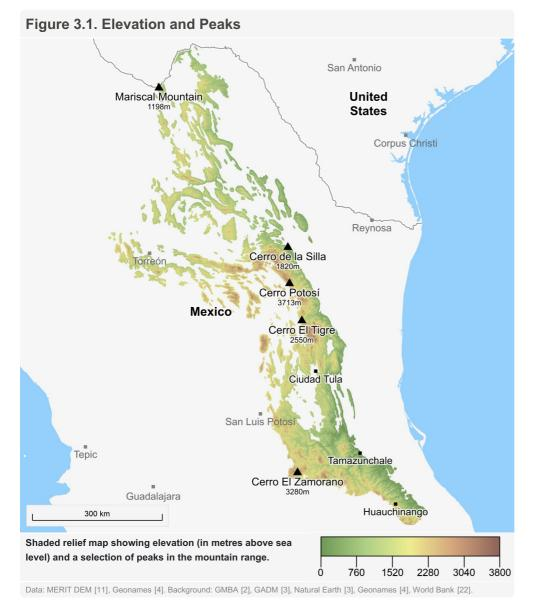
The European Commission's Global Human Settlement Layer (GHSL) [10] classifies **0.2%** of the mountain range's area as urban centre, **0.6%** as urban cluster, and **99.3% as rural**.





3. Topography

The land surface elevation ranges from a minimum of 35 m to a maximum of 3,713 m at Cerro Potosí. The mean elevation is 1,478 m. 50% of the area lies is between 1,093 m and 1,890 m, and 90% of the area lies between 516 m and 2,193 m. Figure 3.1 shows a shaded relief elevation map based on the MERIT DEM [11] and a selection of peaks from the Geonames dataset [4]. The distribution of land surface elevation strongly affects local climatic and living conditions in mountains.



Observing Mountain Environments

Figure 3.2. Distribution of elevation within in the mountain range [11].

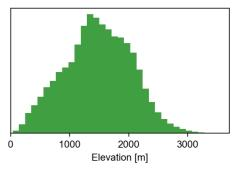


Figure 3.3. Distribution of slope steepness within in the mountain range [21].

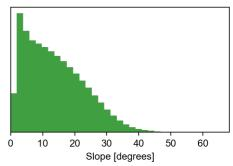


Figure 3.4. Highest peaks in the mountain range according to the Geonames [4] dataset.

1. Cerro Potosí	▲ 3,713 m
2. Cerro La Viga	▲ 3,712 m
3. Cerro de la Viga	▲ 3,600 m
4. Cerro El Zamorano	▲ 3,280 m
5. El Infiernillo	▲ 3,167 m
6. Cerro Pablillo	▲ 3,050 m
7. Cerro Alto	▲ 2,750 m
8. Cerro El Tigre	▲ 2,550 m
9. Cerro de la Vieja	▲ 2,450 m
10. Cerro del Aire	▲ 2,400 m

Page 9 of 23 Mountains Uncovered v1.0, GEO Mountains 2023



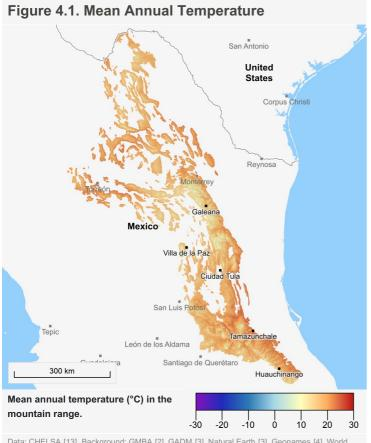
4. Climate

4.1. Temperature and Precipitation

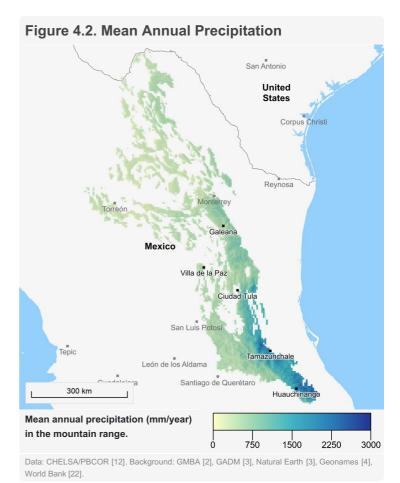
Precipitation and temperature combine to control local weather and climate, with implications for water availability, vegetation growing conditions, snow and ice accumulation, and extreme events such as floods and droughts.

The mean annual temperature across the mountain range is shown in Figure 4.1. The **mean annual temperature for the entire mountain range is 18.0°C**, but it varies geographically from a **minimum of 4.9°C** to a **maximum of 25.0°C**. The temperature data are extracted from the CHELSA climatology dataset [13].

The mean annual precipitation shown in Figure 4.2. The **mean annual precipitation for the entire mountain range is 659 mm**, but it varies geographically from a **minimum of 164 mm** to a **maximum of 2,715**. Precipitation data are bias-corrected for use in mountain environments, and are extracted from CHELSA data in the Precipitation Bias CORrection (PBCOR) dataset [12].



Data: CHELSA [13]. Background: GMBA [2], GADM [3], Natural Earth [3], Geonames [4], World Bank [22].



GEO MOUNTAINS Observing Mountain Environments Page 10 of 23 Mountains Uncovered v1.0, GEO Mountains 2023



The mean monthly temperature across the entire mountain range shown in Figure 4.3, and varies from a **maximum of 22.6°C in June** to a **minimum of 11.9°C in January**. Equivalent statistics for precipitation are shown in Figure 4.4, which vary from a **maximum of 124 mm in September** to a **minimum of 15 mm in February**.

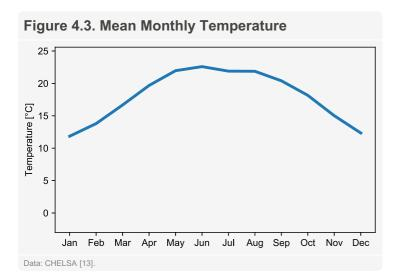
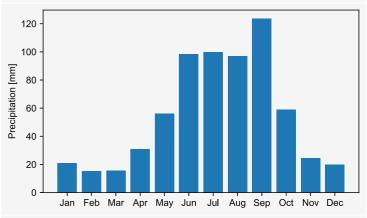


Figure 4.4. Mean Monthly Precipitation



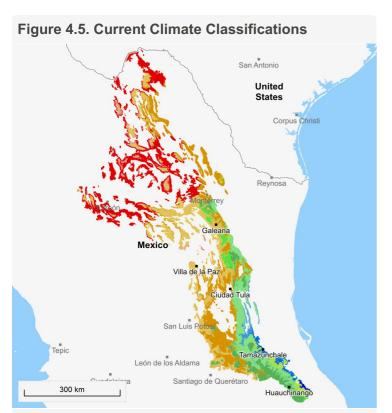
Data: CHELSA/PBCOR [12].





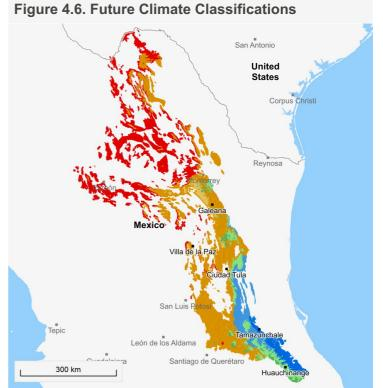
4.2. Climate Classifications

Figures 4.5 and Figure 4.6 show Köppen-Geiger climate classifications for the present day (1980-2016) and for projected future conditions (2071-2100), respectively. Future conditions are derived from an ensemble of 32 climate model projections under the RCP 8.5 "business-as-usual" scenario [14].



Köppen-Geiger climate classification for the present day (1980-2016).

Data: GloH2O [14]. Background: GMBA [2], GADM [3], Natural Earth [3], Geonames [4], World Bank [22].



Köppen-Geiger climate classification for ensemble mean projected future conditions (2071-2100) under the RCP 8.5 scenario.

Data: GloH2O [14]. Background: GMBA [2], GADM [3], Natural Earth [3], Geonames [4], World Bank [22].



Page 12 of 23 Mountains Uncovered v1.0, GEO Mountains 2023



Classification		Current	Future	Change
BSk	Arid, steppe, cold	23.3%	2.1%	▼ 21.2%
BSh	Arid, steppe, hot	23.1%	44.5%	▲ 21.4%
BWh	Arid, desert, hot	22.5%	31.5%	▲ 9.1%
Cwa	Temperate, dry winter, hot summer	12.4%	6.9%	▼ 5.5%
Cwb	Temperate, dry winter, warm summer	7.0%	1.9%	▼ 5.1%
BWk	Arid, desert, cold	2.7%	0.0%	▼ 2.7%
Cfa	Temperate, no dry season, hot summer	2.7%	0.0%	▼ 2.7%
Cfb	Temperate, no dry season, warm summer	2.5%	0.0%	▼ 2.5%
Am	Tropical, monsoon	1.8%	4.8%	▲ 3.0%
Aw	Tropical, savannah	1.5%	8.2%	▲ 6.7%
Source: GloH2O [14	4].			

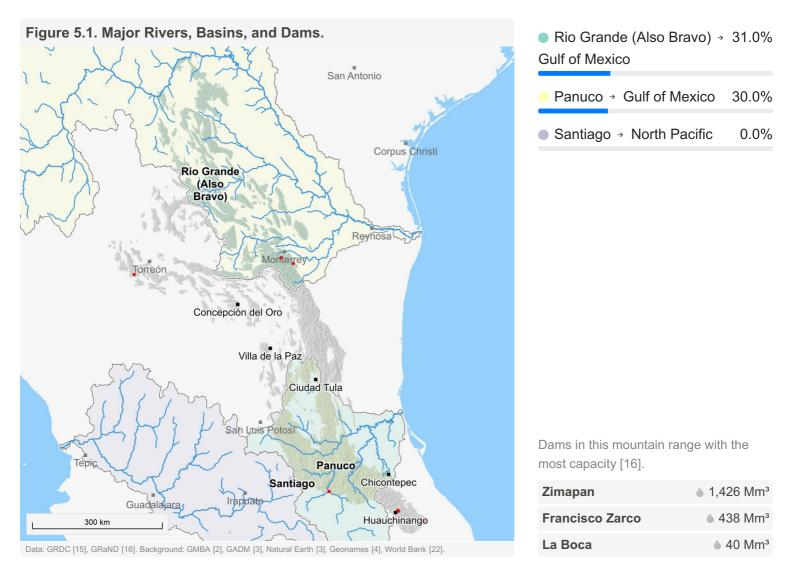




5. Hydrology

According to the GRDC Major River Basins dataset, **three major basins** intersect the mountain range [15]. The **Rio Grande (Also Bravo) has the most overlap with 31%** and drains into the **Gulf of Mexico**.

Within the mountain range, there are a total of **seven dams** listed in the Global Reservoirs and Dams (GRanD) database [16]. The main usages of these dams are **hydroelectricity (4)**, **irrigation (2)**, and **flood control (1)**. The total capacity of these dams is estimated to be **2,150 million m**³. Figure 5.1 shows major rivers, basins, and dams (red points) that intersect with this mountain range.





Page 14 of 23 Mountains Uncovered v1.0, GEO Mountains 2023



6. Cryosphere

6.1. Glaciers and Permafrost

According to the Randolph Glacier Inventory dataset there are **no glaciers** in this mountain range [17].





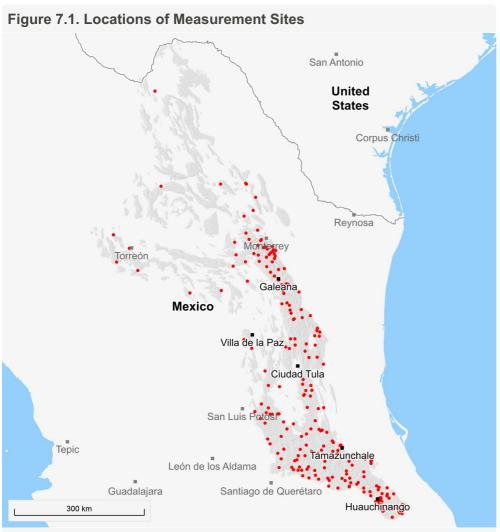
The average snow covered area in this mountain range does not exceed 1%, even in the coldest months. Maps and charts of snow covered area are therefore not shown.





7. Measurement Locations

The GEO Mountains Inventory of In Situ Observational Infrastructure (v2.0) lists a total of **235 measurement sites** in this mountain range [20]. Their locations are shown as red dots in Figure 7.1. In situ measurements are crucial for a range of scientific and practical application in mountains, yet the locations of measurement sites are often difficult to gain an appreciation of. Measurement sites include weather and climate stations, river gauging stations, networks of stations, experimental basins, and others.



Data: GEO Mountains [20]. Background: GMBA [2], GADM [3], Natural Earth [3], Geonames [4], World Bank [22].

According to the GEO Mountains Inventory of In Situ Observational Infrastructure, there are 235 measurement sites in this mountain range



Page 17 of 23 Mountains Uncovered v1.0, GEO Mountains 2023



References

1. Natural Earth Data. Via https://www.naturalearthdata.com.

2. GMBA Mountain Inventory v2. Snethlage, M.A., Geschke, J., Spehn, E.M., Ranipeta, A., Yoccoz, N.G., Körner, Ch., Jetz, W., Fischer, M. & Urbach, D. A hierarchical inventory of the world's mountains for global comparative mountain science. Nature Scientific Data.

https://doi.org/10.1038/s41597-022-01256-y (2022). Dataset: Snethlage, M.A., Geschke, J., Spehn, E.M., Ranipeta, A., Yoccoz, N.G., Körner, Ch., Jetz, W., Fischer, M. & Urbach, D. GMBA Mountain Inventory v2. GMBA-EarthEnv. https://doi.org/10.48601/earthenv-t9k2-1407 (2022).

3. GADM Global Administrative Divisions. Via https://www.gadm.org/.

4. Geonames geographical database. Via https://www.geonames.org/.

5. GHS-POP layer of the Global Human Settlement Dataset: Dataset: Schiavina M., Freire S., MacManus K. (2022): GHS-POP R2022A - GHS population grid multitemporal (1975-2030).European Commission, Joint Research Centre (JRC) PID: http://data.europa.eu/89h/d6d86a90-4351-4508-99c1-cb074b022c4a, doi:10.2905/D6D86A90-4351-4508-99C1-CB074B022C4A

6. Global Accessibility Map. Via https://forobs.jrc.ec.europa.eu/products/gam/.

7. Kummu, M., Taka, M. & Guillaume, J. Gridded global datasets for Gross Domestic Product and Human Development Index over 1990– 2015. Sci Data 5, 180004 (2018). https://doi.org/10.1038/sdata.2018.4

8. UNEP-WCMC and IUCN (2022), Protected Planet: The World Database on Protected Areas (WDPA) Cambridge, UK: UNEP-WCMC and IUCN. Available at: www.protectedplanet.net.

9. ESA WorldCover project 2023. Contains modified Copernicus Sentinel data, processed by ESA WorldCover consortium 2021. Via: https://esa-worldcover.org/.

10. Global Human Settlement Dataset (SMOD Layers). Schiavina M., Melchiorri M., Pesaresi M. (2022): GHS-SMOD R2022A - GHS settlement layers, application of the Degree of Urbanisation methodology (stage I) to GHS-POP R2022A and GHS-BUILT-S R2022A, multitemporal (1975-2030)European Commission, Joint Research Centre (JRC) PID: http://data.europa.eu/89h/4606d58a-dc08-463c-86a9-d49ef461c47f, doi:10.2905/4606D58A-DC08-463C-86A9-D49EF461C47F

11. MERIT DEM. Yamazaki D., D. Ikeshima, R. Tawatari, T. Yamaguchi, F. O'Loughlin, J.C. Neal, C.C. Sampson, S. Kanae & P.D. Bates A high accuracy map of global terrain elevations Geophysical Research Letters, vol.44, pp.5844-5853, 2017 doi: 10.1002/2017GL072874. Available via http://hydro.iis.u-tokyo.ac.jp/~yamadai/MERIT_DEM/.

12. GloH2O PBCOR dataset: Beck, H. E., T. R. McVicar, M. Zambrano-Bigiarini, C. Alvarez-Garret, O. M. Baez-Villanueva, J. Sheffield, D. Karger, and E. F. Wood, 2020Bias correction of global high-resolution precipitation climatologies using streamflow observations from 9372 catchmentsJournal of Climate 33, 1299–1315, doi:10.1175/JCLI-D-19– 0332.1

13. CHELSA V2.1 climatologies. Karger, D.N., Conrad, O., Böhner, J., Kawohl, T., Kreft, H., Soria-Auza, R.W., Zimmermann, N.E., Linder, P., Kessler, M. (2017): Climatologies at high resolution for the Earth land surface areas. Scientific Data. 4 170122.

https://doi.org/10.1038/sdata.2017.122 Available via: https://chelsaclimate.org/

 Beck, H.E., N.E. Zimmermann, T.R. McVicar, N. Vergopolan, A. Berg, E.F. Wood. Present and future Köppen-Geiger climate classification maps at 1-km resolutionScientific Data 5:180214, doi:10.1038/sdata.2018.214 (2018)

15. GRDC (2020): Major River Basins of the World / Global Runoff Data Centre, GRDC. 2nd, rev. ext. ed. Koblenz, Germany: Federal Institute of Hydrology (BfG). Available via https://www.bafg.de/GRDC/

16. Lehner, B., C. Reidy Liermann, C. Revenga, C. Vörösmarty, B. Fekete, P. Crouzet, P. Döll, M. Endejan, K. Frenken, J. Magome, C. Nilsson, J.C. Robertson, R. Rodel, N. Sindorf, and D. Wisser. 2011. High-resolution mapping of the world's reservoirs and dams for sustainable river-flow management. Frontiers in Ecology and the Environment 9 (9): 494-502.

17. Randolph Glacier Inventory 6.0. Via: https://www.glims.org/RGI/

18. Permafrost Zonation Index. Gruber, S. 2012: Derivation and analysis of a high-resolution estimate of global permafrost zonation, The Cryosphere, 6, 221-233 Via https://climatedataguide.ucar.edu/climate-data/global-permafrost-zonation-index-map

19. ESA-CCI Snow Cover Fraction data. Via: https://snow-cci.enveo.at/

20. GEO Mountains (2022). Inventory of in situ mountain observational infrastructure, v2.0. DOI: 10.6084/m9.figshare.14899845.v2 Via: https://www.geomountains.org/resources/resources-surveys/inventory-of-in-situ-observational-infrastructure

21. Amatulli, G., McInerney, D., Sethi, T. et al. Geomorpho90m, empirical evaluation and accuracy assessment of global high-resolution geomorphometric layers. Sci Data 7, 162 (2020). https://doi.org/10.1038/s41597-020-0479-6

22. World Bank administrative boundaries and disputed borders (2023) via https://datacatalog.worldbank.org/search/dataset/0038272





Index

The index shows an overview of the 100 mountain ranges in version v1.0 of the *Mountains Uncovered* series.



Africa

- 1. Albertine Rift Mountains
- 2. Central Range (Madagascar)
- 3. Drakensberg
- 4. Eastern Arc Mountains
- 5. Eastern Rift mountains
- 6. Ethiopian Highlands
- 7. High Atlas Range
- 8. High Plateaux of Katanga
- 9. Horn of Africa Highlands
- 10. Middle Atlas
- 11. Northeastern Great Escarpment
- 12. Plateau of Mozambique
- 13. Rif
- 14. Southern Rift Mountains
- 15. Tell Atlas

Eurasia

- 16. Alborz Mountains
- 17. Altyn-Tagh
- 18. Armenian Highlands
- 19. Baetic System
- 20. Balkan Mountains
- 21. Balochistan Ranges
- 22. Bayan Har Mountains
- 23. Cantabrian Mountains
- 24. Carpathian Mountains
- 25. Caucasus Mountains

Eurasia (continued)

- 26. Central Iranian Range
- 27. Central Range (Papua New Guinea) 52. Sarawat Mountains
- 28. Dinaric Alps
- 29. Eastern Sayan
- 30. European Alps
- 31. Gobi-Altai Mountains
- 32. Hellenides
- 33. Hengduan Shan
- 34. Himalaya
- 35. Hindu Kush
- 36. Honshu
- 37. Karakoram
- 38. Kunlun Mountains
- 39. Kuznetsk Alatau
- 40. Min Mountains
- 41. Mongolian Altai
- 42. Mongolian Highlands
- 43. Northern Altai
- 44. Northern Scandes
- 45. Pamir Mountains
- 46. Pontic Mountains
- 47. Pyrenees
- 48. Qiangtang
- 49. Qilian Mountains
- 50. Qionglai Shan

- Eurasia (continued)
- 51. Rila-Rhodope Massif
- 53. Sistema Iberico
- 54. South European Highlands
- 55. Southern Scandes
- 56. Taiwan
- 57. Tanggula Mountains
- 58. Taurus Mountains
- 59. Tian Shan
- 60. Transhimalaya
- 61. Ural Mountains
- 62. Western Sayan
- 63. Yunnan-Guizhou Plateau
- 64. Zagros Mountains

North America

- 65. Alaska Range
- 66. Appalachian Mountains
- 67. British Columbia Interior
- 68. Canadian Rockies
- 69. Cascade Range (North America)
- 70. Central Montana Rocky Mountains
- 71. Coast Mountains
- 72. Colorado Plateau
- 73. Columbia Mountains
- 74. Cordillera Centroamericana
- 75. Great Basin Ranges
- 98. Meseta Patagónica 99. Patagonian Andes

97. Dry Andes

100. Sierras Pampeanas

North America (continued)

78. Saint Elias Mountains

79. Sierra Madre del Sur

81. Sierra Madre Oriental

82. Sierra Nevada (USA)

83. South-Central Alaska

Oceania

South America

88. Altiplano

84. Southern Rocky Mountains

86. Western Rocky Mountains

85. Trans-Mexican Volcanic Belt

87. Southern Alps (New Zealand)

89. Cordillera Central (Northern Andes)

90. Cordillera Central (Central Andes)

93. Cordillera Occidental (Central Andes)

95. Cordillera Oriental (Northern Andes)

96. Cordillera Oriental (Central Andes)

94. Cordillera Occidental (Northern Andes)

91. Cordillera de la Costa (Chile)

92. Cordillera de Mérida

80. Sierra Madre Occidental

76. Greater Yellowstone Rockies

77. Idaho-Bitterroot Rocky Mountains



Mountains Uncovered v1.0, GEO Mountains 2023



Page 19 of 23

About the Series

Aims

The *Mountains Uncovered* series (v1.0) aims to provide an easily understandable overview of the key characteristics of 100 selected mountain ranges around the world. Comparisons between mountain ranges can also readily be made. The series was developed by collating and visualising a variety of current global scale data products. We hope that the series will be a useful resource for researchers, policy-makers, environmental managers, educators, and others seeking to better understand the Earth's major mountain regions, and that over time it will inspire the generation of additional datasets, analyses, and products.

Citation and Sharing

The *Mountains Uncovered* series (v1.0) has been developed on the basis of exclusively open global spatial datasets. In turn, all visualisations, statistics, and code generated are shared under the Creative Commons BY 4.0 license. You may use, distribute, and reproduce the product in any medium, provided appropriate acknowledgement is given. Please cite the series as:

GEO Mountains (2023). The Mountains Uncovered Series: Intercomparable Maps and Statistics for 100 Selected Global Mountain Ranges (v1.0). doi: 10.5281/zenodo.8010166

Before the reuse of the products, the licence terms associated with the underlying third-party datasets should be carefully checked, and those datasets should also be appropriately cited; please see the reference list provided for further details and links.

GEO Mountains assumes no responsibility and accepts no liability for the product's use, and remains neutral with respect to the locations of any borders and the place names shown in the third-party datasets employed.

Limitations

Users should note that data and information are limited in many mountain regions around the world. As a result, the figures, maps, and graphs presented in this series are associated with uncertainties, and these uncertainties must be taken into account when interpreting the information given.





To ensure that any comparisons made between individual mountain ranges are as fair as possible, globalscale datasets were used (without any additional modification). Consequently, the series does not necessarily represent a compendium of the "best" data available in any given mountain range or local area, but rather a common, generally intercomparable set. For applications at local and regional scales, alternative datasets to those shown may be more suitable.

Indeed, in parallel to the ongoing development of the global series, more local and regional "bottom-up" engagements and activities to improve the quality and availability of data should also be undertaken, since data on these scales also play a crucial role in supporting decision-making for the benefit of mountain people and ecosystems.

Get Involved

While many global mountain regions remain notoriously data-scarce, new datasets are being released regularly. If you are aware of any datasets you would like us to consider including in a potential future release, please provide the necessary details via this form. Likewise, if you become aware of any errors, omissions, or other potential modifications that could be made in a future version, please let us know via the same form. By taking these actions, you will help us expand the scope and improve the impact of the *Mountains Uncovered* series. Feedback concerning the underlying datasets will be collated and shared with the relevant organisations or data providers.

Contact

For any general queries or comments, please contact: geomountains@mountainresearchinitiative.org

Many thanks for your interest, support, and contributions to global mountain data, policy, and education!





Developed with:

A contribution from:

Supported by:







Ę

Schweizerische Eidgenossenschaft Confédération suisse Confederazione Svizzera Confederaziun svizra

Swiss Agency for Development and Cooperation SDC

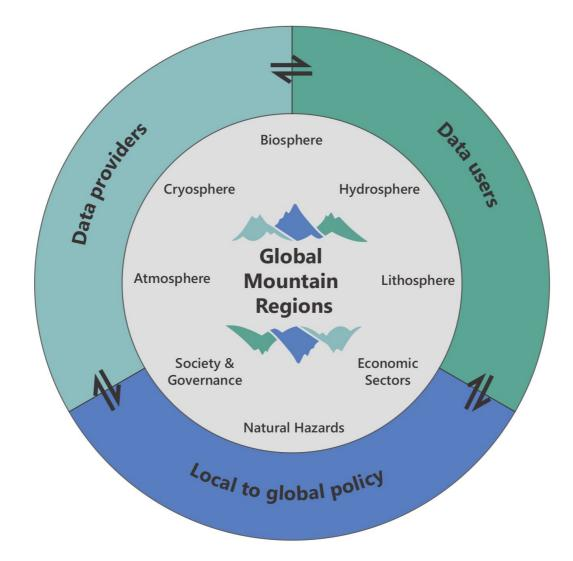


Page 22 of 23 Mountains Uncovered v1.0, GEO Mountains 2023



About GEO Mountains

GEO Mountains is an Initiative of the Group on Earth Observations (GEO). It aims to bring together research institutions and mountain observation networks to enhance the discoverability, accessibility, and use of a wide range of relevant data and information pertaining to environmental and socio-economic systems – both in situ and remotely sensed – across global mountain regions. In doing so, we hope to help facilitate scientific advancements and support decision makers at local, national, and regional levels. The figure below illustrates the scope of the Initiative.



GEO Mountains is an open and inclusive network. We aspire to follow the principles of open data and open science wherever possible.



Page 23 of 23 Mountains Uncovered v1.0, GEO Mountains 2023



