



A mobile crowdsensing app for improved maritime security and awareness



Davide Moroni, Gabriele Pieri, Marco Reggiannini, Marco Tampucci







PerCom – DEMO SESSION MARCH 23, 2022



Outline

- S4E project: Safety & security systems for sea environment
- The role of crowd sensing in the marine-maritime domain
- App
 - Scope and design
 - Demo
- Future plans and conclusions

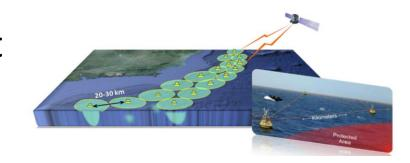






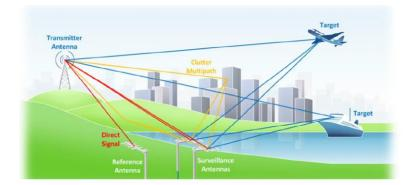
S4E project

Safety & Security Systems for Sea Environment (S4E) project



An intelligent integrated systems for:

- pervasive and continuous monitoring
 - In ports, protected marine areas, remote coasts, river mouths, oil platforms, or waste water discharges
- simplified surveillance & increased safety in marine protected areas
- supporting navigation and simplifying surveillance in coastal marine areas
 - using active sensors, both with fixed and mobile
 - through passive sensors, based on the intelligent use of opportunistic sources

















- Advanced early warning systems for the protection of coastal marine areas and the protection of citizens of port cities
 - X-band radar sensors arranged along the coast and / or mounted on cooperating ships + available satellite assets
 - identify the presence of spills at sea
 - predict the impact area on the coast, for risk management or, in general, the direction and speed of propagation.
 - enable prompt response and mitigation actions
- Interactive app for sailors and citizens
 - not just users but engagement and awareness

Crowd Sensing for the sea

- Deploy the smartphone as a sensing and communication device
 - to collect and transmit relevant data about the status of the sea, the presence of pollutants and other hazards
 - thanks to the help of volunteers
- Convergence between citizen science, environmental monitoring and mobile sensing
- Expected benefits:
 - Extended coverage for areas of interest
 - More timely reports with respect to remote sensing
 - Awareness-raising on the themes of marine safety and marine protection







S4E App





Data server

- { REST:API } Rest API
- postGIS DB
 - Spatial queries support, filtering, visualization and analysis



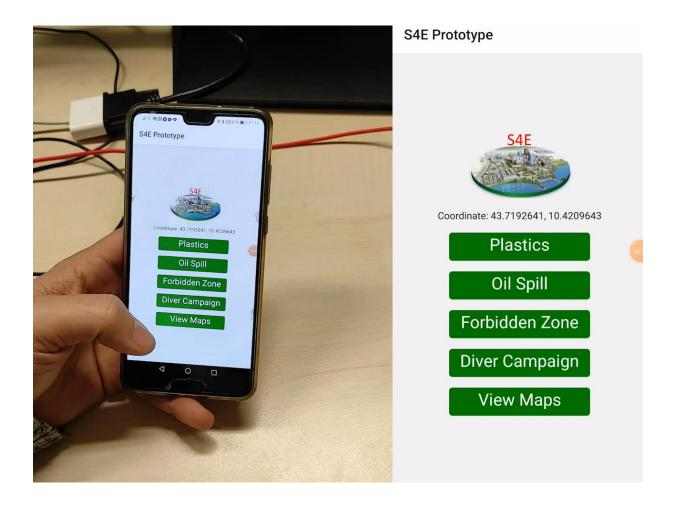


Data

server



S4E Demo









© Conclusions and plans for the future

- Proposal of a mobile crowd sensing app
 - Enabling citizen science
 - Providing reports for sea safeguard and citizen safety
 - In the framework of a wider integrated project for safety and security
- Forthcoming releases:
 - Inclusion of GeoServer for providing WMS according to OpenGeoSpatial consortium standards
- Future works:
 - Image acquisition through the app for additional evidence
 - Integration of computer vision and Artificial intelligence paradigms for image understanding
- Planned testing:
 - Acquisition campaigns in the framework of S4E and H2020 Nautilos project





Bibliografy

- [1] D. Moroni, G. Pieri, and M. Tampucci, [®]Environmental decision support systems for monitoring small scale oil spills: Existing solutions, best practices and current challenges," Journal of Marine Science and Engineering, vol. 7, no. 1, p. 19, 2019.
- [2] M. D'Acunto, D. Moroni, A. Puntoni, and O. Salvetti, "Optimized dislocation of mobile sensor environments networks on large marine using voronoi partitions," Journal of Marine Science and Engineering, vol. 8, no. 2, p. 132, 2020.
- [3] D. Moroni, G. Pieri, O. Salvetti, M. Tampucci, C. Domenici, and A. Tonacci, "Sensorized buoy for oil spill early detection," Methods in Oceanography, vol. 17, pp. 221–231, 2016.
- [4] Z. Li, F. Santi, D. Pastina, and P. Lombardo, Multi-frame fractional fourier transform technique for moving target detection with space-based passive radar," IET Radar, Sonar & Navigation, vol. 11, no. 5, pp. 822–828, 2017.

- [5] M. Goodchild, "Neogeography and the nature of geographic expertise," Journal of location based services, vol. 3, no. 2, pp. 82-96, 2009.
- [6] M. Martinelli and D. Moroni, "Volunteered geographic information for enhanced marine environment monitoring," Applied Sciences, vol. 8, no. 10, p. 1743, 2018.
- [7] D. Moroni, G. Pieri, M. Tampucci, and O. Salvetti, "A proactive system for maritime environment monitoring," Marine pollution bulletin, vol. 102, no. 2, pp. 316-322, 2016.
- [8] Meta Platform, Inc., "React native," https://reactnative.dev/, 2021, last reviewed March 8, 2023.
- [9] Open Geospatial Consortium, "PostGis," https://postgis.net/, 2021, last reviewed March 8, 2023.
- [10] —, "GeoServer," http://geoserver.org/, 2021, last reviewed March 8, 2023.
- [11] C. Wilson, D. Robinson, and R. A. Simons, "Erddap: Providing easy access to remote sensing data for scientists and students," in IGARSS 2020-2020 IEEE International Geoscience and Remote Sensing Symposium. IEEE, 2020, pp. 3207–3210.

