Heritage-BIM

FAIR implementation for NI4OS-Europe service providers 29 April 2022

Dr. Georgios Artopoulos Assist. Professor The Cyprus Institute



Built Heritage



Industry standards

Class Allocation What am I?

Type Definition More accurate allocation

Interaction Which objects can Laffect?

Geometry What are my measures?

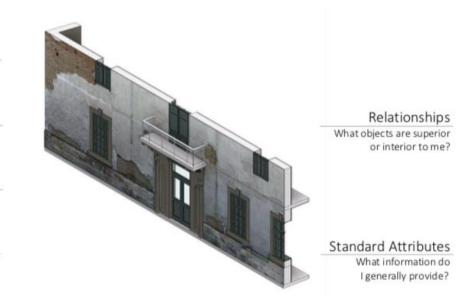


Figure 4 – IFC classes and types diagram

ISO 16739, Industry Foundation Classes (IFC) for data sharing in the construction and facility management industries, International Standardisation Organisation, Geneva, Switzerland (2013).

ISO 10303-11, Industrial automation systems and integration – Product data representation and exchange – Part 11: Description methods: The EXPRESS language reference manual, 2004, International Standardisation Organisation, Geneva, Switzerland.

National Initiatives for Open Science in Europe – H2020 Research and Innovation action – contract no. 857645



Needs

- Semantic interoperability
- Technical interoperability

Use of a set of interoperable, flexible, and open, standards covering different domains;

Support of distributed data integration, linking and tracking at data level.

National Initiatives for Open Science in Europe – H2020 Research and Innovation action – contract no. 857645



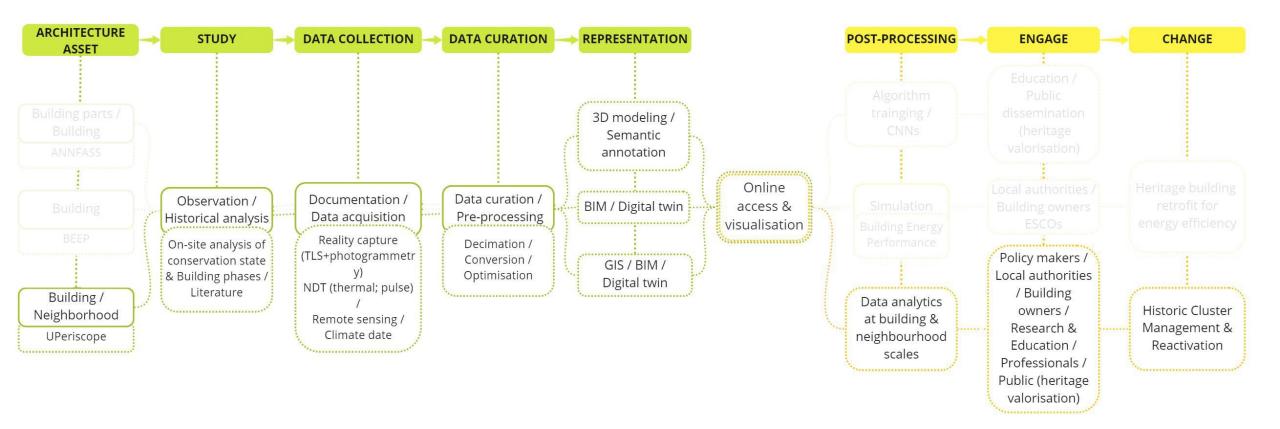
Suggested framework for the implementation of standards



research area for social sciences and humanities

Communication across platforms requires:

- a) b)
- the provision of "meaningful" metadata the use of standardised ontologies and controlled vocabularies
- the use of widely adopted knowledge representation C) languages
- d)
- the compliance of metadata with a specific encoding and the introduction of a common set of principles for data e interlinking in the Semantic Web.

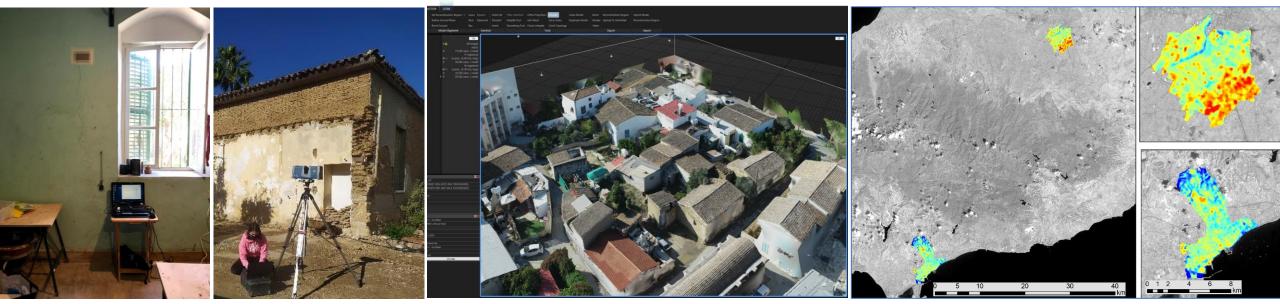


Urban PERIsCOPE: "Portal for heritage buildings integration into the contemporary built environment". This project has received funding from the European Union's Horizon 2020 research and innovation programme under grant agreement No 857645 and under INTEGRATED/0918/0034 and the Government of the Republic of Cyprus through the Directorate-General for European Programmes, Coordination and Development. https://uperiscope.cyi.ac.cy/

UDigiSH Digital practices for the Study of urban Heritage



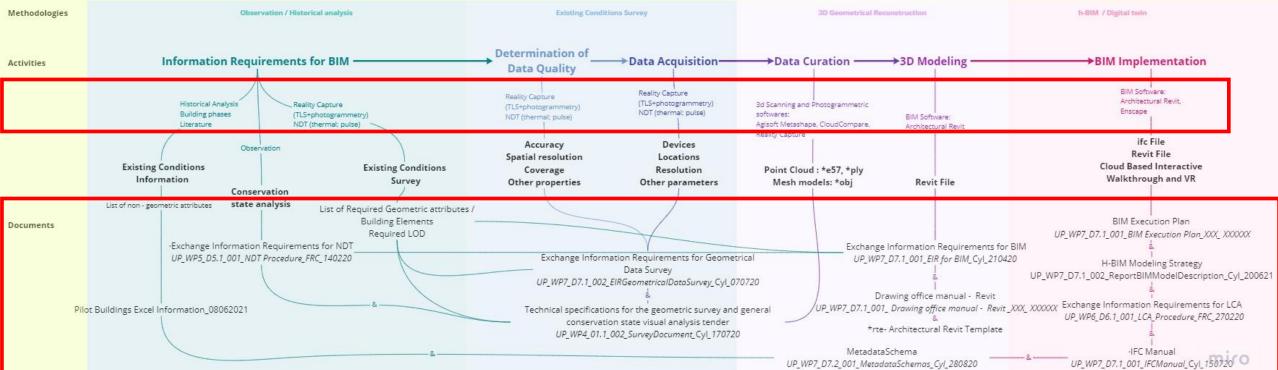




NDT at Strovolos pilot building.

TLS 3D documentation.

Aerial documentation of pilot building block at Strovolos. Surface temperatures over Limassol and Strovolos pilot areas Scan - to - BIM³



H-BIM Modeling Strategy






Conservation state analysis

C.L.J. Building Channel Inspection	AALA Bulling Denses Insurance	Tell B Face 1 And
References Surger Bases States (Common Con- Common	Total Contraction	Nex.
Name Annum		Control Control <t< td=""></t<>
 Sections, Sections, Sec	Concentration Concent	Vieweite Vieweite New Vieweite Antonio New Vieweite Antonio Charlos and Antonio Vieweite Vieweite Antonio Charlos and Antonio Carpon
And the second state of th	Anding the of a characteristic of a m A Standard Barry II Statistical Control of Statistica	Selling data Selling data<
Conservation of the specify the control of the function the building theory and the specify the specific specif	Conservations appending to sealing of the sector of the first field of the first part of the form sector of the first sector o	Transmittan gold, in some office of history in blance
 Technics of a risk bills data as a providence with books to be earlief and Technics of a risk bills data day to recommendity books to be earlief and 	 Followhold is a similar to be set bill one set by to express of b. 	 The soft is capable for under later answering that the same self area.

Existing Conditions Survey





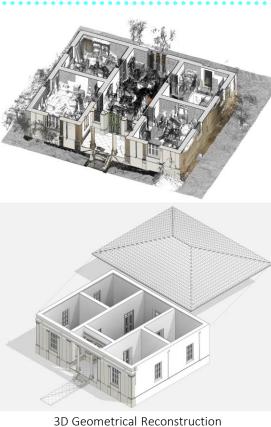
Families Generation / Classification & Material Composition



Structural and thermal condition integration with NDT

A series of project parameters are imported to Revit -Project information section as shared parameters to enrich the model with all the historical data: Construction, Current conditions, Owner, Original Use, Date, Period, Main material, Finishings, Municipality, Occupation Status, Repository Location, Listing Status etc.

Historical Data Integration



of Cultural Asset





2D drawings



4D typology

The Party and						
and the state of						
and the state of						





5D -BOQ

6D -LCA

H-BIM – Digital twin OUTPUT



Layers

Ð

8

é.

10 A 10



Online access to Digital Twins and environmental data at historic cluster scale.



Dynamic exploration of surface temperatures in 3D GIS.





Metadata in IFC files

J. Beetz, W. van den Braak, R. Botter, S. Zlatanova and R. de Laat, Interoperable data models for infrastructural artefacts: a novel IFC extension method using RDF vocabularies exemplified with quay wall structures for harbors, in eWork and eBusiness in Architecture, Engineering and Construction, CRC Press, 1146 Vienna, Austria, 2014, pp. 135–140.

•



Metadata

The built environment, environmental conditions and architectural records can be grouped as:

- information about identification of the asset,
- information about the location and environment,
- data about documentations and source of the asset,
- information about the structure of the building and its component parts,
- information about activities occurred at the moment of the survey
- restrictions of use,
- administrative information.

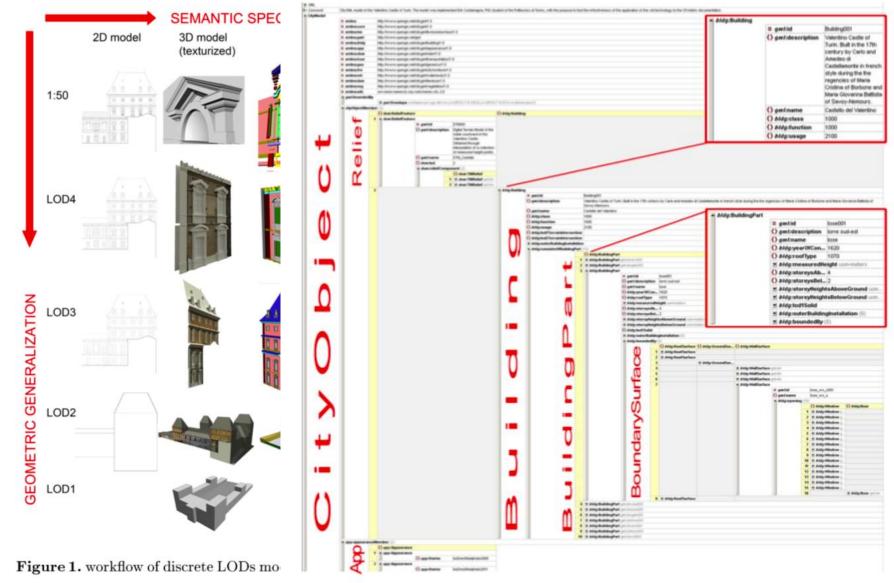
State-of-the-art



Semantic Models for Architectural Heritage Documentation

Erik Costamagna¹, Antonia Spanò¹

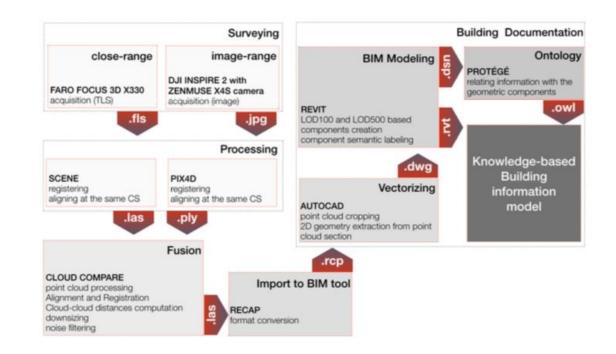
¹Politecnico di Torino, viale Mattioli 39, 10125 Torino Italy {erik.costamagna,antonia.spano}@polito.it



State-of-the-art



Workflow for knowledge-based BIM



Eloisa Dezen-Kempter, Camila Kimi Cogima, Pedro Victor Vieira de Paiva, Marco Antonio Garcia de Carvalho, BIM for Heritage Documentation: An ontology-based approach, eCAADe 36, p. 213

Built heritage in historic clusters



Map common fields of metadata attributes

Metadata Schemas -- Matching of elements ¶

■ CARARE2.0 [.] *¤	MIDAS XML Monument Schema **¤	IFC¤	CityGML	CityJSON
Record-information:¶ Unique ID <u>assigned</u> , by- the content provider.¤	Asset ID¤	Parcel: 11 Unique code assigned; by the public authorities: 11 -11 New Project information generate;: Data Parcel: H	¤	ж
Designation: ¶ The pame of the spatial- asset and the identifier (ID) and may be; repeated if, for example, a building/spatial- structure is known, by more than one pame or has more than one ID- number, #	Building <u>name</u> ¤	Building name: ¶ The name, of the cultural heritage, building assigned, by- the UP team. ¶ ¶ ¶ Default Project information parameter: Identify: Data -Building Nameti	д	д
 Description: ¶ Includes the features of the site, building, and the born-digital 2D or 3D- models. ¤ 	н	Description: ¶ Includes the typology; of the cultural heritage building. ¶ ¶ New Project information- garanteter: Construction - Description:	д	ж
General-type:-¶ A broad classification of the general type of the physical asset or born- digital record intended to enable spaces buildings and landscape sites to be distinguished from other objects. ¹	Monument type#	Historical style: ¶ A classification related to bath general type and main features of a building that makes the cultural bettage: asset notable and bistorically, identifiable: ¶ ¶ New Project information- BISINGSUSS: Construction	ж	Ħ

Building construction:

the IFC schema of the construction industry <u>https://technical.buildingsmart.org/standards/ifc/ifc-schema-specifications/</u>

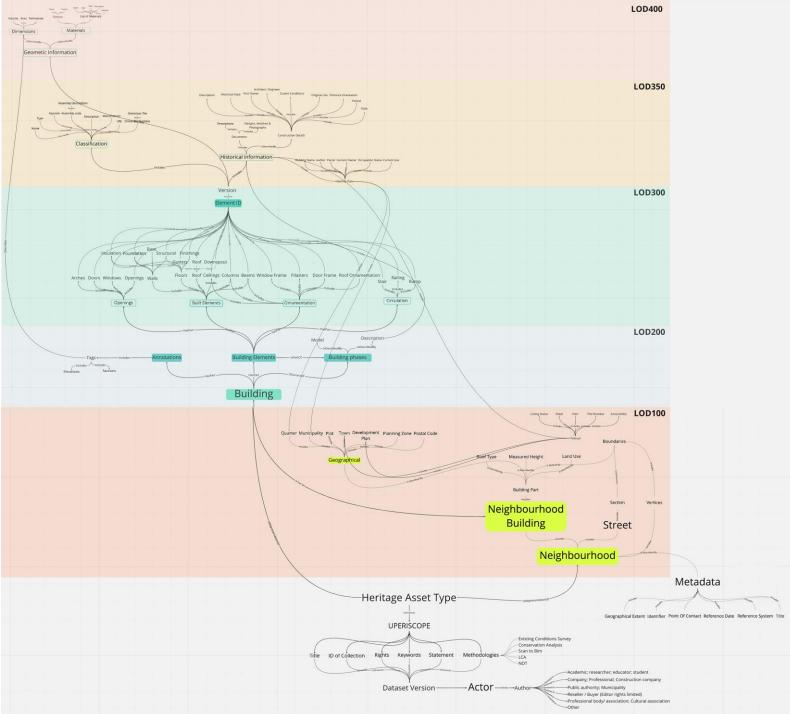
Built heritage , monuments and sites:

MIDAS (English Heritage Listed Building System) & the CARARE2.0 metadata schema, which is based on MIDAS schema for built heritage and monuments: <u>https://www.jiscmail.ac.uk/cgi-</u>

bin/filearea.cgi?LMGT1=FISH&a=get&f=/MIDASXMLCaseStudy_LBS.htm and https://pro.carare.eu/documents/8/the_carare_metadata_schema2.pdf

Historic cluster & neighbourhood scale:

the CityGML & recently CityJSON metadata schema for building (<u>http://schemas.opengis.net/citygml/building/2.0/</u>);



Process graph to structure and enable the integration of multiple datasets on the UP platform



New schema

The Built Env_Asset information set would include the following elements:

- Record_information: unique ID assigned by the content provider;
- Designation: the name of the spatial asset and the identifier (ID) and may be repeated if, for example, a building/spatial structure is known by more than one name or has more than one ID number;
- Description: includes the features of the site, building, and the born-digital 2D or 3D models;
- General_type: is a broad classification of the general type of the physical asset or born digital record intended to enable spaces, buildings and landscape sites to be distinguished from other objects.
- Actors: represents the actors involved with this place; actors include for example creators, builders, owners, inhabitants and individuals who have an association with the site or building.
- Listing: is an information about any designations for a site or building which provide it with protection in law;
- Conditions: is about the condition of a site or building;

•••



New schema

- Provenance: (source = DCMI Terms) is a free-text statement of any changes in ownership and custody of the resource since its creation that are significant for its authenticity, integrity, and interpretation, e.g., transformations of the site of building as originally produced, addition of auxiliary structures, or other changes; note that this 'administrative' provenance has nothing to do with the digital provenance concept, nor with construction material provenance.
- Characters: is a set of information to describe the character of the space. The information includes: o Structure_asset_type classifies the site or building with respect to its function or use, e.g., house; o Temporal; about time;
- o Materials: is about the basic materials of which a spatial asset is composed, e.g., brick, stone, tile, paper etc. Use of a controlled vocabulary is recommended, and the vocabulary used may be indicated using an attribute;
- o Dimensions:
- Extent is to note the part of the spatial asset being measured, e.g. foundations;
- Measurement type is referred to height, length, width, depth, shape;
- Units e.g. metres, centimetres;
- Scale;
- Value is an attribute registering the accuracy of the measurement to be indicated (exact, approximate);

National Initiatives for Open Science in Europe – H2020 Research and Innovation action – contract no. 857645



New schema

- Spatial: is information about the place at which the spatial asset is located, included named places, postal address, the map coordinates and geometry of the asset.
- Repository_location: identifies the institution which custodies the artefact and possibly the current location;
- Publication_statement;
- Rights: is a statement about any rights associated with the asset;
- References: are sources of information about the asset in publications and archival sources (for example, bibliographic references etc.). The information includes:
- Appellation: is the name given to the information source;
- Actors: is the creator, author, contributor, editor, etc.;
- Type includes archive, file, record, book, chapter, article etc.;
- Rights:
- Publication statement:
- Note
- Link is the URL where users can find the reference online;
- has_representation: is the relationship between an asset and a digital resource/repository in which it is represented.



Semantic web

 ifcOWL ontology: <u>https://standards.buildingsmart.org/IFC/DEV/IFC4/ADD2</u> <u>TC1/OWL/index.html</u>

P. Pauwels and W. Terkaj, EXPRESS to OWL for construction industry: Towards a recommendable and usable ifcOWL ontology, *Automation in Construction* 63 (2016), 100–133.

 BOT ontology BOT: the Building Topology Ontology of the W3C Linked Building Data Group M.H. Rasmussen, P. Pauwels, M. Lefrançois, G.F. Schneider, C. Hviid and J. Karlshøj, Recent changes in the Building Topology Ontology, in: 5th Linked Data in Architecture and Construction Workshop, Dijon, France, 2017.



The Project PERIsCOPE INTEGRATED/0918/0034 is co-financed by the European Regional Development Fund and the Republic of Cyprus through the Research Innovation Foundation.



Project email: <u>info.UPeriscope@cyi.ac.cy</u>
Project website (M6): <u>http://uperiscope.cyi.ac.cy/</u>



This document is copyright of partners of PERIsCOPE Portal for hERItage buildingS integration into the COntemPorary built Environment. It is released under a Creative Commons license Attribution - Non-Commercial -Share alike 4.0 international (CC BY-NC-SA 4.0).