

Science and Technology **Facilities** Council

Natural

Environment **Research Council**

Developing Community standards-based Search Tools for Earth System Model Data using STAC

Richard Smith¹, Philip Kershaw¹, Ag Stephens², Rhys Evans², Aparna Radhakrishnan³, V. Balaji³, Ryan Abernathey⁴











National Centre for Earth Observation ATURAL ENVIRONMENT RESEARCH COUNCIL



Overview

1 What are we looking to solve?

A look at our shared problem

2 STAC Overview

What is STAC?

3 Proposed Solution

System including indexing framework, server and clients





Background

The CEDA Archive

- Holds > 13 PB of atmospheric and earth observation data
- Data from many different sources
- 7300 datasets in the CEDA catalogue
- 344+ million files
- +200,000/day
- Our data is stored on POSIX disk, Tape archive and Object Store



Background

ESGF

International collaboration that develops, deploys and maintains software infrastructure for the management, dissemination, and analysis of model output and observational data.

Data catalog comprises several observation and modelled datasets.

Pangeo

Community promoting open, reproduceable, scalable science. Aims to coordinate scientists, software and computing to further research. Looking for a cataloguing standard (familiar with Intake) Converting popular data to Cloud Optimised Formats (Zarr) with Google Cloud and Amazon

What do we want?

Develop a search tool which allows users to perform faceted search and find the relevant data for their use-case, taking into account the heterogeneity of the data.

It needs to

- Allow low level search of all items (granules)
- Work with different domains/vocabularies
- Provide faceted search
- Handle heterogeneous datasets
- Be scalable
- Also comprise an indexing framework to generate content



What have we tried?

Intake Catalogs (PANGEO)

- Static
- Scales to a certain extent
- Familiarity in the community

ESGF Search

- Proprietary API format
- Complex publication process
- Provides rich faceted search

File-based Search (CEDA)

- Leverages Elasticsearch
- Quick and scalable search
- Powers light-touch directory browser

Benefits of Shared Approach

- Community only needs to learn one API
- Shared development effort
- Expanding scope and use cases allows solutions to be found for common issues



Shared Problem

We think this problem is common among data providers with heterogeneous data.

We are actively looking for collaborators to work with us on this





Science and Technology Facilities Council Natural Environment Research Council

STAC Overview





What is STAC?

"The SpatioTemporal Asset Catalog (STAC) specification provides a common language to describe a range of geospatial information, so it can more easily be indexed and discovered. A 'spatiotemporal asset' is any file that represents information about the earth captured in a certain space and time.

The goal is for all providers of spatiotemporal assets (Imagery, SAR, Point Clouds, Data Cubes, Full Motion Video, etc) to expose their data as SpatioTemporal Asset Catalogs (STAC), so that new code doesn't need to be written whenever a new data set or API is released."







What is STAC?

- Based on OGC API Features
- JSON formatted response and data standard
- Extension is encouraged
- Requires temporal and spatial attributes
- Available as either a static or dynamic API
- Strong community engagement



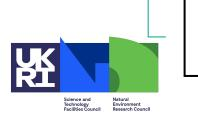


What is STAC?

"Catalog - a simple, flexible JSON file of links that provides a structure to organize and browse STAC Items."

"Collection - an extension of the STAC Catalog with additional information such as the extents, license, keywords, providers, etc. that describe STAC Items that fall within the Collection."

"Item - the core atomic unit, representing a single spatiotemporal asset as a <u>GeoJSON</u> feature plus datetime and links."



"Assets - an object that contains a URI to data associated with the Item that can be downloaded or streamed."

https://stacspec.org/


What is STAC? - For us

Collection - Set of items with a common vocabulary/DRS (e.g. CMIP6)

Item - Meaningful group of 1+ files (e.g. ESGF atomic Dataset)



Asset - Single data file (e.g. one NetCDF file)



STAC – Static or Dynamic?

Static Catalogs – A set of interlinked JSON files which can be navigated hierarchically (navigation is set)

Dynamic Catalogs – Use the STAC API to provide enhanced navigation and search capability (can perform item search, faceted search, etc.)



Public listing of catalogs: https://stacindex.org/catalogs#/

STAC Ecosystem

Active community

- Public register of tools (https://stacindex.org/ecosystem)
- Public register of catalogs (<u>https://stacindex.org/catalogs#/</u>)
- Community Extensions (<u>https://github.com/stac-extensions/</u>)

Documentation

- STAC Specification (<u>https://github.com/radiantearth/stac-spec</u>)
- STAC API Specification (<u>https://github.com/radiantearth/stac-api-spec</u>)



https://stacindex.org/ecosystem

Ecosystem

A list of software and tools for STAC.

Filter by Category API CLI Client Data Creation Data Processing Other Validation Visualization All Server Static Filter by Programming Language C# HTML Java JavaScript Other PHP Web Python Scala Filter by STAC Extension All Checksum (deprecated) Collection Assets Data Cube Electro-Optical File Item Asset Definition Label Point Cloud Processing Projection Single File STAC SAR Satellite Scientific **Tiled Assets** Versioning Indicators View Geometry Timestamps Filter by STAC API Extension Item Search - Query (deprecated) All Item Search Item Search - Context OGC API - Features OGC API - Features - Transactions

DotNetStac

.Net library for working with STAC. In a nutshell, the library allows manipulating STAC documents (Serialization/Deserialization) with properties represented in enhanced objects such as geometries, time stamp/period/span, numerical values and many more via STAC extension plugins engine.

Categories: Client Data Creation Validation

EODAG

Python

C#

EODAG is a CLI tool and a Python framework for searching, aggregating results and downloading EO data through a unified API regardless of the data provider. It can be run as STAC client (for STAC API providers or static catalogs) or server (STAC API proxy for configured non-STAC providers).

Categories: API CLI Client Server Static Supported Extensions: Electro-Optical SAR Satellite Scientific View Geometry

Supported API Extensions: Item Search Item Search - Context OGC API - Features

STAC Ecosystem

https://stacindex.org/ecosystem

Some issues

- "ST" (Spatial and Temporal) in STAC is mandatory
 - CEDA holds Martian datasets
- Dynamic facet reduction (based on search context) not yet in the spec

Initially gained traction with Earth Observation community. Challenges with model data include:

- Rotated grids
- Non-standard dates (paleo-climatology, non-standard calendars)



Given the flexibility of STAC and community engagement, we feel STAC fulfils the majority of our requests and can be adapted to fill others.





Science and Technology Facilities Council Natural Environment Research Council

Progress So Far

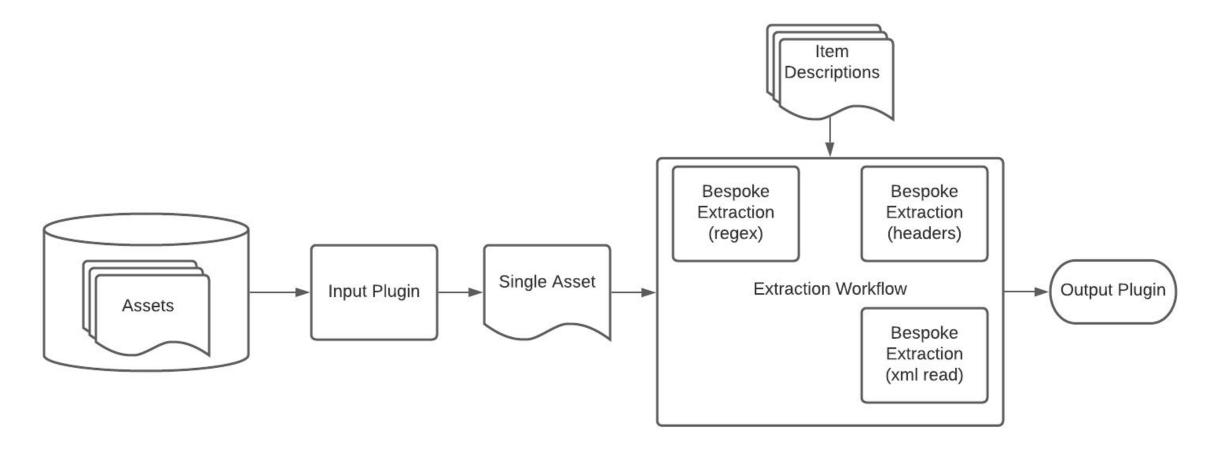


Overview



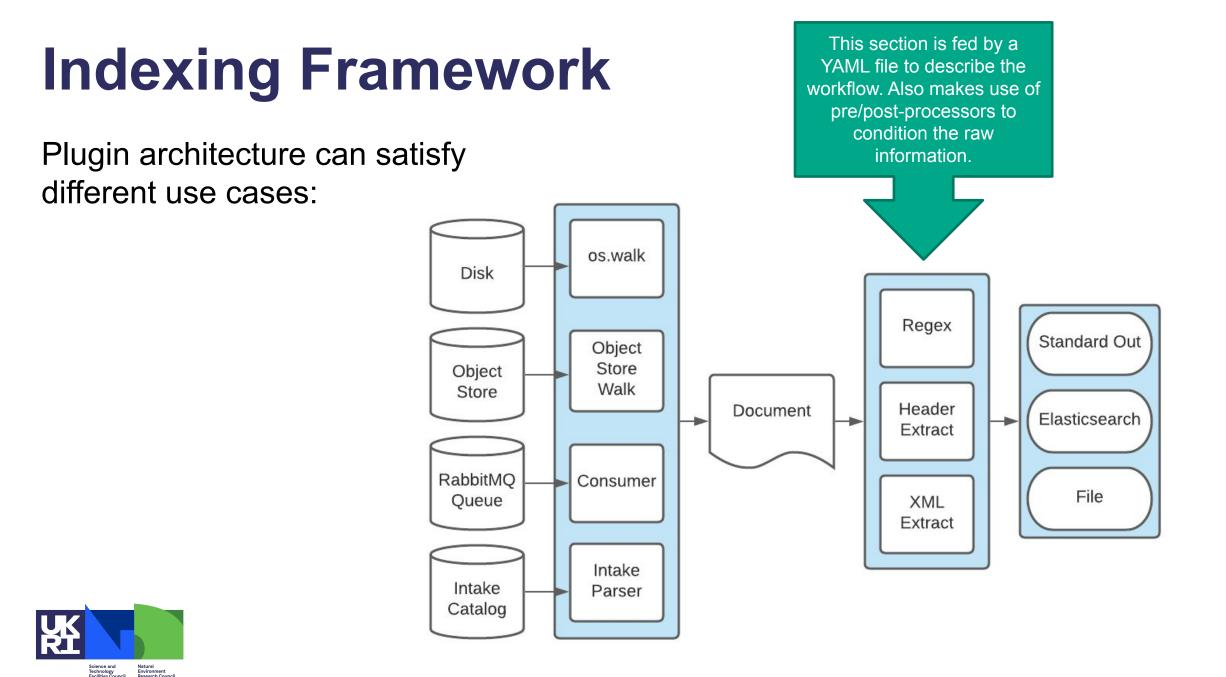


Indexing Framework – Asset Scanner





https://github.com/cedadev/asset-scanner



STAC Server

Based on community server STAC FastAPI
<u>https://github.com/stac-utils/stac-fastapi</u>

Elasticsearch backend
<u>https://github.com/cedadev/stac-fastapi-elasticsearch</u>



STAC Extensions

Allow you to write content and feature specifications to extend the basic STAC specification.

Some things we want:

- Free-text search
- Dynamic facet discovery



STAC Extensions

Two categories:

Content

- Processing (processing level and provenance)
- Datacube (variables & dimensions)



- Filter
- Context
- Sort
- Transaction



https://github.com/orgs/stac-extensions/repositories

https://github.com/radiantearth/stac-api-spec/blob/master/extensions.md

STAC Extensions

So far we haven't looked at content extensions. The flexible properties attribute can hold rich metadata.

On the feature side:

• Free-text search

https://github.com/cedadev/stac-freetext-search

• Context collections

https://github.com/cedadev/stac-context-collections



Free-text Search

Powered by Elasticsearch query string

Free-text Search any "property"

		6
aerchemmip	Search	

Free-text Search with wildcard

sentinel*	Search	
Sentiner	ocuron	

Free-text Search with logical operators

b155 OR b156	Search	

Free-text Search for specific fields

	Casada
properties.activity_id:aerchemmip	Search



Clients - Web

Why make our own?


- Existing tools are focussed on static catalogs
- API supporting UIs are very map-centric (not relevant for global model datasets)
- Want to be able to move quickly and try out new features (free-text search, faceted-search)

What's

Start, end,

 Loosely based on the STAC Browser

	Facets Date			CEDA Search		
				sentinel*	Search	
	Start Date:	dd/mm/yyyy			198 Item	
	End Date:	dd/mm/yyyy		Collection: Sentinel 5		
		Bbox		platform:sentinel5p product_version:v1.4 processing_level:L2 variable:CH4 start_datetime:2020-11-29T06:54:30 orbit:1	6214	
	No	orth		datetime:2020-12-02T19:56:40 institution:KNMI/SRON sensor:TROPOMI		
	West	East		Collection: Sentinel 5		
	So	uth		platform:sentinel5p [product_version:v1.4] processing_level:L2] variable:CH4 _		
	Produ	uct Version		start_datetime:2020-11-29T06:54:30 end_datetime:2020-11-29T08:35:59 orbit: datetime:2020-12-02T20:17:46 institution:KNMI/SRON sensor:TROPOMI	16215	
	Select		~	Collection: Sentinel 5		
	Proce	essing Level		platform:sentinel5p product_version:v1.4 processing_level:L2 variable:CH4 start_datetime:2020-11-29T08:35:59 end_datetime:2020-11-29T10:17:29 orbit:10	6216	
	Select			datetime:2020-12-02T20:09:06 institution:KNMI/SRON sensor:TROPOMI	0210	
	Р	latform		Collection: Sentinel 5		
	Select		\sim	platform:sentinel5p [product_version:v1.4] processing_level:L2] variable:CH4		
				start_datetime:2020-11-29T10:17:29 end_datetime:2020-11-29T11:58:59 orbit:16 datetime:2020-12-02T20:14:08 institution:KNMI/SRON sensor:TROPOMI	5217	
erent	?			Collection: Sentinel 5		
	nber.			platform:sentinel5p product_version:v1.4 processing_level:L2 variable:CH4		



https://stac.ceda.ac.uk/search

Clients - Python

Based upon stac.py,

Fully exposes all the capabilities provided by the STAC API server.

Retrieve collection and items as their own models with respective functions for their model.

The response models are no different in structure than the JSON counterpart!

Search Usages examples of how search using the python wrapper client. (See Conformance classes item-search for capabilities Basic Usage: Search the STAC endpoint by filtering through these optional keys: · collections: list of collection IDs · ids: list of item IDs bbox: list of integers for bounding box · datetime: string of open/closed ended dates or single date. · limit: number of items to list in one page. Default 10. In []: Client.search() # returns every item available Client.search(collections=['Fj3reHsBhuk7QqVbt7P-'], ids=['2ef41eee0710db0a04c7089b3da3ee6b'], bbox=[-180, -90, 180, 90], datetime='2018-02-12T00:00:00Z/2018-03-18T12:31:12Z'. limit=10 # returns an item collection object of any item that satisfies these arguments. # Note: this specific search query won't match anything, though mix and match # the parameters with different values and see what comes up. All are optional. Free Text Search Free text search is provided by the client, using a positional argument as the first or by the q parameter. Free text search supports case-insensitive and partial search. In []: # All these gueries end up with the same search result: result = Client.search(g="AerChemMIP") result = Client.search("AerChemMIP") result = Client.search("aerchemmip") result = Client.search("AerChem*") # the star, *, is a wildcard symbol. # It is also possible to add other arguments to the free text search: result = Client.search("aerchem*", datetime="2000-11-01T00:00Z/...") Facet Search Filter the search result based on facets of an item. The facet request body should use a dictionary with valid facets found with guervables, labeled under the filter argument In []: result = Client.search(filter={ "institution id": ["CNRM-CERF"] # The filter is the label for facet search where it consists of a dictionary # made up of the facet as the key and value what to filter for. # Just like others, it can be gueried with other arguments: result = Client.search(



Binder Example Notebook

Where next?

- Improving faceted search <u>https://github.com/radiantearth/stac-api-spec/issues/182</u>
- Improve indexing coverage of the CEDA Archive
- Build out python client, specifically with ESGF community in mind
- Work with others to improve our approach





Science and N Technology E Facilities Council R


Natural Environment Research Council

Thank you!

JASMIN: <u>support@jasmin.ac.uk</u> CEDA: <u>support@ceda.ac.uk</u> Twitter - @cedanews Website - www.ceda.ac.uk



This project has received funding from the European Union's Horizon 2020 research and innovation programme under grant agreement N°824084











National Centre for Atmospheric Science



RAL Space