

### Report from Australia to GHRSST-XV

Helen Beggs<sup>1</sup>, Ian Barton<sup>2</sup>, Christopher Griffin<sup>3</sup>, Leon Majewski<sup>3</sup> and Grant Smith<sup>3</sup> and Atiur Siddique<sup>3</sup>

<sup>1</sup>Centre for Australian Weather and Climate Research, Bureau of Meteorology, Melbourne, Australia

<sup>2</sup>Hobart, Australia

<sup>3</sup>Bureau of Meteorology, Melbourne, Australia

Presented at the 15<sup>th</sup> GHRSST Science Team Meeting, Cape Town, 2<sup>nd</sup> – 6<sup>th</sup> June, 2014



#### **GHRSST Activities in 2013/2014**

- IMOS: HRPT AVHRR SST processing system upgraded and reprocessing back to 1992 nearly complete
- BLUElink: New GHRSST products ingested into Bureau's operational L4 SST analyses and ocean models
- COSPPac: Reynolds and MUR L4 products used in COSPPac Project
- BoM: Collaborating with NOAA/NESDIS on VIIRS L3U product



## Australian HRPT AVHRR Products

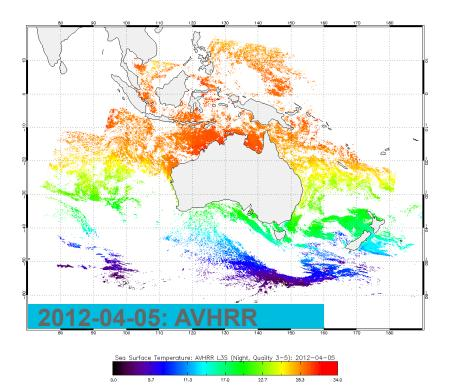


AIM: Reprocess HRPT AVHRR data back to 1992 from Australian and Antarctic ground stations to GDS2 L2P, L3U, L3C and L3S SSTskin and day+night L3S SSTfnd files

#### 2013/2014 Highlights:

- Transitioned from BoM 2011 regression algorithms to new MCSST/NLSST-like algorithms (no analysis/background SST)
- Reprocessing from 1992 using new algorithms commenced (expect to complete July 2014).
- Added foundation SST day+night L3S products (1, 3, 6, 14 day and 1 month periods)
- Southern Ocean domain added in addition to Australian domain products

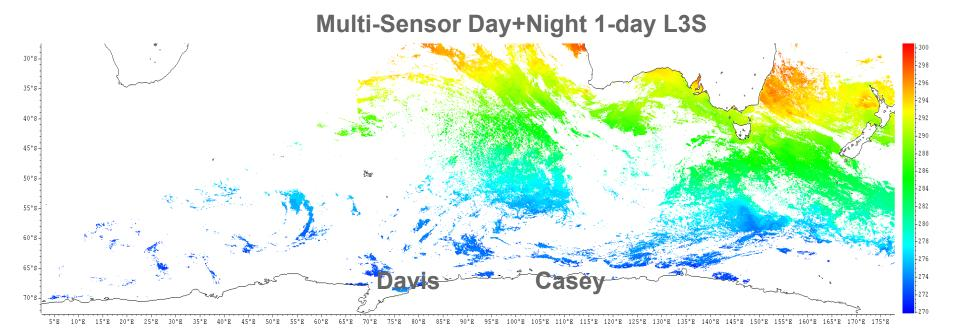
#### Multi-Sensor Night-only L3S





## Southern Ocean Domain AVHRR SST Products

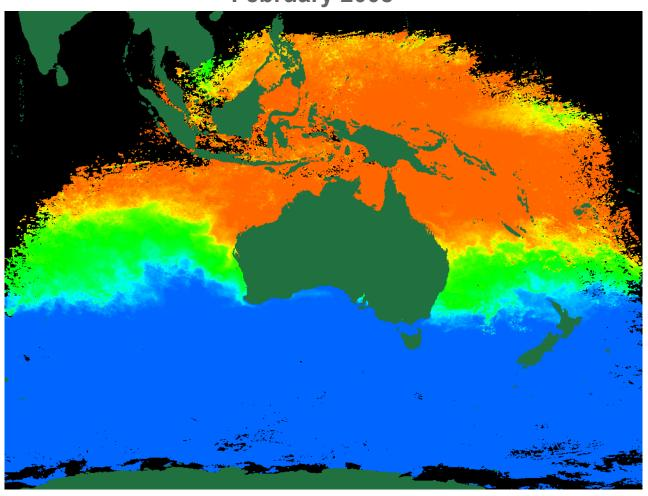
- Date range: 1992 2014 (nearly finished reprocessing)
- Domain: 2.5°E to 202.5°E, 77.5°S to 27.5°S
- Products available:
  - L3U Single orbit skin SST (at ~ 10 micron depth)
  - L3S-01day day+night foundation SST from multiple satellites (updated daily)
  - L3S-1month day+night foundation SST from multiple satellies (updated monthly)





### Coverage – 1 month day+night L3S Australian domain (with Antarctic Data)


February 2008



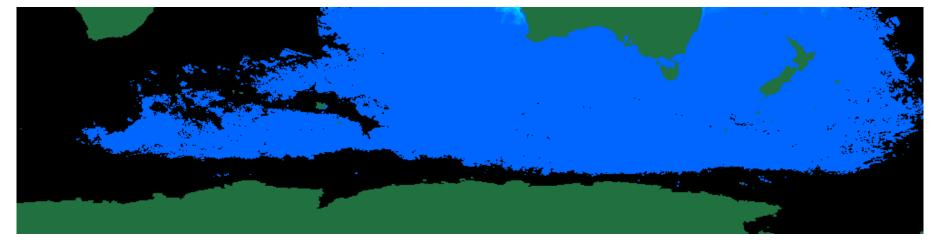


#### Coverage – 1 month day+night L3S Southern Ocean Domain

#### February 2008



#### August 2008







Access to Australian domain data: ftp://aodaac2-cbr.act.csiro.au/imos/GHRSST

Access to pre-release Antarctic domain data: Contact <a href="https://histor.com/histor.

Happy to get Beta users and feedback!

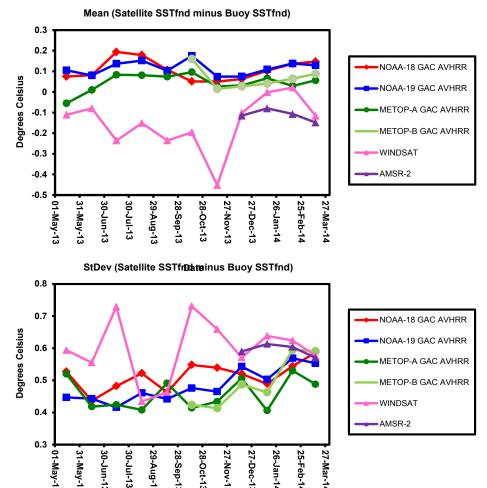
Further information:

http://imos.org.au/sstproducts.html



# Addition of new GHRSST data streams into operational systems

- NAVOCEANO's GAC AVHRR L2P data from METOP-B added to SST analyses (RAMSSA and GAMSSA) and ocean model (OceanMAPS)
- Currently testing ingestion of JAXA's near real-time AMSR-2 L2P files in addition to REMSS WindSat L2P\_gridded SST



Date

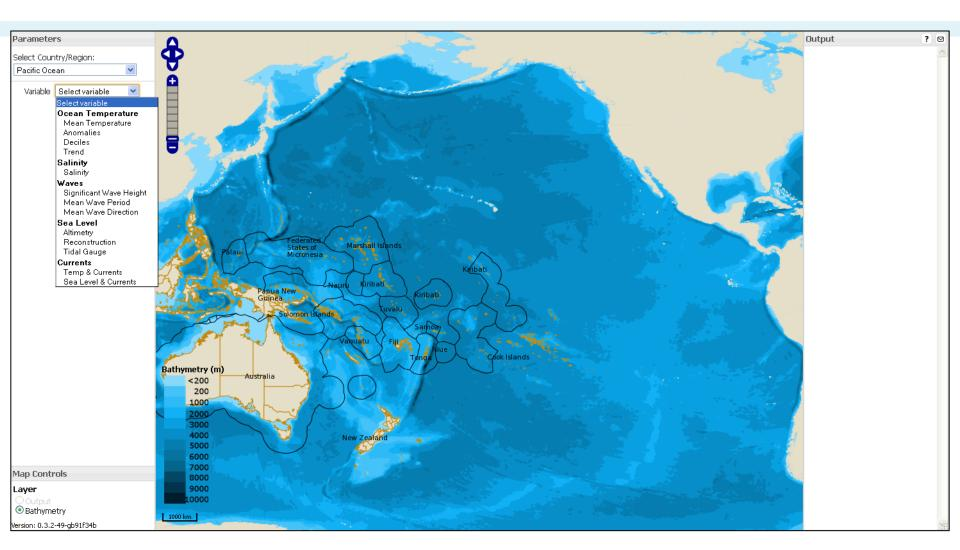


# Climate and Oceans Support Program in the Pacific (COSPPac) Project

- One aim is the continued development of seasonal prediction capacity in Pacific Island National Meteorological Services
- Includes development of ocean climate products and services for specific applications such as Coral Reef Management and Fisheries Management, provided via an Ocean Maps Portal at http://www.bom.gov.au/cosppac/comp/ocean-portal/ index.shtml
- Currently use archived and real-time NCDC Reynolds L4 SST but also investigating using JPL MUR L4 SST analyses for fisheries applications



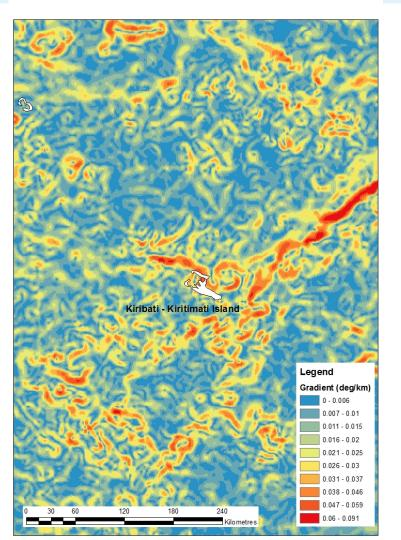
## COSPPac Ocean Maps Portal – Provides Ocean RT and Climate Data



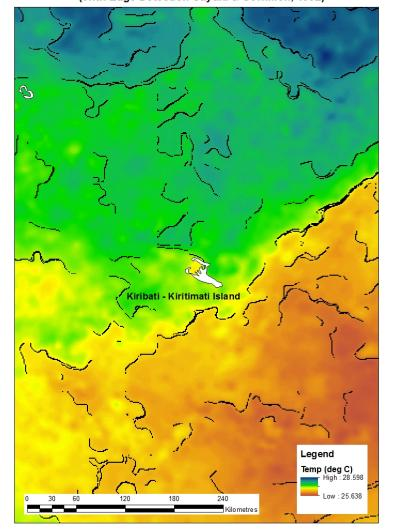


## Investigating best use of GHRSST L4 products for real-time fisheries applications

MUR SST Gradients -13th December 2013



MUR SST -13th December 2013 (With Edge Detection Cayula & Cornillon, 1992)





## Collaboration with NOAA/NESDIS on VIIRS L3U

- Motivation: Enable ACSPO VIIRS GHRSST products to be more easily accessed by agencies outside the U.S.
- BoM/IMOS L2P → L3U code modified to convert ACSPO VIIRS GDS2 L2P files to 0.01° or 0.02° gridded GDS2 L3U files to reduce data volumes
- Code provided to NOAA/ACSPO staff for testing
- Aim is for operational ACSPO VIIRS L3U product by end of 2014



#### Plans for 2014/2015

- Install ISAR SST radiometer on RV Investigator and develop new IMOS SSTskin data stream
- Ingest AMSR-2 and VIIRS GHRSST products into BoM operational SST analyses and ocean models
- Produce IMOS direct broadcast GHRSST products from METOP-B and VIIRS