

SST developments needed in support of Climate Services Nick Rayner, Climate Monitoring and Attribution, Met Office Hadley Centre GHRSSTXVI science team meeting 22nd July 2015



SST developments needed in support of climate services Overview

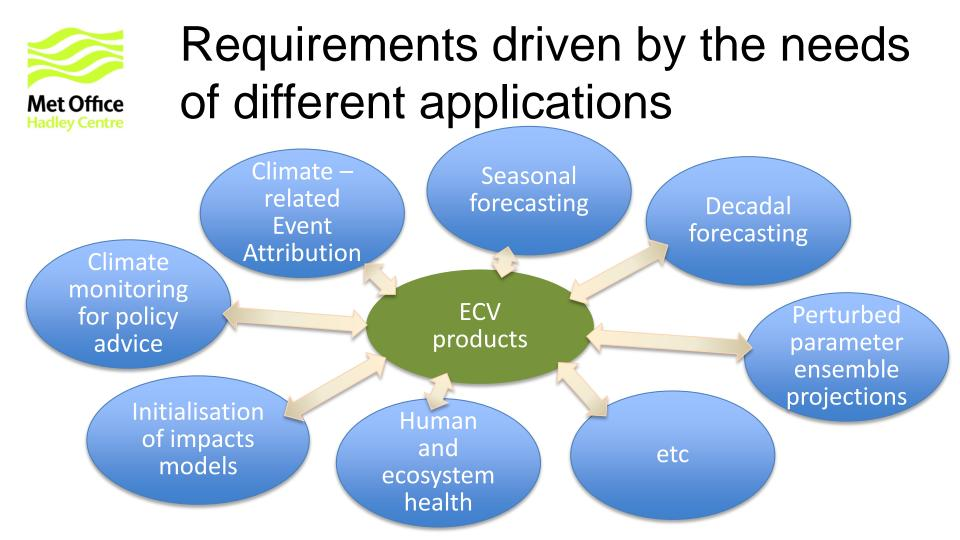
• How are SST products used in some examples of Climate Services and what does this mean for how they need to be produced?



Generic statements of needs

For the development of SST products to underpin Climate Services

- More data
 - more and ongoing measurements in sparsely observed regions
 - unlock the potential of past measurements (rescue of historical observations)
- More research into creating consistent records
 - understanding how data from different measurement platforms can be knitted together to create an homogeneous record for multiple decades/past 160 years
- More research into quantifying uncertainty components and their covariance structures
- Better statistical modelling techniques
 - develop new methods which use this richer uncertainty information





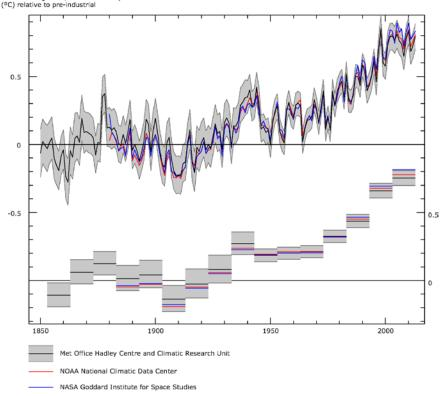
Climate monitoring for policy advice

l average temperature

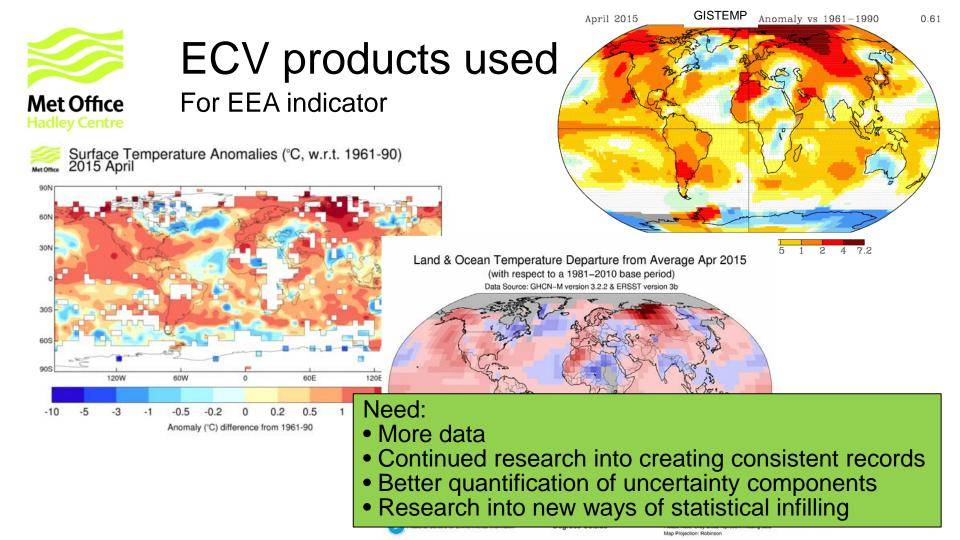
Surface temperature

Part of EEA global and European temperature change indicator aimed at providing advice relevant to the questions:

- Will the global average temperature increase stay within the UNFCCC policy target of 2.0 degC above pre-industrial levels?
- Will the rate of global average temperature increase stay below the indicative proposed target of 0.2 degC increase per decade?



http://www.eea.europa.eu/data-and-maps/indicators/global-and-european-temperature/global-and-europeantemperature-assessment-8

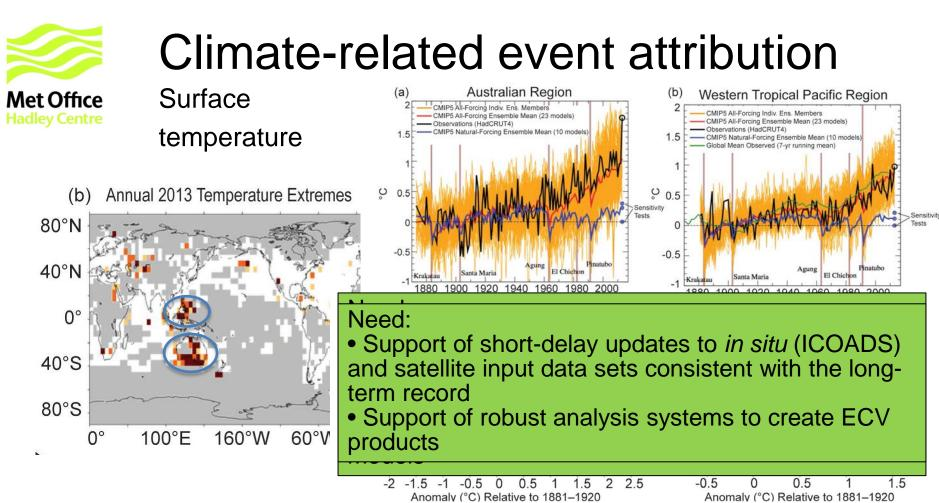




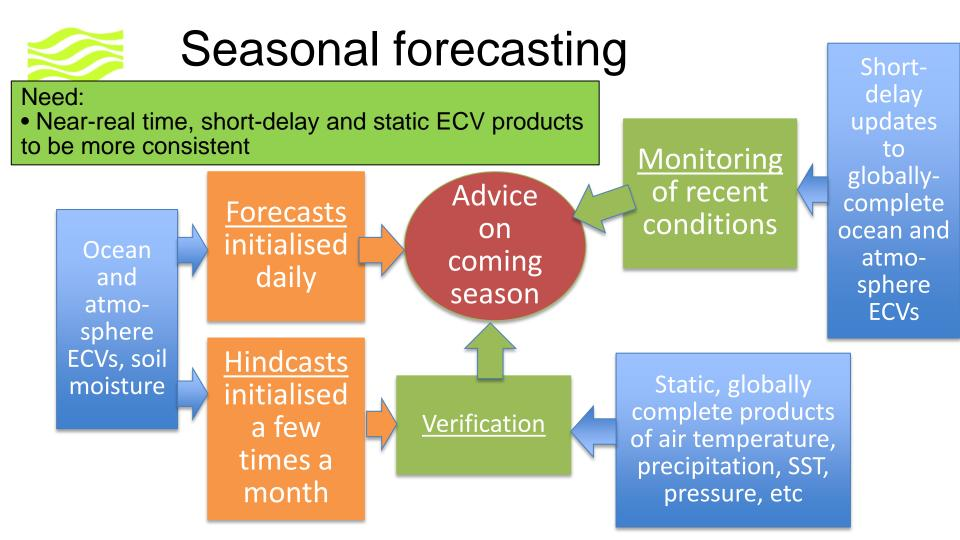
EUSTACE will give publicly available daily estimates of surface air temperature since 1850 across the globe for the first time by combining surface and satellite data using novel statistical techniques

Need:

- more data
- support for short-delay updates (including to underpinning in situ and satellite data)
- continued development of consistent long-term ECV products from in situ and satellite



Knutson et al., 2014, in Special Supplement to the Bulletin of the American Meteorological Society, 95, 9, 2014

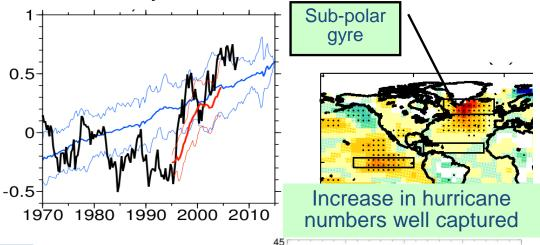


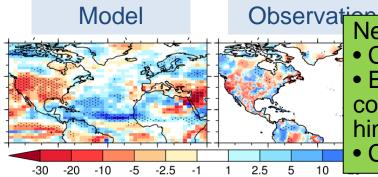


Decadal forecasting

Ocean temperature and salinity for initialisation

Initialisation with observed ocean 0.5temperature and salinity leads to better Atlantic ocean forecasts, e.g. 1990s sub-polar gyre 0warming, and hence realistic representation of rainfall and hurricane numbers -0.5-





Need:

- Continued support of the Argo array
- ECV products need continued research into creating consistent historical records to support multi-decadal hindcasts
- Continued support of the RAPID array

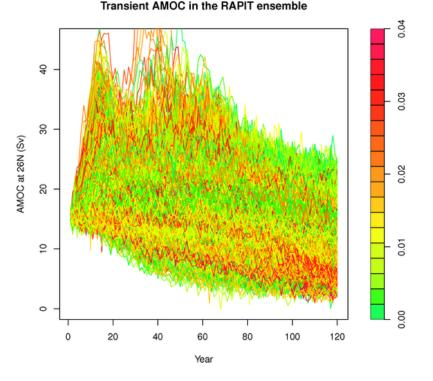


Ensemble climate projection

Range of ECV products needed to select plausible models

- Different variants of the climate model can be as good, if not better than, the standard tuned version
- Their response can be different to that of the standard version
- Explore parameter space with a view to finding pockets of good quality and see what that implies for uncertainty
 Need to use observations to find these regions of plausible model variants

Example is Atlantic Meridional Overturning Circulation from the NERC RAPID project, but principle is used in UKCP09





Ensemble climate projection

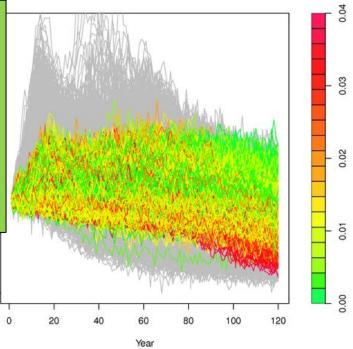
Range of ECV products needed to select plausible models

0

Need: products used for assessing surface temperature, pressure, precipitation, etc ECV products need to be developed with consistent coverage through time (in-filled) and good uncertainty estimates CF-standards need to be extended to allow description/communication of covariance structure of these uncertainties

• Need to use observations to find these regions of plausible model variants

Example is Atlantic Meridional Overturning Circulation from the NERC RAPID project, but principle is used in UKCP09



Transient NBOY AMOC in the RAPIT ensemble

SST User Workshop: provision of ensembles

- Ensemble size 10-1000
 - A single central member, preferred by the data producer
 - A randomly-ordered set of ensemble members so that users can pick at random
- Start ensemble generation from Level 1 (radiances) in order to include the structural uncertainties
- Clearly stated underlying assumptions
- Ensemble produced on 0.05 degrees and coarser
- An operationally available ensemble or
- An operationally available best estimate with the ensemble later
- Updates must truly belong to the same ensemble member
- Clear, non-confusing terminology e.g. are members "equally likely"?



SST User Workshop: provision of covariance information

- Ensembles not always the best way to present uncertainty information
- Explicitly forming covariance matrix can be prohibitive
- Parameterize covariance instead
- Provide guidance and clear examples
- What shape are the error distributions?
 - "are they close enough to Gaussian?"
 - "is the distribution symmetric?"
 - For analysing extremes, the shape of the tails can be important.
- Parameterize the distribution shapes too
- Provide examples of the shapes of the distributions





Key messages

Making SST products that are useful for Climate Services

• More data (e.g. microwave retrievals) in data-sparse regions and rescue of old data to extend our ability to provide higher resolution information for longer

• for many services at least 50-year records are needed, some need as long as possible (165 years+)

• Need continued efforts/research into creating consistent records. In particular, near-real-time needs to be consistent with short-delay mode and reprocessed, long-term data

• all are needed for some climate services

• Good uncertainty estimates are needed, together with information on their covariance between observations

• this information needs to be propagated into L4 analyses

• covariance information could be captured in ensembles and/or descriptive distributions (for different users)