



# Assessment of SLSTR L2P SST data as inputs in the CMEMS MED L3S/L4 multi-sensor operational system

Andrea Pisano, andrea.pisano@artov.isac.cnr.it

B. Buongiorno Nardelli, C. Tronconi, R. Santoleri

GHRSST XIX – EUMETSAT, Darmstadt – 04/08 June 2018

# Introduction

- Integration of SLSTR-3A/-3B is one of the priorities of the evolution plans of the CMEMS SST operational systems
- The objective is to include the Sentinel-3A SLSTR data in the CMEMS CNR MED SST operational system that runs operationally to produce and deliver daily (nighttime) merged multi-sensor (L3S) and gap-free (L4) SST maps for the Mediterranean Sea
- □ L3S data are assimilated into the CMEMS MED MFCs
- □ L4 is assimilated to the national regional model component of MONGOOS and one of the most downloaded products of CMEMS



# **CMEMS Mediterranean SST Products**

Product name	Parameters
	Mediterranean Sea - High Resolution and Ultra
SST_MED_SST_L3S_NRT_OBSERVATIONS_010_012	High Resolution L3S Sea Surface Temperature
	Mediterranean Sea High Resolution and Ultra High
SST_MED_SST_L4_NRT_OBSERVATIONS_010_004	Resolution Sea Surface Temperature Analysis
	Mediterranean Sea - High Resolution L4 Sea
SST_MED_SST_L4_REP_OBSERVATIONS_010_021	Surface Temperature Reprocessed (1981-2015)

**NRT: products** within few hours, NRT **replaced by consolidated product** after few days **REP: consistent re-processed time series** 

L3S: daily (merged-multisensor) products; L4 analysis (no data gaps)

L3S and L4 includes two datasets:


- High Resolution (HR): 1/16° (0.0625°) spatial resolution ;
- Ultra High Resolution (UHR): 0.01° spatial resolution



# **CMEMS Mediterranean SST Products**

### SST\_MED\_SST\_L3S\_NRT\_OBSERVATIONS\_010\_012

## MEDITERRANEAN SEA - HIGH RESOLUTION AND ULTRA HIGH RESOLUTION L3S SEA SURFACE TEMPERATURE



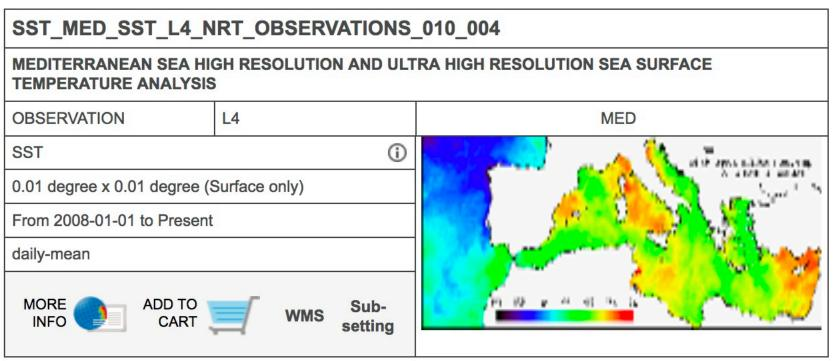
The L3S data are produced selecting only the highest quality input data from input L2P/L3P images within a strict temporal window (local nightime), to avoid diurnal cycle and cloud contamination.

L3S processing is run daily, but L3S files are produced only if valid SST

measurements are present on the area considered.



# **CMEMS Mediterranean SST Products**



The CNR MED Sea Surface Temperature provides daily gap-free maps (L4) at high (HR 0.0625°) and ultra-high (UHR 0.01°) spatial resolution over the Mediterranean Sea. The data are obtained from infra-red measurements collected by satellite radiometers and statistical interpolation.

A two-step algorithm allows to interpolate SST data at high (HR 0.0625°) and ultrahigh (UHR 0.01°) spatial resolution, applying statistical techniques.



# CNR Processing Chain

CMEMS\_system\_controller M1 collect input L2P GHRSST CNR-ISAC-GOS SST GDAC L2P data RDAC L2P data M2 extract L3P from L2P HR processing chain is M2 extract L3P from L2P\_UHR designed as a two-step M3 collate L3P → L3S HR process: M3 collate L3P → L3S UHR high resolution (HR) 1) processing and M4 Interpolate L3S →L4 HR interpolation M5 manage L4 Output HR ultra-high resolution 2) CMEMS M4 Interpolate L3S →L4 UHR MIS/Gateway M5 manage L4 Output UHR (UHR) is run in SST-TAC-PC M6 CAL/VAL Procedure HR sequence CMEMS insitu TAC GLO data MED data M6 CAL/VAL Procedure UHR M7 Compute L4 anomalies (HR e UHR)

Figure III.1 Schematic diagram of the operational processing chain at GOS - ISAC - CNR.

Buongiorno Nardelli B., C.Tronconi, A. Pisano, R.Santoleri, 2013: High and Ultra-High resolution processing of satellite Sea Surface Temperature data over Southern European Seas in the framework of MyOcean project, Rem. Sens. Env., 129, 1-16, doi:10.1016/j.rse.2012.10.012.

# **CNR Processing Chain: Quality control of L2P**

# Quality control and CLOUD detection algorithms

Cloud detection is an essential step to provide "high quality" SST fields for data assimilation

Cloud detection requires a compromise between maximization of coverage and minimization of cloud contaminated pixels

Cloud detection at CNR is performed at various steps:

# $\rightarrow$ On original images, before the composite is performed:

Applying selection criteria on L2P confidence flag, rejection flag, proximity confidence (etc.)

→ Before selecting SST data in the optimal interpolation algorithm: comparison to the nearest analysis available (if interpolation error is lower than a fixed value)

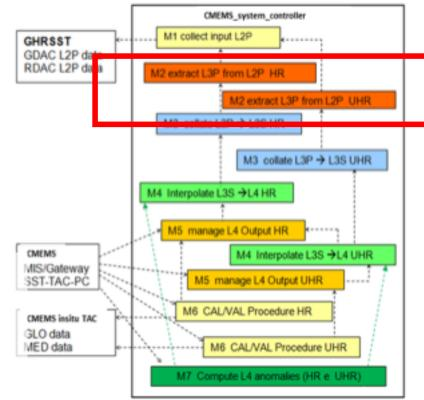


Figure III.1 Schematic diagram of the operational processing chain at GOS - ISAC - CNR.

# CNR Processing Chain: Merging L2P -> L3C



### "SUPERCOLLATED" files (L3S):

- External product
- Interpolation uses L3S in input (1 SST map per day)

Merging procedure selects valid pixels using a **predefined sensor hierarchy** 

Before adding data to the merged map, the bias between each new image and the pixels that have already been merged is estimated and removed

(only if sufficient co-located pixels are found)

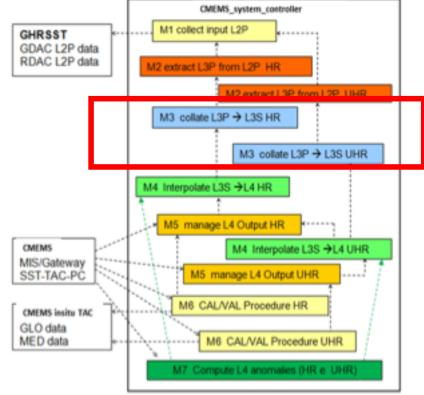


Figure III.1 Schematic diagram of the operational processing chain at GOS - ISAC - CNR.



# **CNR** Processing Chain: interpolation

Estimates the anomaly field with respect to a first guess, assuming statistical characteristics of the variability are known (*background error* covariance and observation error covariance).

### 1) MED HR L4 near-real-time processing algorithm based on:

- Spatially variable covariance function model
- Pentad climatological background  $\succ$ field



Figure III.1 Schematic diagram of the operational processing chain at GOS - ISAC - CNR.

opernicus

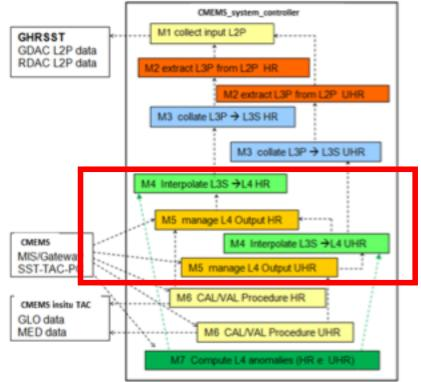
📕 EUMETSAT

2) MED UHR L4 near-real-time processing algorithm based on:

- the first guess is the HR SST field  $\rightarrow$  scale separation  $\triangleright$
- Covariance function and decorrelation time/space scales are defined a  $\triangleright$ priori

Consiglio

Nazionale delle





# CMEMS product update procedure



- CMEMS, being an operational system, requires that any update of algorithm/input data must be scientific evaluated before to transferred in the operational system.
- □ The qualification steps before the update of an existing products require:
  - □ Validation against in situ data via matchup data analysis
  - Comparison with operational version of the products
  - results of the evaluation should demonstrate not regression in accuracy of the product.

**Product assessed: SLSTR-3A L2P SST NRT** with processing baseline 2.18

Validation period: July 2017 – March 2018 (9 months)



# **CMEMS MED SST Processing System: Overview**

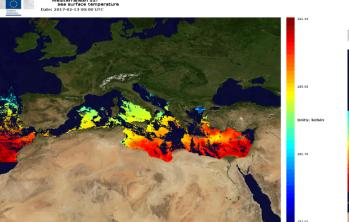
- CNR provides daily (nighttime) supercollated (merged multi-sensor) L3S and gap-free L4 maps
  - □ The data are obtained from L2P infrared measurements collected by satellite radiometers from 18.00 UTC to 06.00 UTC

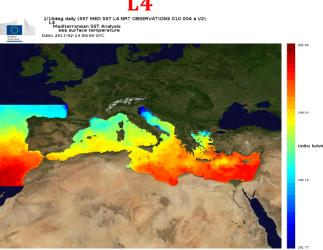
The MED product is representative of the foundation SST

# HierarchyL2P Code1VIIRS2METOP B3MODIS AQUA4MODIS TERRA5SEVIRI

L<sub>2</sub>P

### L3S





VIIRS is the reference sensor with which the other sensors are bias adjusted

GHRSST XIX - EUMETSAT, Darmstadt - 04/08 June 2018



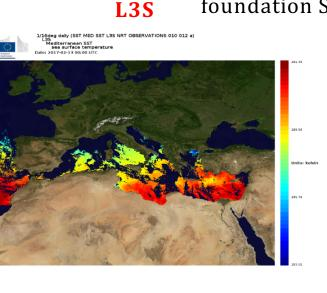
# **CMEMS MED SST Processing System: Overview**



- For the Mediterranean Sea, CNR provides daily (nighttime) supercollated (merged multi-sensor) L3S and gap-free L4 maps at 1/16°deg. horizontal resolution
  - □ The data are obtained from L2P infrared measurements collected by satellite radiometers from 18.00 UTC to 06.00 UTC

Hierarchy	L2P Code
1	VIIRS
2	METOP B
3	MODIS AQUA
4	MODIS TERRA
5	SEVIRI

L<sub>2</sub>P



The MED product is representative of the foundation SST

# <section-header><text><text><text>

CMEMS System Evolution: ingest, validate and possibly use SLSTR L2P as reference in the MED operational chain

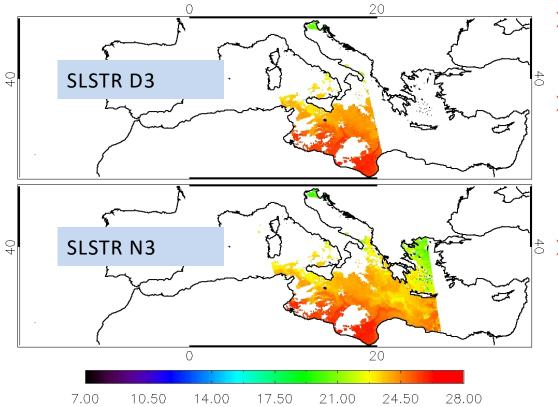
GHRSST XIX - EUMETSAT, Darmstadt - 04/08 June 2018



# SLSTR L2P SST: Dual and Nadir View Separation

- The offset at the edges of the oblique-view in the combined-view product is still present
- The sea\_surface\_temperature variable is split into two distinct variables, by using the sst\_algorithm\_type variable:
  - 1. SLSTR D3: Dual View (just extrapolated and left unchanged)
  - 2. SLSTR N3: Nadir view, obtained by subtracting to sea\_surface\_temperature the

dual\_nadir\_sst\_difference variable

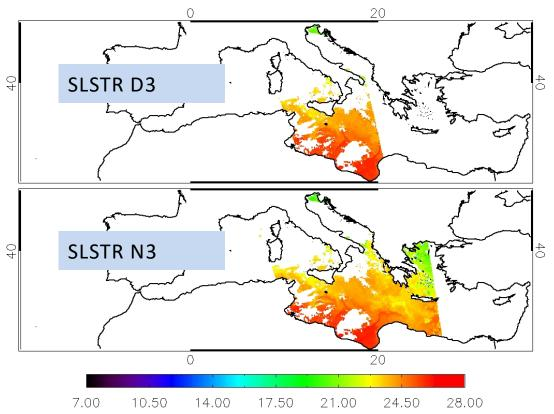


- The offset has been removed in the nadir view
- Then, for each L2P file, we deal with two different SST maps each of which will be treated separately
- The basic idea is to choose D3 (the most accurate) as the reference SST while N3 will be adjusted by using the sensor hierarchy

# SLSTR L2P SST: Dual and Nadir View Separation

- stin
- The offset at the edges of the oblique-view in the combined-view product is still present
- □ The *sea\_surface\_temperature* variable is split into two distinct variables, by using the *sst\_algorithm\_type* variable:
  - 1. SLSTR D3: Dual View (just extrapolated and left unchanged)
  - 2. SLSTR N3: Nadir view, obtained by subtracting to sea\_surface\_temperature the

dual\_nadir\_sst\_difference variable



This is the L2P hierarchy configuration we tested:

Hierarchy	L2P
1	SLSTR D3
2	VIIRS
3	METOP B
4	MODIS AQUA
5	MODIS TERRA
6	SLSTR N3
7	SEVIRI

# SLSTR L2P SST: Skin to foundation adjustment



- A huge bias of about -0.35 °C between SLSTR D3 vs. surface drifter data was found
- □ This is likely due to the fact that:
  - SLSTR SST retrieval provides SKIN SST
  - CNR MED retrieval provides FOUNDATION SST
- □ On average, the difference between skin and bulk temperature is about -0.2 °C at night (Gentemann & Minnett, 2008)
  - **Skin + 0.2 °C** SLSTR L2P SST data are now corrected to foundation SST

### Gentemann, C. L., & Minnett, P. J. (2008)

Radiometric measurements of ocean surface thermal variability. Journal of Geophysical Research, 113, C08017. http://dx.doi.org/10.1029/2007JC004540.



Ingestion of SLSTR: Matchup analysis

First step: SLSTR/VIIRS/METOP B intercomparison as mono sensor L3C products angainst a common in situ dataset

Final step: SLSTR impact on the L3S and L4 products

Validation period

July 2017 – March 2018

Matchup Dataset

co-located satellite - drifter obs. (in space and time) with the following criterion:

1. Space Criterion drifter obs. always falling within the L3S/L4 grid cell

- 2. *Time Criterion* drifter obs. restricted from 9 p.m. to 6 a.m. solar local time
- 3. *Quality Control* (applied only to the selected drifter obs.):
  - 3.1 |drifter daily climatology| < 5 °C
  - 3.2 |drifter prev. L4 day| < 1.5 °C

Mono Sensor vs. In Situ: SLSTR/VIIRS/METOP B Intercomparison



L3C vs. In Situ comparison [July 2017 – March 2018]

### L3C SLSTR D3/VIIRS/METOP B vs. in situ on common matchups

MED L3C	MBE (°C)	STDDEV (°C)	RMSE (°C)	N MUP
SLSTR D3	-0.13 ± 0.04	$0.37 \pm 0.04$	0.39 ± 0.04	297
VIIRS	-0.26 ± 0.04	$0.39 \pm 0.04$	0.47 ± 0.04	297
METOP B	-0.12 ± 0.05	$0.42 \pm 0.04$	0.44 ± 0.04	297

### L3C SLSTR D3/VIIRS vs. in situ on common matchups

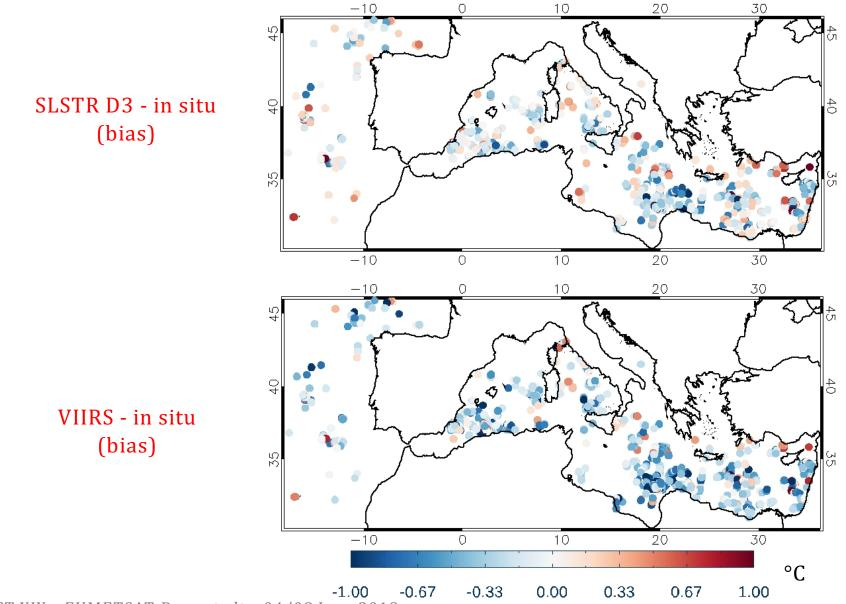
MED L3C	MBE (°C)	STDDEV (°C)	RMSE (°C)	N MUP
SLSTR D3	-0.09 ± 0.03	0.38 ± 0.02	0.39 ± 0.03	834
VIIRS	-0.28 ± 0.03	0.43 ± 0.03	$0.51 \pm 0.03$	834

### L3C SLSTR D3/METOP B vs. in situ on common in situ matchups

MED L3C	MBE (°C)	STDDEV (°C)	RMSE (°C)	N MUP
SLSTR D3	-0.10 ± 0.03	0.37 ± 0.03	0.38 ± 0.03	440
METOP B	-0.09 ± 0.04	0.42 ± 0.04	0.43 ± 0.04	440

### Mono Sensor vs. In Situ: SLSTR and VIIRS on common matchups





GHRSST XIX – EUMETSAT, Darmstadt – 04/08 June 2018

# Ingestion of SLSTR: Assessment Results



### Validation period

05<sup>th</sup> July 2017 – 31<sup>th</sup> March 2018

### Matchup Dataset

co-located satellite - drifter obs. (in space and time) with the following criterion:

- 1. Space Criterion drifter obs. always falling within the L3S/L4 grid cell
- 2. *Time Criterion* drifter obs. restricted from 9 p.m. to 6 a.m. solar local time
- 3. *Quality Control* (applied only to the selected drifter obs.):
  - 3.1 |drifter daily climatology| < 5 °C
  - 3.2 |drifter prev. L4 day| < 1.5 °C

MED L4	MBE (°C)	STDDEV (°C)	RMSE (°C)	N MUP
Upgrade to SLSTR	$-0.09 \pm 0.01$	$0.41 \pm 0.01$	$0.42 \pm 0.01$	10617
Ref. L4	-0.18 ± 0.01	$0.41 \pm 0.01$	$0.45 \pm 0.01$	10613

MED L3S	MBE (°C)	STDDEV (°C)	RMSE (°C)	N MUP
Upgrade to SLSTR	-0.15 ± 0.01	$0.43 \pm 0.01$	$0.46 \pm 0.01$	7694
Ref. L3S	-0.24 ± 0.01	$0.43 \pm 0.01$	$0.49 \pm 0.01$	7579



# Ingestion of SLSTR: Comments

- A Bias reduction is evident with respect to the reference operational product
- No significant (at 95% conf. interval) difference in the Standard Deviation
- Significant (at 95% conf. Interval) difference in the RMSE for both L3S/L4 products

MED L4	MBE (°C)	STDDEV (°C)	RMSE (°C)	N MUP
Upgrade to SLSTR	-0.09 ± 0.01	$0.41 \pm 0.01$	$0.42 \pm 0.01$	10617
Ref. L4	-0.18 ± 0.01	$0.41 \pm 0.01$	0.45 ± 0.01	10613
MED L3S	MBE (°C)	STDDEV (°C)	RMSE (°C)	N MUP
MED L3S Upgrade to SLSTR	MBE (°C) -0.15 ± 0.01	<b>STDDEV (°C)</b> 0.43 ± 0.01	<b>RMSE (°C)</b> 0.46 ± 0.01	N MUP 7694

Consiglio

Nazionale delle

**EUMETSAT** 

opernicus

### Conclusions



- Careful validation of SLSTR data has been carried out before its integration, in order to assess the impact and accuracy in the MED and BS products.
- □ The new L2P SST product from SLSTR sensor on board Sentinel-3A has been sucessfully integrated in the MED and BS processing chains.
- □ SLSTR-3A is operational used as reference sensor in CNR processing chain
- Since 23 March 2018, Sentinel-3A SLSTR data used to build daily (nighttime) merged multi-sensor (L3S) and gap-free (L4) SST maps for the Mediterranean Sea by using the CMEMS CNR MED SST operational system and the results validated by using drifter observations in NRT
- □ As soon as the reprocessed Sentinel-3A SLST will be available we plan to reprocessed the entire time series of L3S a L4 NRT in order to provide a consistent time series of SST produts to CMEMS the users
- **•** Evaluation of **SLSTR** will continue in the future



European Commission 1km daily (SST MED SST L4 NRT OBSERVATIONS 010 004 c V2) L4

Mediterranean SST Analysis sea surface temperature

Date: 2018-06-05 00:00 UTC

