1

On the true antiquity of Eoarchean chemofossils – assessing the claim for Earth's oldest biogenic graphite in the Saglek Block of Labrador

Martin J. Whitehouse^a, Daniel J. Dunkley^b, Monika A. Kusiak^{c,d}, Simon A. Wilde^e

- ^a Department of Geosciences, Swedish Museum of Natural History, Box 50007, SE-104 05 Stockholm, Sweden
- ^b Faculty of Earth Sciences, University of Silesia, ul. Będzińska 60, PL-41205 Sosnowiec, Poland
- ^c Institute of Geological Sciences, Polish Academy of Sciences, Twarda 51/55 St., PL-00818 Warsaw, Poland
- ^d GeoForschungsZentrum Potsdam, 3.6 Chemistry and Physics of Earth Materials, D-14473 Potsdam, Germany
- ^e School of Earth & Planetary Sciences, Curtin University, PO Box U1987, 6845 Perth, WA, Australia

Abstract

A recent claim to have found traces of Earth's earliest life (> 3.95 Ga) utilising isotopically light carbon in graphite-bearing metapelites from the Saglek Block of northern Labrador, Canada, is re-evaluated applying rigorous geological and geochronological criteria. The establishment of these criteria in previous evaluations of early life claims from southern West Greenland and northern Canada is reviewed in order to provide a backdrop to discussion of the Saglek claim. In particular, we emphasise the importance of the scale of lithological continuity in determining the veracity of such claims, which are considerably easier to demonstrate from large, relatively less tectonised supracrustal remnants like the Isua Greenstone Belt than they are from smaller, isolated enclaves of the kind found on Akilia or the highly tectonised and imbricated unit that is found in the Saglek Block. Unambiguous field relationships between ca. 3.9 Ga tonalitic gneiss and the graphite-bearing metasediments have not been demonstrated in the literature that the Saglek claim relies upon, and earlier U-Pb-Hf isotopic studies on zircon from metasediments at one of the localities used in the claim indicate a Mesoarchean to Neoarchean time of deposition. We conclude that, irrespective of the validity of the carbon isotopic evidence, field relationships and geochronological evidence fail to demonstrate an age of>3.95 Ga for the potential traces of life.

1. Introduction

Four decades have passed since Schidlowski et al. (1979) first proposed that a light carbon isotope signature in metasedimentary rocks, as found in the 3.7 Ga Isua Greenstone Belt (IGB) of southwest Greenland, might be used to indicate the presence of life in this early part of the Earth's history. Isotopic evidence was relied upon because the host rocks have been metamorphosed and deformed to a degree that precludes preservation of unambiguous biomorphic features, such as those seen in the remarkable ca. 3.4 Ga algal mats at Strelley Pool, Western Australia (Allwood et al., 2007). Since Schidlowski et al.'s seminal work, a number of claims have been made for low δ 13C indicating life in the Eoarchean (Mozjsis et al., 1996; Rosing, 1999; Tashiro et al., 2017). Such cases, often hailed at the time of publication as evidence for 'the Earth's oldest life', attract great publicity and debate. However, a light carbon-isotope 'chemofossil' signature is just one part of the body of evidence required to establish a credible claim for Eoarchean life; it needs to be accompanied by unambiguous geological observations and geochronological constraints. This contribution restates the essential criteria that must accompany any 'chemofossil'-based claim. The application of these criteria to well-

documented cases from the Isua Greenstone Belt (Rosing, 1999) and Akilia (Mojzsis et al., 1996) in southwest Greenland is presented, and the most recent claim (Tashiro et al., 2017), from the Eoarchean gneisses of the Saglek Block of northern Labrador, is reassessed.

2. Criteria for confident recognition of early biogenicity

A number of key criteria, required for the credibility of claims for early life, were proposed in the review by Whitehouse and Fedo (2007). These criteria include, along with the carbon isotopic evidence that most Eoarchean claims rely upon, the suitability of host rocks as possible environments in which life might have developed, and temporal constraints provided either directly by the isotopic dating of the host rock or through field relationships with well-dated lithologies. Table 1 updates and expands the summary presented in Whitehouse and Fedo (2007), including notable Paleoarchean localities from which early life has been claimed, as well as the subsequently described Eoarchean localities of the Nuvvuagittuq Greenstone Belt (NGB) and the Saglek Block of northeast Canada. Needless to say, the carbon isotopic evidence only becomes relevant when the suitability and antiquity of the host rocks is reliably established, with due consideration to geological context.

A clear distinction can be made between relatively robust evidence for early life in the Paleoarchean and less substantial claims for the Eoarchean. In large part, this distinction reflects lower degrees of metamorphism and deformation that have affected the Paleoarchean examples (from Barberton and the Pilbara), in which sedimentary environments are unambiguous and hosts of the claimed biogenicity can be reliably dated using intercalated felsic volcanic horizons. In these cases, applying the geological constraints is, in principle, no more difficult than it would be in a much younger sequence of rocks, and these studies have largely focused on the veracity of the biomorphic evidence, principally the preservation of trace fossils. Since the Paleoarchean examples of biogenicity are well-established and relatively uncontroversial, these will not be discussed further.

3. The importance of scale: lessons from Isua, Akilia and Nuvvuagittuq

In any discussion of early biogenicity on Earth, the IGB (Appel et al., 1998; Fedo et al., 2001) is of a critical importance, because its arcuate exposure preserves the most laterally extensive (ca. 35 km long, 1–5 km wide) package of metasupracrustal lithologies known from the Eoarchean. Despite the fact that, in common with other Eoarchean examples listed in Table 1, the IGB has undergone locally intense ductile deformation and metamorphism to at least amphibolite facies conditions (with extensive metasomatic alteration in places that has, for example, transformed ultramafic rocks into metacarbonates: see Rose et al., 1996), it remains a relatively intact tectono-stratigraphic package across its entire exposure and is thus amenable to both the recognition of sedimentary protoliths as plausible early-life repositories (e.g. banded iron formations (BIF) and fine-grained siliciclastics) and to unambiguous dating. As such, the IGB is the benchmark against which other Eoarchean claims for biogenicity may be evaluated.

The IGB comprises at least two groups of similar supracrustal rocks of demonstrably different age: a suite older than 3790 Ma, based on the dating of cross-cutting granitoids; and a younger suite containing a ca. 3710 Ma layer of felsic volcanics (Nutman et al., 1997a). The latter includes a metamorphosed 'turbidite' with well-preserved sedimentary structures, within which isotopically light carbon (graphite) has been described by Rosing (1999). The turbidite unit is interbedded with mafic volcanics (the so-called Garbenschiefer unit) and these have been combined on a Sm-Nd regression line to yield a direct date of 3.78 •} 0.08 Ma (Rosing, 1999). While the biogenicity of the turbiditehosted graphite has not been challenged, Pb-isotopic evidence from the host rocks for unusual, redox-controlled Th/U fractionation behaviour, which could be consistent with oxidative photosynthesis by cyanobacteria (Rosing and Frei, 2004) remains equivocal (see Fedo et al., 2006, p. 864 and Fig. 12). In addition to the isotopically light C isotope evidence from the meta-turbidite, additional 'chemofossil' evidence in the IGB may be represented by the huge volume of>3.7 Ga banded iron formation (ca. 2 billion tonnes), since microbial oxidation of Fe²⁺ to Fe³⁺ is a plausible

mechanism for formation of this enigmatic lithology (Konhauser et al., 2002; Towe, 1991; also see discussion in Whitehouse and Fedo, 2007).

As noted in Table 1, the IGB has been claimed on several occasions to host trace fossils. In the earliest study, spherical objects were interpreted as single or colonial cells and even assigned a taxonomic name, Isuasphaera isua sp. (Pflug and Jaeschke-Boyer, 1979). These objects were, however, shown to be fluid inclusions generated during recrystallization of chert (Bridgwater et al., 1981) or microcavities caused by carbonate dissolution (Roedder, 1981), with their organic content ascribed to post-glacial endogenic contamination (Appel et al., 2003; cf. Pflug, 2001). A recent report of preserved stromatolite-like features in a low-strain part of the IGB (Nutman et al., 2017) has also been robustly countered by Allwood et al. (2018), who provide evidence that the 'stromatolites' are merely structures produced during ductile deformation. Thus, even in metasedimentary rocks as relatively well-preserved as those found in the IGB, the controversial nature of biogenic attribution demonstrates the difficulty of identifying anything other than chemofossils in such ancient rocks.

Elsewhere in the Eoarchean Itsaq Gneiss Complex (Nutman et al., 1996) that hosts the IGB, similar supracrustal lithologies occur as small enclaves within polyphase tonalite-trondhjemite-granodiorite (TTG) gneisses and are collectively referred to as the Akilia Association (McGregor and Mason, 1977), after the eponymous island south of Nuuk, which exposes one of the largest examples (< 30m wide and ~1 km in total length when unfolded; Whitehouse et al., 2009). Indeed, the IGB is generally considered to be the largest (by far) Akilia Association enclave, likely representing the lithological precursor prior to tectonic dismemberment and intercalation with, and/or intrusion by, multiple generations of TTG gneisses. This process has effectively erased the field relationships that have been used to distinguish two suites of different age in the IGB. Consequently, any single enclave can only be assigned a specific age if it can be dated directly or is intruded by datable magmatic bodies with unambiguous ages.

Stepping down in scale from a coherent unit the size of the IGB to smaller, isolated enclaves in a TTG-dominated terrane exacerbates the problems that bear on the identification and dating of any putative biogenic remnants such enclaves might contain. Regardless of whether crustal growth occurred in the Eoarchean via a mechanism akin to modern day plate-tectonics or an alternative mechanism (e.g. Kamber, 2015; Shirey et al., 2008), it is likely that sedimentary deposits of varying age (as seen in the IGB for example) would have been brought into both intrusive and tectonic juxtaposition with a succession of igneous rocks over time scales of tens to hundreds of millions of years. It thus cannot and should not be tacitly assumed that all supracrustal enclaves in a high-strain gneissic terrane are contemporaneous and predate the oldest magmatic precursors to the TTG gneisses. As demonstrated on Akilia (Whitehouse et al., 2009), the determination of the precise age of any given enclave requires either direct dating of the unit itself (or, in the case of sediments, estimation of a maximum age of deposition from detrital zircon) and/or an unambiguous crosscutting relationship with dated igneous bodies (dykes or plutons). Whilst it is beyond the scope of the present paper to elaborate on the long-running debate about early life on Akilia, for which the reader is referred to Whitehouse et al. (2009; 2015, and references therein), it does provide arguably the most detailed and extensive investigation of a claim for Eoarchean biogenicity and, as such, demonstrates the problems associated with a reduction in scale of the host rocks and/or increasing tectonic/igneous dismemberment.

Firstly, recognition of supracrustal protoliths is complicated by the general lack of low-strain regions preserved in small enclaves. For example, spectacularly well-preserved pillow structures found in the Garbenshiefer unit of the IGB clearly identifies these as mafic volcanics that were extruded underwater. In contrast, mafic and ultramafic rocks on Akilia, interpreted as a metavolcanic basement to an Fe-rich quartzitic unit that was equated with banded iron formation (Manning et al., 2006; Mojzsis et al., 1996, Nutman et al., 1997b) have been alternatively interpreted as parts of a layered mafic intrusion, based on the presence of olivine-rich layers that potentially represent dunite or peridotite cumulates (Whitehouse et al., 2009). Similarly, the part of the Akilia enclave claimed to

host biogenic remnants, a<5m wide discontinuous layer over an (unfolded) length of \sim 400m of a quartz-amphibole-pyroxene gneiss (the qap unit of Whitehouse et al., 2015) bears little resemblance to the quartz-magnetite BIF of the IGB, despite early claims to the contrary (Mozjsis et al., 1996), and has alternatively been interpreted as the product of silification of an ultramafic protolith (Fedo and Whitehouse, 2002; Whitehouse et al., 2015; cf. Manning et al., 2006).

Secondly, assigning an age either to the qap unit or the associated mafic-ultramafic enclave has encountered difficulties due to the demonstrably tectonised contacts (Whitehouse and Fedo, 2003) that were previously claimed to be cross-cutting (Nutman et al., 1997b). Even if a cross-cutting relationship was preserved, there is the additional complication of assigning true magmatic ages to thin granitic veins, which may represent relatively small melt fractions containing largely inherited zircon that has been extracted from older gneisses (Whitehouse and Kamber, 2005).

Thirdly, attempts to directly date the qap unit provide a good example of how this approach is rarely straightforward in ancient, polyphase metamorphic terranes where isotopic chronometers are susceptible to partial or complete resetting. Although the Akilia qap unit contains zircon, these predominantly record a ca. 2.7 Ga high-grade metamorphic event (Fedo et al., 2006; Nutman et al., 1997b; Whitehouse et al., 2009) with only two ca. 3.6 Ga cores reported, the latter also probably metamorphic in origin given their contemporaneity with well-documented high-grade events in the Itsaq Gneiss Complex (Griffin et al., 1980; Nutman et al., 2000). Apatite, the mineral actually claimed to host the biogenic remnants (Mozjsis et al., 1996) records a late Paleoproterozoic age (Chew et al., 2014; Whitehouse et al., 2009). A Sm-Nd isochron derived from 'metagabbros', a component of the Akilia Association enclave on Akilia, combined with a single sample from the qap unit, yields an age of 3677 •} 36 Ma (Whitehouse et al., 2009), which could represent either a protolith age or granulite-facies metamorphic disturbance (e.g. Whitehouse, 1988) of Sm-Nd isotope systematics.

Another proposed candidate for evidence of Eoarchean life in a supracrustal association that is neither as extensive nor as well preserved as the Isua Greenstone Belt is found in the Nuvvuagittuq Greenstone Belt (NGB) of northern Canada (O'Neil et al., 2007). The NGB is a folded belt, ca. 0.5 km wide and over 4 km long (unfolded), comprised mostly of metamafic rocks (so-called "faux amphibolite" interpreted as altered pyroclastic mafic volcanics), within which thin bands of metaBIF and metachert occur in the western limb of a macrofold. Evidence of life, as claimed by Dodd et al. (2017), is in the form of haematitic microtubes and filaments in Fe-rich metasediments, comparable with those formed by bacteria near modern seafloor hydrothermal vents. Age constraints are provided by field relationships, with minimum ages from cross-cutting ca. 3.77 and 3.75 Ga trondhjemites and ca. 3.65 Ga metamorphism (Cates and Mojzsis, 2009; Darling et al., 2013), along with a maximum age of deposition from detrital zircon in quartzite (ca. 3.78 Ga; Cates et al., 2013). Regardless of the long-running debate about the possibility of a 4.3 Ga age of formation for some components of the NGB (O'Neil et al., 2012 cf. Guitreau et al., 2013), it appears to preserve evidence of biogenicity that is of similar age to that from the IGB (Rosing, 1999). As such, the IGB and NGB localities represent the most viable claims of early life, as they are constrained by well-documented field relationships with unambiguously dated lithologies, whereas the Akilia locality is considered unsubstantiated (Table 1).

4. The Labrador claim

The Saglek Block of northern Labrador, Canada, is the locality most recently added to the corpus of claims for early life on Earth. Tashiro et al. (2017) presented carbon isotopic evidence from small metapelitic enclaves in predominantly Eoarchean TTG gneisses, which they claimed to have ages in excess of 3.95 Ga, thus representing evidence for traces of Earth's earliest life. Tashiro et al.'s (2017) claim exceeds the age of examples from the IGB and NGB by up to 200 million years, to a time when the rate of meteorite bombardment was considerably greater (Bottke and Norman, 2017), with a concomitantly increased "impact frustration" to the establishment of life (Chyba, 1993; Maher and Stevenson, 1988; Sleep et al., 1989). In the Saglek claim neither the carbon isotopic data, nor the

sedimentary character of the protolith to the host rocks, are in question. However, Tashiro et al.'s (2017) assignment of a>3.95 Ga age, which is based on field mapping and geochronology presented in earlier publications by the same group (Komiya et al., 2015; 2017; Shimojo et al., 2016), conflicts with previous observations from the Saglek Block published over several decades. The rest of this paper therefore examines this new claim in detail, in order to test whether the rocks of the Saglek region may be truly claimed to host traces of Earth's earliest known life.

4.1. Geology and geochronology of the Saglek Block

In the northern Labrador Peninsula, Archean gneisses of the Nain Province extend for approximately 500 km along the coast, constituting the westernmost part of the North Atlantic Craton (NAC). The gneisses have been subdivided into the southern Hopedale and northern Saglek blocks, with the latter being the focus of recent geological studies (Komiya et al., 2015; 2017; Kusiak et al., 2018; Morino et al., 2017; Sałacińska et al., 2018; Shimojo et al., 2016; Tashiro et al., 2017; Vezinet et al., 2018). The Saglek Block is composed of Eoarchean to Neoarchean TTG gneisses tectonically intercalated with lesser amounts of supracrustal rocks and syn-tectonic granitoids, assembled during amphibolite to granulite facies metamorphism in the Neoarchean (Bridgwater et al., 1975; Krogh and Kamo, 2006; Kusiak et al., 2018; Ryan and Martineau, 2012). Archean gneissic crust was significantly reworked along the western margin of the Nain Province during the 1.8–1.7 Ga Torngat orogeny (van Kranendonk and Helmstaedt, 1990). Most geochronological work on the Saglek Block has been focussed around Saglek Bay (Fig. 1), where TTG gneisses are considered by most authors to be dominated by the Uivak I Gneiss, with magmatic protoliths of Eoarchean age (3.8-3.6 Ga; Kusiak et al., 2018; Sałacińska et al., 2018; Schiøtte et al., 1989a,b). Tashiro et al.'s (2017) claim for> 3.95 Ga traces of early life relies on studies by the same group that obtained a wider spread of ages for the Uivak I Gneiss (3890-3610 Ma; Komiya et al., 2017), and that proposed the presence of an older component of 'Iqaluk' tonalitic gneiss (> 3.9 Ga; Shimojo et al., 2016). The presence of a pre-3.8 Ga igneous component in the TTG gneisses has been demonstrated by zircon dating in other studies, including a ca. 3.9 Ga 'Nanok Gneiss' proposed by Collerson (1983) but unconfirmed in later studies on the same locality (Komiya et al., 2017; Sałacińska et al., 2018), and a ca. 3.86 Ga grey felsic orthogneiss on the shore opposite Nulliak Island (Vezinet et al., 2018). However, only Shimojo et al. (2016) claim the existence of a protolith older than 3.9 Ga. Since these age estimates are critical for the claim of>3.95 Ga life by Tashiro et al. (2017), they will be discussed in more detail in the next section.

In the field, the Uivak I Gneiss is generally described as fine-grained grey orthogneiss that, in the absence of zircon geochronology, is not readily distinguishable from younger orthogneisses of similar composition and texture, due to the intensity of later deformation and metamorphism (Collerson et al., 1982; Komiya et al., 2015; Krogh and Kamo, 2006). Some of these 'grey' gneisses have Eoarchean protoliths (e.g. Komiya et al., 2017; Krogh and Kamo, 2006; Sałacińska et al., 2018); however, widespread felsic magmatism also occurred between 3.3 and 3.0 Ga, as well as during two high-grade metamorphic events at ca. 2.7 Ga and 2.5 Ga that produced the gneissic structure (Bridgwater and Schiøtte, 1991; Krogh and Kamo, 2006; Komiya et al., 2017; Kusiak et al., 2018; Schiøtte et al., 1990, 1992). In addition, an earlier ca. 3.6 Ga high-grade metamorphic event affecting the Uivak I Gneiss has been recognised (Sałacińska et al., 2018).

These TTG gneisses are tectonically intercalated with 'supracrustal' assemblages that include clastic and chemical metasediments, along with mafic to intermediate metavolcanics (Fig. 1). Associated ultramafic gneisses may be metamorphosed cumulates (Komiya et al., 2015; Morino et al., 2017). These assemblages have been divided into two groups; an older, pre— Uivak I Nulliak assemblage, and a younger, Meso- to Neoarchean Upernavik assemblage (Bridgwater and Schiøtte, 1991). These are not readily distinguishable in the field, since pretectonic geological relationships with the host TTG gneisses have been largely obliterated by ductile deformation. The importance of distinguishing pre-Uivak I lithologies by intrusive field relationships was recognised by Komiya et al. (2015), who state "... it is important to find supracrustal rocks, cut by granitoid intrusion with well-

determined Eoarchean ages". However, they provide no evidence of Uivak Gneiss intruding metasedimentary-mafic-ultramafic associations, with photographs only showing tectonised contacts with mafic gneisses or intrusions of "young granite" (sic Komiya et al., 2015), as is also the case in subsequent publications from the same group (Komiya et al., 2017; Shimojo et al., 2016; Tashiro et al., 2017).

Another field test, and one that has been more widely adopted in the Saglek area than intrusive relationships with host TTG gneisses, is the presence or absence of the metamorphosed equivalents of mafic 'Saglek' dykes, originally described by Bridgewater et al. (1975) as a texturally distinctive generation of plagioclase-phyric to megaphyric metadykes, emplaced into the older Uivak TTG gneisses and Nulliak assemblage but pre-dating the formation of the Upernavik supracrustals and younger granitoids (Bridgwater and Collerson, 1977). In the latest version of the 1:100,000 Saglek Fjord – Hebron Fjord Area map sheet (Ryan and Martineau, 2012), the definition of Saglek dykes is broadened to include aphyric mafic and ultramafic varieties, and the supracrustal assemblages are further distinguished by the presence of 'chemical precipitate' metasediments, especially ironstones and metacherts, that are present in the Nulliak but absent in the Upernavik supracrustals. However, the map authors emphasize that the distinction is problematic, and that the criteria are not used consistently. Several large sections of supracrustal rocks mapped as 'Upernavik' in survey reports on which the map is partially based (Ryan et al., 1983; 1984) have been changed by Ryan and Martineau (2012) to 'Nulliak' (presumably on the presence of ironstones, although this is not explicitly stated). Conversely, supracrustals near Hebron that are cut by "metamorphosed porphyritic basic dykes and layered porphyritic sills that resemble the Saglek dykes" (Ryan and Martineau, 2012) were mapped as Upernavik, not Nulliak, supracrustals due the absence of associated ironstones. The authors of the map also acknowledge that, at least in the case of the 'Upernavik supracrustals', zircon dating has demonstrated that these cannot belong to a single volcano-stratigraphic sequence, as demonstrated by Bridgwater et al. (1990). Thus, it is recognised by multiple authors that the 'Saglek dyke' test is not a reliable means of distinguishing pre- and post-Uivak I supracrustal enclaves.

Dating of detrital zircon in metasediments that belong to supracrustal assemblages provides better constraints on the timing of preand post-Uivak I packages. A quartzite from 2 km south of St. John's Harbour, mapped by Ryan and Martineau (2012) as part of the Nulliak assemblage (Fig. 1b), yielded concordant ages between ca. 3850 and 3700 Ma, along with discordant, younger ages that were interpreted as having been affected by ca. 2.7 Ga metamorphism (Nutman et al., 1989). Samples of metasediment mapped as Upernavik supracrustals from Torr Bay and the northeast entrance to St. John's Harbour (Fig. 1a) yielded concordant ages of 3.65–3.20 Ga and 3.35–2.95 Ga, respectively (Schiøtte et al., 1992). The authors of these studies interpret the youngest grains in their samples as providing maximum ages of deposition for the sedimentary protoliths; taken together, they indicate the varied provenance of clastic sediments in different supracrustal enclaves within the Uivak I gneiss.

4.2. Age constraints from field relationships

Graphite-bearing metasediments with isotopically light carbon analysed by Tashiro et al. (2017) were collected from localities around St. John's Harbour, Big Island and Shuldham Island (Fig. 1). Lithologies at these localities were previously mapped as part of the Upernavik assemblage (Fig. 1a and b; Ryan and Martineau, 2012; Schiøtte et al., 1992). The only sample locality in Tashiro et al. (2017) that was previously mapped as belonging to the Eoarchean Nulliak supracrustal assemblage (Ryan and Martineau, 2012) is at Pangertok Inlet, but samples from there contain no graphite. Tashiro et al. (2017) rely on revised maps and field interpretations presented in Komiya et al. (2015; 2017) and Shimojo et al. (2016) for their correlations (Fig. 1c and d). The former two papers reassigned many occurrences of Upernavik supracrustals to the Nulliak assemblage, based on claims of observed intrusions of Uivak felsic orthogneisses and Saglek metadykes into the assemblages.

Assessing the supporting evidence for this re-assignment first requires a comment on the reliability of using mafic metadykes to differentiate between the two supracrustal assemblages. This approach was questioned over 40 years ago (Glikson, 1977 cf. Bridgwater and Collerson, 1977), but little has been done since to verify such a division in the Saglek Block. Even though they have been regarded (e.g. by Komiya et al., 2015) as equivalents of the ca. 3.5–3.3 Ga Ameralik dykes of southern west Greenland (Nutman et al., 2004), the Saglek metadykes have never been dated; furthermore, most metadykes assigned by later authors (such as Komiya et al., 2015) to the Saglek 'swarm' do not possess the distinctively porphyritic texture described by Bridgwater et al. (1975). Non-porphyritic relicts of metabasic dykes and discontinuous amphibolites are abundant in both TTG and supracrustal gneisses of the Saglek Block (e.g. Krogh and Kamo, 2006). By extension, some later authors (e.g. Komiya et al., 2015; Ryan and Martineau, 2012) assume that all pre-metamorphic relicts of mafic dykes are 'Saglek' dykes, and that supracrustal gneisses intruded by them are consequently part of the Nulliak assemblage. However, the authors that first established this distinction recognised later (Bridgwater and Collerson, 1977) that there are not only multiple generations of mafic metadykes, but also that the Upernavik assemblage itself, as previously defined, is likely to encompass various tectonic enclaves of supracrustal rocks of different ages and origins (Bridgwater and Schiøtte, 1991). Indeed, ca. 2.8 Ga ages from a "mafic enclave" in tonalitic gneiss at Tigigakyuk Inlet (Komiya et al., 2017) were interpreted as dating a relict metadyke, in the same study that uncritically assumes other mafic metadykes to be Saglek dykes. The presence of undated mafic metadykes clearly cannot be considered as a reliable basis for distinguishing the Nulliak assemblage from younger supracrustal packages.

In field photographs, Komiya et al. (2015, 2017) and Shimojo et al. (2016) claim to show the intrusion of magmatic protoliths to granitic gneiss and mafic metadykes into 'supracrustal' rocks. However, with the exception of felsic veins of the kind commonly produced during high-T metamorphism, all intrusions shown are into mafic and ultramafic gneisses, which are assumed to be contemporaneous with graphitebearing metapelites. In none of these studies do the authors demonstrate, either through field relationships or geochronological data, that granitoid 'dykes' are related to Uivak I gneisses (as opposed to the synand post-tectonic granites that abound in the area), or that discontinuous layers or sheared lenses of mafic gneiss represent metamorphosed Saglek dykes. In Shimojo et al. (2016), gneisses yielding zircon with ages older than 3.8 Ga were derived from a single outcrop near St. John's Harbour (Fig. 1), a few metres across and isolated from surrounding outcrops by vegetation (as shown in the field photo and sketch from Shimojo et al. (2016) and confirmed by the authors of this review during a visit in 2017 – see Fig. 2).

Because zircon dating of this single outcrop (Shimojo et al., 2016) is the sole geochronological basis for the claim of>3.95 Ga life by Tashiro et al. (2017), the relationships between rock types within the outcrop deserve special attention. The outcrop (Fig. 2) is a 12 by 4m exposure of felsic and mafic orthogneiss that has been scrubbed clean of lichen to reveal its structure. Shimojo et al. (2016) identify seven magmatic generations (Fig. 2a), affected by ductile deformation (foliation and folding). Samples of banded grey gneiss ('third generation', LAA 995, see Fig. 2a) and late cross-cutting granitic orthogneiss ('seventh generation', LAA 994, see Fig. 2a) were dated by Shimojo et al. (2016), yielding comparable distributions of age data that led these authors to assume that metamorphism occurred at ca. 3.87 Ga, and that the tonalitic protolith to the banded grey gneiss intruded at ca. 3.9 Ga, for which reason it was given a new name, the Iqaluk Gneiss. Re-examination of these age data will be undertaken below; here, it suffices to point out that Komiya et al. (2017), Shimojo et al. (2016), and Tashiro et al. (2017) extrapolate this result to surrounding TTG gneisses, proposing a so-called 'Iqaluk-Uivak' succession of prolonged granitoid formation between 3.9 and 3.6 Ga. This extrapolation assumes correlation between the 'Igaluk Gneiss' and nearby outcrops, which cannot be demonstrated in the field because the outcrop is completely isolated, occurring in a low-lying area of poor exposure (Fig. 2b and c). No evidence is presented that the metamorphism and deformation recorded in this, or nearby outcrops, is not related to the widespread ca. 2.7 Ga granulite-facies event that has been demonstrated by numerous studies to have produced the dominant gneissosity in most of the Saglek Block (e.g. Kusiak et al., 2018, and references therein).

The 'Iqaluk' site also provides the sole field relationship on which the>3.95 Ga life claim relies: namely, the presence of mafic gneiss of a supposed earlier ('first') generation, at the southeast end of the exposure (Fig. 2). This mafic portion is interpreted as 'supracrustal' by Shimojo et al. (2016), and as belonging to the Nulliak supracrustals by Tashiro et al. (2017). Both interpretations are entirely unsupported by evidence. There are no associated metasediments present; indeed, the nearest graphite-bearing lithologies are hundreds of metres away (Fig. 1d), and are separated from the Iqaluk site by large areas of vegetation (Fig. 2c; also see maps in Tashiro et al., 2017). There is no evidence that the undated mafic gneiss predates the 'Iqaluk' gneiss – it shares the folded gneissosity of the latter, but is separated from it by granite that intrudes across gneissosity (Fig. 2d and e) and was injected into fold axial planes ('sixth generation' of Shimojo et al., 2016; Fig. 2a). In fact, there is no reason to assume that the mafic gneiss is anything but a more mafic component of the TTG-like gneiss that dominates the outcrop.

In summary, without justification provided by either field association or geochronology, Tashiro et al. (2017) uncritically assume that the mafic orthogneiss present in the 'Iqaluk' outcrop is related to mafic components of the Nulliak supracrustal assemblage. They further assume that any mafic or metasedimentary gneiss that contains remnants of mafic metadykes must belong to the Nulliak assemblage. Neither of these assumptions holds up to scrutiny.

4.3. Age constraints from geochronological data

As explained above, the specific age constraint of>3.95 Ga for the isotopically light-carbon bearing metasediments described by Tashiro et al. (2017) relies entirely on the dating of one outcrop of 'Iqaluk Gneiss' by Shimojo et al. (2016) from which no graphite has been recorded. Tashiro et al. (2017) state that this is "...the oldest supracrustal rock in the world, intruded by the more than 3.95 Ga Uivak-Iqaluk Gneiss." This statement is misleading, since Shimojo et al. (2016) nowhere say that they have evidence for the Iqaluk Gneiss being older than 3.95 Ga; instead, they claim an age of "~3.9 Ga", and speculate that "...the precursor tonalitic magma... was possibly formed at ≥ca. 3.9 Ga." The '>3.95 Ga' age is, in fact, repeated from Komiya et al. (2015), who made the claim based on unpublished data. The interpretation of zircon data presented by Shimojo et al. (2016) will be discussed further below.

Recent dating of gneisses on Nulliak Island and the adjacent coast (Komiya et al., 2017; Morino et al., 2017; Vezinet et al., 2018) highlights the problem with assuming age equivalence between similar lithologies, both in the case of TTG gneisses (especially the fine-grained 'grey' variety that is widely assumed to belong to Uivak I), and between separate tectonic enclaves of supracrustal rocks with similar assemblages. Ultramafic rocks in multiple 'supracrustal' enclaves, mapped as Nulliak by Ryan and Martineau (2012), have yielded bulk-rock Sm-Nd regression ages of both ca. 3.8 and 3.3 Ga (albeit from sample suites that exhibit scatter beyond that attributed to analytical uncertainties, as shown by MSWDs of 15 and 4.5, respectively; Morino et al., 2017). On Nulliak Island, grey gneisses that host supracrustal enclaves, previously assumed to belong to the Eoarchean Uivak I gneiss (Ryan and Martineau, 2012), include both ca. 3.7 Ga and 3.3 Ga protoliths (Komiya et al., 2017). Post-Uivak I ages for the protoliths of 'grey gneiss' have also been obtained from Little Island (Krogh and Kamo, 2006), Big Island (Komiya et al., 2017), Tigigakyuk Inlet (Sałacińska et al., 2018) and south of St. John's Harbour (Sałacińska et al., in press). Considering such variation of protolith ages for TTG gneisses, it cannot be assumed from composition or texture that ages can be extrapolated from dated to undated outcrops. Nor can it be assumed that grey gneisses observed to intrude supracrustal rocks belong to the Eoarchean Uivak I or supposed older ('Iqaluk') TTG gneisses. Zircon dating is required where intrusive relationships are clearly observed, and this has not been undertaken in the studies that Tashiro et al. (2017) rely upon.

The St. John's Harbour East locality (Fig. 1c) identified by Tashiro et al. (2017) exposes graphitebearing pelitic (Komiya et al., 2015), conglomeritic (Tashiro et al., 2017) and siliceous (Schiøtte et al., 1992) metasediments. Detrital zircon from the locality where Tashiro et al. (2017) obtained graphitebearing samples LAD849A-C and LAD852 (Fig. 1c) previously yielded ages between ca. 3.35 Ga and 2.83 Ga (sample DB82.4X, Schiøtte et al., 1992; see Fig. 3a for replotting of isotopic data), giving a Mesoarchean maximum age of deposition that is also consistent with a multigrain zircon Lu-Hf chondritic model age of 3.05 Ga (Stevenson and Patchett, 1990). Metasediments from nearby Torr Bay yielded similar results. Neither Tashiro et al. (2017), nor the field and geochronological studies by the same group that they rely upon (Komiya et al., 2015; 2017; Shimojo et al., 2016), address the significance of these earlier data for their claims. These zircon data can only be reconciled with Eoarchean deposition of the metasediments if they either: (1) result from severe Pb-loss from much older zircon during the ~2.7 Ga granulite facies metamorphism or, (2) represent post-depositional zircon growth. As shown in Fig. 3a for metasedimentary sample DB-82.4X from St. John's Harbour East (Schiøtte et al., 1992), zircon analyses plot on or close to the concordia curve between ca. 3.3 and 2.8 Ga. If such zircon had originally crystallised at ~3.95 Ga, and experienced Pb-loss during highgrade (granulite facies) metamorphism at ~2.7 Ga, the analyses should lie along a discordia line that deviates markedly from concordia at the ²⁰⁷Pb/²⁰⁶Pb ages represented by these zircon analyses, which is clearly not the case. Furthermore, a plot of the α -dose (from U and Th decay) accumulated between hypothetical zircon crystallization at ~3.95 Ga and metamorphism at ~2.7 Ga (Fig. 3b) shows that only a few grains in DB- 82.4X would be fully metamict ("stage III" of Murakami et al., 1991, using the revised α -doses of Pidgeon, 2014) at \sim 2.7 Ga, the majority having sufficiently low U and Th contents that they would remain mostly crystalline (stage I) and hence, are unlikely to have undergone profound Pb loss. The Lu-Hf data obtained on a population of zircon from sample DB-82.4X (Stevenson and Patchett, 1990) are also difficult to reconcile with a>3.95 Ga age. When plotted on a Hf isotope evolution diagram (Fig. 3c) at the average ²⁰⁷Pb/²⁰⁶Pb age of ~3.0 Ga obtained from the ion microprobe U-Pb data, back extrapolation along a zircon Pb-loss trajectory (Lu/Hf ≈ 0) from this point to hypothetical zircon crystallization at ~3.95 Ga implies an improbable, highly suprachondritic (εHf_{3950Ma}≈+20) source. Alternatively, if the zircon represents metamorphic growth at ~3 Ga, the Hf isotope composition should lie on a typical crustal evolution trend at this time (reference trends are shown in Fig. 3c for mafic and felsic rocks originating from a chondritic source at 3.95 Ga), which clearly is not the case. Thus, both alternatives that would permit a ca. 3.95 Ga age are contradicted by the long published U-Pb and Lu-Hf isotope data.

So far, the only detrital zircon study of metasediments previously mapped as part of the Nulliak assemblage yielded a population of ca. 3845 Ma ages (sample 83-187, Nutman and Collerson, 1991; see Fig. 1b for location). As with DB-82.4X, accumulated radiation damage in this sample at 2.7 Ga (Fig. 3b) indicates that only a few grains would be susceptible to Pb-loss at this time and the reported ages are therefore likely to provide a maximum age of deposition, as was suggested by Nutman and Collerson (1991). However, Komiya et al. (2015) suggest that they have all experienced Pb loss, and consequently argue that the data instead provide a minimum depositional age, with the oldest concordant datum having the least Pb loss. This is a similar argument to that in Shimojo et al. (2016), where the oldest single analysis from the 'Iqaluk Gneiss' is used to suggest that the protolith is older than ca. 3.9 Ga. Such arguments are illogical; while the possibility of Pb loss is always present in metamorphosed rocks, it cannot be just assumed, nor should such assumptions form the basis of interpretation without independent evidence, for example from non-equivalence of multiple in situ analyses in the same zircon growth phase (e.g. Whitehouse et al., 2017). Detrital ages are, by definition, older than the deposition of the host sediment, and data affected by Pb loss do not provide real ages; therefore, no datum could ever be used to provide a minimum age of deposition in a sediment, regardless of Pb loss.

As discussed in the previous section on field relationships, Tashiro et al.'s (2017) age of>3.95 Ga is based on the dating of zircon at a single outcrop (Fig. 2) of 'Iqaluk Gneiss' (Shimojo et al., 2016). Two of the seven magmatic generations proposed by Shimojo et al. (2016) were dated by laser ablation—

inductively coupled plasma mass spectrometry (LA-ICPMS) on zircon grains characterized by cathodoluminescence (CL). Both samples yielded similarly-scattered ages that reflect a complex magmatic and metamorphic history with significant Pb loss. The data are rather imprecise, with individual 2σ uncertainties on ²⁰⁷Pb/²⁰⁶Pb ages averaging •} 67 Ma (range•}18 to•} 136 Ma). The 238U/206Pb ratios also range widely in precision, from 0.9 to 8.5% (20), with random dispersion of the data away from Concordia in both directions, suggesting that there was large secular variation in isotope count rates during many analyses, or that external precision has been grossly underestimated. Even if one accepts the assertion that the single oldest analysis of 3953 • } 54 Ma dates the formation of the magmatic protolith and that all other data are younger due to the effects of later metamorphism, the uncertainty of this single datum undermines the claim for an age in excess of 3.95 Ga. Furthermore, this datum is not a unique statistical outlier; pooling of a large subset of the oldest analyses (within 5% discordance limits) yields a statistically significant (p > 0.05) population with a mean ²⁰⁷Pb/²⁰⁶Pb age of 3865 •} 4 Ma (n=142 of 304 analyses). Such an analysis includes data that Shimojo et al. (2016) interpret as both igneous and metamorphic, based on CL observations (oscillatory versus unzoned) and Th/U values ("metamorphic" with Th/U<0.48). However, criteria to distinguish igneous and metamorphic zircon are inappropriately applied. Not all igneous zircon will have strong oscillatory zoning, and the higher U content of what appears to be 'unzoned' zircon dampens CL response and obscures growth zoning (Hoskin and Schaltegger, 2003). In addition, although Th/U values are commonly used to distinguish metamorphic from igneous zircon, with a threshold value far lower (\sim 0.1) than that employed by Shimojo et al. (see review by Rubatto, 2017 and references therein), the use of Th/U is unreliable, particularly in granulite facies rocks (Moller et al., 2003). Inspection of data from both samples LAA994 and LAA995 shows almost complete overlap of ages between zircon ascribed to metamorphic and igneous growth; as such, the two types are not statistically distinguishable. Furthermore, Shimojo et al. (2016) use ca. 3870 Ma data from sample LAA994 of granitic gneiss, whose protolith intruded across gneissosity, to infer that all metamorphism and deformation occurred at this time, providing a minimum age for all generations of magmatism in the outcrop. However, they do not provide an age estimate for the gneissic protolith, instead relying on the interpretation of unzoned, low-CL zircon as metamorphic. This interpretation ignores the possibility of zircon inheritance in granitic melts produced during high-grade metamorphic events that elsewhere in the Saglek Block, along with granitic magmatism during and after these events, have been dated at ca. 2.7 Ga and 2.5 Ga (e.g. Baadsgaard and Collerson, 1979; Krogh and Kamo, 2006; Kusiak et al., 2018; Schiøtte et al., 1989a,b; Sałacińska et al., 2018; Vezinet et al., 2018).

Faced with such uncertainties in this critical age constraint, both statistically and in terms of field relationships, it cannot be convincingly demonstrated that graphite occurs in metasediments that predate the 'Iqaluk' gneiss. The use of '>3.95 Ga' by Tashiro et al. (2017) is not even supported by the Shimojo et al. (2016) paper itself, where it is merely suggested as a possible interpretation, without substantial evidence. The assumption that multiple exposures of TTG gneisses in the Saglek Bay area (renamed as Iqaluk-Uivak Gneiss in Tashiro et al., 2017) are of similar age is completely unsupported by the evidence. Finally, the interpretation that the graphite-bearing metasediments belong to supracrustal assemblages that predate the TTG gneisses is not only unsupported by zircon geochronology, in one locality it is clearly contradicted by previous work (Schiøtte et al., 1992; Stevenson and Patchett, 1990). In light of these many weaknesses in the chain of evidence, the claim by Tashiro et al. (2017) to have found the oldest traces of life remains unsubstantiated.

5. Conclusions

It was not the purpose of this study to present new evidence to add to the long-running debate about the presence and age of life in the earliest part of the Earth's history. Instead, we have presented an assessment of such claims, with information that is available to any reader of the literature, in which we stress the vital importance of unambiguous and reliable interpretations of field relationships, tied to equally reliable geochronology. Without rigorously applying these criteria,

claims of evidence for early and/or earliest life will remain questionable. This is especially the case in studies like that of Tashiro et al. (2017), where such essential evidence is not provided, instead exclusively relying on the veracity of work already published. Such subordination of supporting evidence puts the onus on the reader to delve into the literature to extract the facts, or otherwise take the authors presentation of such at face value. Instead, it should be the scientific responsibility of the claimant to present the evidence in a way that the reader can objectively assess.

To end on a more positive note, when examined against the key geological and geochronological criteria, there is good evidence for isotopically light, potentially biogenic carbon in the Eoarchean, particularly from the relatively well-preserved and laterally extensive Isua Greenstone Belt (Rosing et al., 1999). Likewise, if precipitation of banded iron formation truly requires a biologically mediated process, the IGB again provides an abundance of unambiguous, geochronologically well-constrained lithology (Whitehouse and Fedo, 2007). The (trace) fossil evidence from the Eoarchean remains more circumspect and, with the exception of a claim from the Nuvvuagittuq Supracrustal Belt (Dodd et al., 2017), has been robustly challenged. This is not to say that such evidence cannot exist, simply that all such claims need a foundation of good geology and geochronology to support them. Without these, the presence of life in the Earth's oldest rocks will remain speculative.

Acknowledgements

The authors are grateful to Randy Parrish and reviewers Richard Stern and anon. for their constructive comments on this manuscript, the Nunatsiavut Government and Parks Canada for permission to undertake fieldwork in the Saglek region in 2014 and 2017, and to the staff of the Nunatsiavut Group of Companies for logistical support. Financial support is acknowledged from: the Knut and Alice Wallenberg Foundation grant 2012.0097 and the Swedish Research Council grant 2012-4370 to MJW; the National Science Centre, Poland, for the POLONEZ Fellowship to DJD (UMO-2016/23/P/ST10/01214, funded through the European Union's Horizon 2020 research and innovation programme under the Marie Skłodowska-Curie MSCA grant agreement No. 665778), and for MCSA grant PIOF-GA-2010-273412 and NSC OPUS grant 2014/15/B/ST10/04245 to MAK; SAW and DJD acknowledge support from the ARC Centre of Excellence in Core to Crust Fluid Systems.

Appendix A. Supplementary data

Supplementary data to this article can be found online at <u>www.elsevier.com/locate/precamres</u>

References

- Allwood, A.C., Walter, M.R., Burch, I.W., Kamber, B.S., 2007. 3.43 billion-year-old stromatolite reef from the Pilbara Craton of western Australia: ecosystem-scale insights to early life on Earth. Precambr. Res. 158, 198–227.
- Allwood, A.C., Rosing, M.T., Flannery, D.T., Hurowitz, J.A., Heirwegh, C.M., 2018. Reassessing evidence of life in 3700-million-year-old rocks of Greenland. Nature 563, 241–244.
- Appel, P.W.U., Fedo, C.M., Moorbath, S., Myers, J.S., 1998. Recognizable primary volcanic and sedimentary features in a low-strain domain of the highly deformed, oldest known (≈ 3.7–3.8 Gyr) Greenstone Belt, Isua, West Greenland. Terra Nova 10, 57–62.
- Appel, P.W.U., Moorbath, S., Myers, J.S., 2003. Isuasphaera isua (Pflug) revisited. Precambr. Res. 126, 309–312.
- Baadsgaard, H., Collerson, K.D., 1979. The Archean gneiss complex of northern Labrador. 1. preliminary U-Th-Pb geochronology. Can. J. Earth Sci. 16, 951–961.
- Bolhar, R., Kamber, B.S., Moorbath, S., Fedo, C.M., Whitehouse, M.J., 2004. Characterisation of early Archaean chemical sediments by trace element signatures. Earth Planet. Sci. Lett. 222, 43–60.
- Bottke, W.F., Norman, M.D., 2017. The late heavy bombardment. Annu. Rev. Earth Planet. Sci. 45, 619–647.
- Brasier, M.D., Antcliffe, J., Saunders, M., Wacey, D., 2015. Changing the picture of Earth's earliest fossils (3.5–1.9 Ga) with new approaches and new discoveries. Proc. Natl. Acad. Sci. 112, 4859–4864.
- Bridgwater, D., Collerson, K.D., 1977. On the origin of early archaean gneisses: a reply. Contrib. Mineral. Petrol. 62, 179–191.
- Bridgwater, D., Mengel, F., Schiøtte, L., Winter, J., 1990. Research on the Archean rocks of Northern Labrador, progress report. Current Research Newfoundland Department of Mines and Energy, Geological Survey Branch, Report 90-1, 227-236.
- Bridgwater, D., Schiøtte, L., 1991. The Archaean gneiss complex of northern Labrador, a review of current results, ideas and problems. Bull. Geol. Soc. Den. 39, 153–166.
- Bridgwater, D., Collerson, K.D., Hurst, R.W., Jesscau, C.W., 1975. Field characters of the early Precambrian rocks from Saglek, Coast of Labrador. Report of Activities. Department of Energy, Mines and Resources, Geological Survey of Canada, Ottawa, pp. 287–296.
- Bridgwater, D., Allaart, J.H., Schopf, J.W., Klein, C., Walter, M.R., Barghoorn, E.S., Strother, P., Knoll, A.H., Gorman, B.E., 1981. Microfossil-like objects from the Archaean of Greenland: a cautionary note. Nature 289, 51–53.
- Cates, N.L., Mojzsis, S.J., 2009. Metamorphic zircon, trace elements and Neoarchean metamorphism in the ca. 3.75 Ga Nuvvuagittug supracrustal belt, Quebec (Canada). Chem. Geol. 261, 99–114.
- Cates, N.L., Ziegler, K., Schmitt, A.K., Mojzsis, S.J., 2013. Reduced, reused and recycled: detrital zircons define a maximum age for the Eoarchean (ca. 3750–3780Ma) Nuvvuagittuq Supracrustal Belt, Quebec (Canada). Earth Planet. Sci. Lett. 362, 283–293.
- Chew, D.M., Petrus, J.A., Kamber, B.S., 2014. U-Pb LA–ICPMS dating using accessory mineral standards with variable common Pb. Chem. Geol. 363, 185–199.
- Chyba, C.F., 1993. The violent environment of the origin of life: Progress and uncertainties. Geochim. Cosmochim. Acta 57, 3351–3358.

- Collerson, K.D., 1983. Ion microprobe zircon geochronology of the Uivak gneisses: implications for the evolution of early terrestrial crust in the North Atlantic Craton. Lunar Planet. Inst. Tech. Rep. 83–03, 28–33.
- Collerson, K.D., Kerr, A., Vocke, R.D., Hanson, G.N., 1982. Reworking of sialic crust as represented in late Archaean-age gneisses, northern Labrador. Geology 10, 202–208.
- Darling, J.R., Moser, D.E., Heaman, L.M., Davis, W.J., O'Neil, J., Carlson, R., 2013. Eoarchean to Neoarchean evolution of the Nuvvuagittuq Supracrustal belt: new insights from U-Pb zircon geochronology. Am. J. Sci. 313, 844–876.
- Dauphas, N., van Zuilen, M., Wadhwa, M., Davis, A.M., Marty, B., Janney, P.E., 2004. Clues from Fe isotope variations on the origin of early Archean BIFs from Greenland. Science 306, 2077–2080.
- de Ronde, C.E.J., de Wit, M.J., 1994. Tectonic history of the Barberton greenstone belt, South Africa: 490 million years of Archean crustal evolution. Tectonics 13, 983–1005.
- Dodd, M.S., Papineau, D., Grenne, T., Slack, J.F., Rittner, M., Pirajno, F., O'Neil, J., Little, C.T.S., 2017. Evidence for early life in Earth's oldest hydrothermal vent precipitates. Nature 543, 60–64.
- Fedo, C.M., Whitehouse, M.J., 2002. Metasomatic origin of quartz-pyroxene rock, Akilia, Greenland, and implications for Earth's earliest life. Science 296, 1448–1452.
- Fedo, C.M., Myers, J.S., Appel, P.W.U., 2001. Depositional setting and paleogeographic implications of earth's oldest supracrustal rocks, the>3.7Ga Isua Greenstone belt, West Greenland. Sediment. Geol. 141–142, 61–77.
- Fedo, C.M., Whitehouse, M.J., Kamber, B.S., 2006. Geological constraints on detecting the earliest life on Earth: a perspective from the Early Archaean (older than 3.7 Gyr) of southwest Greenland. Philos. Trans. R. Soc. B 361, 851–867.
- Frei, R., Bridgwater, D., Rosing, M., Stecher, O., 1999. Controversial Pb-Pb and Sm-Nd isotope results in the early Archean Isua (West Greenland) oxide iron formation: preservation of primary signatures versus secondary disturbances. Geochim. Cosmochim. Acta 63, 473–488.
- Glikson, A.Y., 1977. On the origin of early Archaean Gneisses, Discussion of the Paper: The Major Petrological and Geochemical Characters of the 3,600 m.y. Uivak Gneisses from Labrador, by D. Bridgwater and K.D Collerson. Contrib. Mineralal. Petrol. 62, 171–178.
- Griffin, W.L., McGregor, V.R., Nutman, A., Taylor, P.N., Bridgwater, D., 1980. Early Archaean granulite-facies metamorphism south of Ameralik, West Greenland. Earth Planet. Sci. Lett. 50, 59–74.
- Guitreau, M., Blichert-Toft, J., Mojzsis, S.J., Roth, A.S.G., Bourdon, B., 2013. A legacy of Hadean silicate differentiation inferred from Hf isotopes in Eoarchean rocks of the Nuvvuagittuq supracrustal belt (Quebec, Canada). Earth Planet. Sci. Lett. 362, 171–181.
- Hoskin, P.W.O., Schaltegger, U., 2003. The Composition of Zircon and Igneous and Metamorphic Petrogenesis. Rev. Mineral. Geochem. 53, 27–62.
- Kamber, B.S., 2015. The evolving nature of terrestrial crust from the Hadean, through the Archaean, into the Proterozoic. Precambr. Res. 258, 48–82.
- Komiya, T., Yamamoto, S., Aoki, S., Sawaki, Y., Ishikawa, A., Tashiro, T., Koshida, K., Shimojo, M., Aoki, K., Collerson, K.D., 2015. Geology of the Eoarchean,>3.95 Ga,
- Nulliak supracrustal rocks in the Saglek Block, northern Labrador, Canada: the oldest geological evidence for plate tectonics. Tectonophysics 662, 40–66.
- Komiya, T., Yamamoto, S., Aoki, S., Koshida, K., Shimojo, M., Sawaki, Y., Aoki, K., Sakata, S., Yokoyama, T.D., Maki, K., Ishikawa, A., Hirata, T., Collerson, K.D., 2017. A prolonged granitoid

- formation in Saglek Block, Labrador: zonal growth and crustal reworking of continental crust in the Eoarchean. Geosci. Front. 8, 355–385.
- Konhauser, K.O., Hamade, T., Raiswell, R., Morris, R.C., Ferris, F.G., Southam, G., Canfield, D.E., 2002. Could bacteria have formed the Precambrian banded iron formations? Geology 30, 1079–1082.
- Krogh, T.E., Kamo, S.L., 2006. Precise U-Pb zircon ID-TIMS ages provide an alternative interpretation to early ion microprobe ages and new insights into Archean crustal processes, northern Labrador. In: Reimold, W.U., Gibson, R.L. (Eds.), Processes on the Early Earth: Geological Society of America Special Paper. Geological Society of America, pp. 91–103.
- Kusiak, M.A., Dunkley, D.J., Whitehouse, M.J., Wilde, S.A., Sałacińska, A., Konečny, P., Szopa, K., Gawęda, A., Chew, D., 2018. Peak to post-peak thermal history of the Saglek Block of Labrador: a multiphase and multi-instrumental approach to geochronology. Chem. Geol. 484, 210–223.
- Lepland, A., Arrhenius, G., Cornell, D., 2002. Apatite in early Archean Isua supracrustal rocks, southern West Greenland: its origin, association with graphite and potential as a biomarker. Precambr. Res. 118, 221–241.
- Lepland, A., van Zuilen, M.A., Arrhenius, G., Whitehouse, M.J., Fedo, C.M., 2005. Questioning the evidence for Earth's earliest life—Akilia revisited. Geology 33, 77–79.
- Lopez-Martinez, M., York, D., Hanes, J.A., 1992. A 40Ar/39Ar geochronological study of komatiites and komatiitic basalts from the lower Onverwacht volcanics: Barberton Mountain Land, South Africa. Precambr. Res. 57, 91–119.
- Maher, K.A., Stevenson, D.J., 1988. Impact frustration of the origin of life. Nature 331, 612–614.
- Manning, C.E., Mojzsis, S.J., Harrison, T.M., 2006. Geology, Age and Origin of Supracrustal Rocks at Akilia, West Greenland. Am. J. Sci. 306, 303–366.
- McGregor, V.R., Mason, B., 1977. Petrogenesis and geochemistry of metabasaltic and metasedimentary enclaves in the Amitsoq gneisses, West Greenland. Am. Mineral. 62, 887–904.
- McKeegan, K.D., Kudryatsev, A.B., Schopf, J.W., 2007. Raman and ion microscopic imagery of graphitic inclusions in apatite from older than 3830 Ma Akilia supracrustal rocks, west Greenland. Geology 35, 591–594.
- Mojzsis, S.J., Arrhenius, G., McKeegan, K.D., Harrison, T.M., Nutman, A.P., Friend, C.R.L., 1996. Evidence for life on Earth before 3,800 million years ago. Nature 384, 55–59.
- Mojzsis, S.J., Coath, C.D., Greenwood, J.P., McKeegan, K.D., Harrison, T.M., 2003. Mass independent isotope effects in Archean (2.5 to 3.8 Ga) sedimentary sulfides determined by ion microprobe analysis. Geochim. Cosmochim. Acta 67, 1635–1658.
- Moller, A., O'Brien, P.J., Kennedy, A., Kroner, A., 2003. Linking growth episodes of zircon and metamorphic textures to zircon chemistry: an example from the ultrahigh-temperature granulites of Rogaland (SW Norwary). In: Vance, D., Muller, W., Villa, I.M. (Eds.), Geochronology: Linking the Isotopic Record with Petrology and Textures. Geological Society of London Special Publication, pp. 65–81.
- Morino, P., Caro, G., Reisberg, L., Schumacher, A., 2017. Chemical stratification in the post-magma ocean Earth inferred from coupled 146,147Sm–142,143Nd systematics in ultramafic rocks of the Saglek block (3.25–3.9 Ga; northern Labrador, Canada). Earth Planet. Sci. Lett. 463, 136–150.
- Murakami, T., Chakaumakos, B.C., Ewing, R.C., Lumpkin, G.R., Weber, W.J., 1991. Alpha-decay event damage in zircon. Am. Mineral. 76, 1510–1532.

- Myers, J.S., Crowley, J.L., 2000. Vestiges of life in the oldest Greenland rocks? a review of early Archean geology in the Godthabsfjord region, and reappraisal of field evidence for>3850 Ma life on Akilia. Precambr. Res. 103, 101–124.
- Nishizawa, M., Takahata, N., Terada, K., Komiya, T., Ueno, Y., Sano, Y., 2005. Rare-Earth element, lead, carbon, and nitrogen geochemistry of apatite-bearing metasediments from the ~3.8 Ga Isua Supracrustal Belt, West Greenland. Int. Geol. Rev. 47, 952–970.
- Nutman, A.P., Collerson, K.D., 1991. Very early Archean crustal-accretion complexes preserved in the North Atlantic Craton. Geology 19, 791–794.
- Nutman, A.P., Friend, C.R.L., 2006. Petrography and geochemistry of apatites in banded iron formation, Akilia, W. Greenland: consquences for oldest life evidence. Precambr. Res. 147, 100–106.
- Nutman, A.P., Friend, C.R.L., 2009. New 1:20000 scale geological maps, synthesis and history of investigation of the Isua supracrustal belt and adjacent orthogneisses, souther West Greenland: a glimpse of Eoarchaean crust formation and orogeny. Precambr. Res 172, 189–211.
- Nutman, A.P., Fryer, B.J., Bridgwater, D., 1989. The early Archaean Nulliak (supracrustal) assemblage, northern Labrador. Can. J. Earth Sci. 26, 2159–2168.
- Nutman, A.P., McGregor, V.R., Friend, C.R.L., Bennett, V.C., Kinny, P.D., 1996. The Itsaq Gneiss complex of southern West Greenland; the world's most extensive record of early crustal evolution (3900–3600 Ma). Precambr. Res. 78, 1–39.
- Nutman, A.P., Mojzsis, S.J., Friend, C.R.L., 1997b. Recognition of>=3850 Ma waterlain sediments in West Greenland and their significance for the early Archaean Earth. Geochim. Cosmochim. Acta 61, 2475–2484.
- Nutman, A.P., Bennett, V.C., Friend, C.R.L., Rosing, M.T., 1997a. ~ 3710 and ≥ 3790 Ma volcanic sequences in the Isua (Greenland) supracrustal belt; structural and Nd isotope implications. Chem. Geol. 141, 271–287.
- Nutman, A.P., Bennett, V.C., Friend, C.R.L., McGregor, V.R., 2000. The early Archaean Itsaq Gneiss Complex of southern West Greenland: the importance of field observations in interpreting age and isotopic constraints for early terrestrial evolution. Geochim. Cosmochim. Acta 64, 3035–3060.
- Nutman, A.P., Friend, C.R.L., Barker, S.L.L., McGregor, V.R., 2004. Inventory and assessment of Palaeoarchaean gneiss terrains and detrital zircons in southern West Greenland. Precambr. Res. 135, 281–314.
- Nutman, A.P., Friend, C.R.L., Paxton, S., 2009. Detrital zircon sedimentary provenance ages for the Eoarchaean Isua supracrustal belt southern West Greenland: Juxtaposition of an imbricated ca. 3700Ma juvenile arc against an older complex with 3920–3760Ma components. Precambr. Res 172, 212–233.
- Nutman, A.P., Bennett, V.C., Friend, C.R.L., 2017. Seeing through the magnetite: reassessing Eoarchean atmosphere composition from Isua (Greenland) ≥3.7 Ga banded iron formations. Geosci. Front. 8, 1233–1240.
- O'Neil, J., Carlson, R.W., Paquette, J.-L., Francis, D., 2012. Formation age and metamorphic history of the Nuvvuagittuq Greenstone Belt. Precambr. Res. 220–221, 23–44.
- O'Neil, J., Francis, D., Stevenson, R.K., 2007. Nd isotopic constraints from the 3.8 Ga Nuvvuagittuq greenstone belt for the degree of depletion of the early Earth's mantle. Geochim. Cosmochim. Acta 71 A740-A740.
- Pflug, H.D., 2001. Earliest organic evolution. essay to the memory of Bartholomew Nagy. Precambr. Res. 106, 79–91.

- Pflug, H.D., Jaeschke-Boyer, H., 1979. Combined structural and chemical analysis of 3800-Myr-old microfossils. Nature 280, 483.
- Pidgeon, R., 2014. Zircon radiation damage ages. Chem. Geol. 367, 13–22.
- Roedder, E., 1981. Are the 3,800-Myr-old Isua objects microfossils, limonite-stained fluid inclusions, or neither? Nature 293, 459.
- Rose, N.M., Rosing, M.T., Bridgwater, D., 1996. The origin of metacarbonate rocks in the Archaean Isua supracrustal belt, West Greenland. Am. J. Sci. 296, 1004–1044.
- Rosing, M.T., 1999. 13C-Depleted Carbon Microparticles in 3700-Ma Sea-Floor Sedimentary Rocks from West Greenland. Science 283, 674–676.
- Rosing, M.T., Frei, R., 2004. U-rich Archaean sea-floor sediments from Greenland indications of>3700 Ma oxygenic photosynthesis. Earth Planet. Sci. Lett. 217, 237–244.
- Rosing, M.T., Rose, N.M., Bridgwater, D., Thomsen, H.S., 1996. Earliest part of Earth's stratigraphic record: a reappraisal of the>3.7 Ga Isua (Greenland) supracrustal sequence. Geology 24, 43–46.
- Rubatto, D., 2017. Zircon: the metamorphic mineral. Rev. Mineral. Geochem. 83, 261–295.
- Ryan, B., Martineau, Y., 2012. Revised and coloured edition of 1992 map showing the Geology of the Saglek Fiord Hebron Fiord area, Labrador (NTS 14L/2,3,6,7). Scale: 1:100 000, Government of Newfoundland and Labrador, Department of Natural Resources, Geological Survey, pp. Map 2012-2015, Open File 2014L/0091 (Update of map originally released as Newfoundland Department of Mines and Energy, Geological Survey Branch, Map 92-18B and Geological Survey of Canada, Open File 2466).
- Ryan, A.B., Martineau, Y., Bridgwater, D., Schiøtte, L., Lewry, J., 1983. The Archean- Proterozoic boundary in the Saglek Fiord area, Labrador, report 1, Current Research, Newfoundland Department of Mines and Energy, Mineral Development Division, pp. 91–98.
- Ryan, A.B., Martineau, Y., Korstgaad, J., Lee, D., 1984. The Archean proterozoic boundary in northern Labrador, report 2, Current Research, REport, pp. 12–20.
- Sałacińska, A., Kusiak, M.A., Whitehouse, M.J., Dunkley, D.J., Wilde, S.A., Kielman, R., 2018. Complexity of the early Archean Uivak Gneiss: Insights from Tigigakyuk Inlet, Saglek Block, Labrador, Canada and possible correlations with south West Greenland. Precambr. Res. 315, 103–119.
- Sałacińska, A., Kusiak, M.A., Whitehouse, M.J., Dunkley, D.J., Wilde, S.A., Kielman, R., Krol, P., in press. Gneiss forming events in the Saglek Block, Labrador: a reappraisal of the Uivak Gneiss. International Journal of Earth Sciences.
- Schidlowski, M., Appel, P.W.U., Eichmann, R., Junge, C.E., 1979. Carbon isotope geochemistry of the 3.7 × 109-yr-old Isua sediments, West Greenland: implications for the Archaean carbon and oxygen cycles. Geochim. Cosmochim. Acta 43, 189–199.
- Schiøtte, L., Compston, W., Bridgwater, D., 1989b. U-Th-Pb ages of single zircons in Archean supracrustals from Labrador, Canada. Can. J. Earth Sci. 26, 2636–2644.
- Schiøtte, L., Compston, W., Bridgwater, D., 1989a. Ion-probe U-Th-Pb zircon dating of polymetamorphic orthogneisses from northern Labrador, Canada. Can. J. Earth Sci. 26, 1533–1556.
- Schiøtte, L., Noble, S., Bridgwater, D., 1990. U-Pb mineral ages from northern Labrador: possible evidence for interlayering of Early and Middle Archean tectonic slices. Geosci. Can. 17, 227–231.

- Schiøtte, L., Nutman, A.P., Bridgwater, D., 1992. U-Pb ages of single zircons within Upernavik Metasedimentary rocks and regional implications for the tectonic evolution of the Archean –Nain Province, Labrador. Can. J. Earth Sci. 29, 260–276.
- Shimojo, M., Yamamoto, S., Sakata, S., Yokoyama, T.D., Maki, K., Sawaki, Y., Ishikawa, A., Aoki, K., Aoki, S., Koshida, K., Tashiro, T., Hirata, T., Collerson, K.D., Komiya, T., 2016. Occurrence and geochronology of the Eoarchean, ~3.9 Ga, Iqaluk Gneiss in the Saglek Block, northern Labrador, Canada: evidence for the oldest supracrustal rocks in the world. Precambr. Res. 278, 218–243.
- Shirey, S.B., Kamber, B.S., Whitehouse, M.J., Mueller, P.A., Basu, A.R., 2008. A review of the isotopic and trace element evidence for mantle and crustal processes in the Hadean and Archean: Implications for the onset of plate tectonic subduction. In: Condie, K.C., Pease, V.L. (Eds.), When Did Plate Tectonics Start on Earth? Geological Society of America, Memoir, pp. 1–29.
- Sleep, N.H., Zahnle, K.J., Kasting, J.F., Morowitz, H.J., 1989. Annihilation of ecosystems by large asteroid impacts on the early Earth. Nature 342, 139.
- Stevenson, R.K., Patchett, P.J., 1990. Implications for the evolution of continental crust from Hf isotope systematics of Archean detrital zircons. Geochim. Cosmochim. Acta 54, 1683–1697.
- Tashiro, T., Ishida, A., Hori, M., Igisu, M., Koike, M., Mejean, P., Takahata, N., Sano, Y., Komiya, T., 2017. Early trace of life from 3.95 Ga sedimentary rocks in Labrador, Canada. Nature 549, 516–518.
- Thorpe, R.I., Hickman, A.H., Davis, D.W., Mortensen, J.K., Trendall, A.F., 1992. U Pb zircon geochronology of Archaean felsic units in the Marble Bar region, Pilbara Craton, Western Australia. Precambr. Res. 56, 169–189.
- Towe, K.M., 1991. Aerobic carbon cycling and cerium oxidation: significance for Archean oxygen levels and banded iron-formation deposition. Palaeogeogr. Palaeoclimatol. Palaeoecol. 97, 113–123.
- Ueno, Y., Yurimoto, H., Yoshioka, H., Komiya, T., Maruyama, S., 2002. Ion microprobe analysis of graphite from ca. 3.8 Ga metasediments, Isua supracrustal belt, West Greenland: relationship between metamorphism and carbon isotopic composition. Geochim. Cosmochim. Acta 66, 1257–1268.
- van Kranendonk, M.J., 2006. Volcanic degassing, hydrothermal circulation and the flourishing of early life on Earth: a review of the evidence from c. 3490–3240 Ma rocks of the Pilbara Supergroup, Pilbara Craton, Western Australia. Earth Sci. Rev. 74, 197–240.
- van Kranendonk, M., Helmstaedt, H., 1990. Late Archean geologic history of the Nain Province, North River-Nutak map area, Labrador, and its tectonic significance. Geosci. Can. 17, 231–237.
- van Kranendonk, M.J., Philippot, P., Lepot, K., Bodorkos, S., Pirajno, F., 2008. Geological setting of Earth's oldest fossils in the ca. 3.5Ga Dresser Formation, Pilbara Craton, Western Australia. Precambr. Res. 167, 93–124.
- van Zuilen, M.A., Lepland, A., Arrhenius, G., 2002. Reassessing the evidence for the earliest traces of life. Nature 418, 627.
- van Zuilen, M.A., Mathew, K., Wopenka, B., Lepland, A., Marti, K., Arrhenius, G., 2005. Nitrogen and argon isotopic signatures in graphite from the 3.8-Ga-old Isua Supracrustal Belt, Southern West Greenland. Geochim. Cosmochim. Acta 69, 1241–1252.
- Vezinet, A., Pearson, D.G., Thomassot, E., Stern, R.A., Sarkar, C., Luo, Y., Fisher, C.M., 2018. Hydrothermally-altered mafic crust as source for early Earth TTG: Pb/Hf/O isotope and trace element evidence in zircon from TTG of the Eoarchean Saglek Block, N Labrador. Earth Planet. Sci. Lett. 503, 95–107.

- Westall, F., Folk, R.L., 2003. Exogenous carbonaceous microstructures in Early Archaean cherts and BIFs from the Isua Greenstone Belt: implications for the search for life in ancient rocks. Precambr. Res. 126, 313–330.
- Whitehouse, M.J., 1988. Granulite fades Nd-isotopic homogenization in the Lewisian complex of northwest Scotland. Nature 331, 705.
- Whitehouse, M.J., Fedo, C.M., 2003. Deformation features and critical field relationships of early Archaean rocks, Akilia, southwest Greenland. Precambr. Res. 126, 259–271.
- Whitehouse, M.J., Fedo, C.M., 2007. Searching for Earth's earliest life in southern West Greenland history, current status, and future prospects. In: Van Kranendonk, M.J., Smithies, R.H., Bennett, V. (Eds.), Earth's Oldest Rocks. Developments in Precambrian Geology. Elsevier, pp. 841–853. Whitehouse, M.J., Kamber, B.S., 2005. Assigning dates to thin gneissic veins in high-grade metamorphic terranes: a cautionary tale from Akilia, southwest Greenland. J. Petrol. 46, 291–318.
- Whitehouse, M.J., Kamber, B.S., Fedo, C.M., Lepland, A., 2005. Integrated Pb- and Sisotope investigation of sulphide minerals from the early Archaean of southwest Greenland. Chem. Geol. 222, 112–131.
- Whitehouse, M.J., Myers, J.S., Fedo, C.M., 2009. The Akilia Controversy: field, structural and geochronological evidence questions interpretations of>3.8 Ga life in SW Greenland. J. Geol. Soc. London 166, 335–348.
- Whitehouse, M.J., Schoenberg, R., Fedo, C.M., Kamber, B.S., 2015. Does a heavy Feisotope composition of akilia quartz-amphibole-pyroxene rocks necessitate a BIF origin? Astrobiology 15, 816–824.
- Whitehouse, M.J., Nemchin, A.A., Pidgeon, R.T., 2017. What can Hadean detrital zircon really tell us? a critical evaluation of their geochronology with implications for the interpretation of oxygen and hafnium isotopes. Gondwana Res. 51, 78–91.

Figure captions

Fig. 1. Maps of the Saglek Bay/St. John's Harbour area from various publications, showing different interpretations of supracrustal lithologies. (a) from Schiøtte et al. (1992); (b) part of the Ryan and Martineau (2012) map at same scale as map (a), showing division of supracrustals into Upernavik and Nulliak assemblages. Sample positions shown from various publications; location of outcrop in Shimojo et al. (2016) is incorrect; correct position (red star) taken from Komiya et al. (2017) and field observations by the authors in 2017. (c) map from Tashiro et al. (2017) of St. John's Harbour East area, showing localities of graphite-bearing samples; (d) map from Tashiro et al. (2017) of the St. John's Harbour South area. All 'pelitic rocks' are regarded by Tashiro et al. as belonging to the Nulliak supracrustal assemblage, contrary to earlier publications. (For interpretation of the references to colour in this figure legend, the reader is referred to the web version of this article.)

Fig. 2. The outcrop described in Shimojo et al. (2016). (a) interpretative sketch map after Shimojo et al. (2016), showing seven magmatic generations, including the Iqaluk Gneiss (generation 3) and mafic gneisses (hornblendite and amphibolite, generations 1 and 2, respectively) assigned to the Nulliak supracrustal assemblage by Tashiro et al. (2017). (b) photograph of outcrop from Shimojo et al. (2016) with mafic gneisses indicated by green arrow. Area and view direction of photograph D shown in red. (c) view of outcrop looking east towards the closest outcrops of supracrustals, which are over 150m away across a significant area of no-exposure. (d) view of SE corner of outcrop, showing banded gneiss ('Iqaluk') separated from mafic gneiss by deformed metagranite. Area and view direction of photo E shown in blue. (e) view of mafic gneiss intruded by metagranite to the right. Photograph in (b) after Shimojo et al. (2016); Photographs in (c), (d) and (e) taken during visit by the authors in 2017. Rock types identified and numbered by Shimojo et al. (2016) are marked. (For interpretation of the references to colour in this figure legend, the reader is referred to the web version of this article.)

Fig. 3. Isotope systematics of U-Pb and Lu-Hf in zircon from samples DB-82.4X (siliceous metasediment, Upernavik supracrustal assemblage, east entrance St. John's Harbour; Schiøtte et al., 1992) and 83-187 (quartzite, Nulliak supracrustal assemblage, 2 km south of St. John's Harbour; Nutman and Collerson, 1991). The former is from the same locality where Tashiro et al. (2017) identify graphite in associated metapelite; see Fig. 1 for both sample localities. (A) Concordia plot of U-Pb ion microprobe data for zircon from sample DB-82.4X. Data plot between ca. 3.3 and 2.8 Ga on the concordia; if such zircon had originally crystallised at 3.95 Ga (black star), and experienced Pbloss during high-grade metamorphism at 2.7 Ga, the data should lie along a discordia line (dashed), which they do not. (B) Plot of hypothetical accumulated α -dose (from U and Th decay) in 3.95 Ga zircon at the time of metamorphism (2.7 Ga), for U-Th compositions of zircon from samples DB-82.4X and 83-187. Shaded areas show the stages of radiation damage due α -recoil (Murakami et al., 1991). Most zircon grains plot in the stage 1 field and would have been crystalline and hence are unlikely to have undergone profound Pb-loss. (C) Plot of Hf isotope evolution of a bulk zircon separate from sample DB-82.4X (Stevenson and Patchett, 1990) at 3.0 Ga, the average ²⁰⁷Pb/²⁰⁶Pb age of the ion microprobe data shown in (A). Extrapolating back along a Pb-loss trajectory (Lu/Hf≈0) from this point to 3.95 Ga (black star) would require an improbably high supra-chondritic source. Alternatively, if the ca. 3 Ga age is metamorphic, the Hf isotope composition should lie on a typical crustal evolution trend from a chondritic source at 3.95 Ga (for mafic or felsic rocks, as shown), which clearly is not the case.

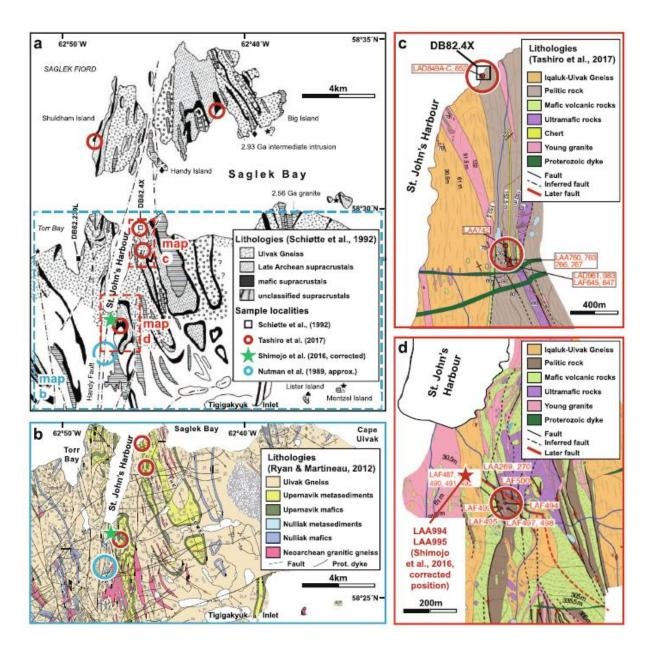


Figure 1




Figure 2

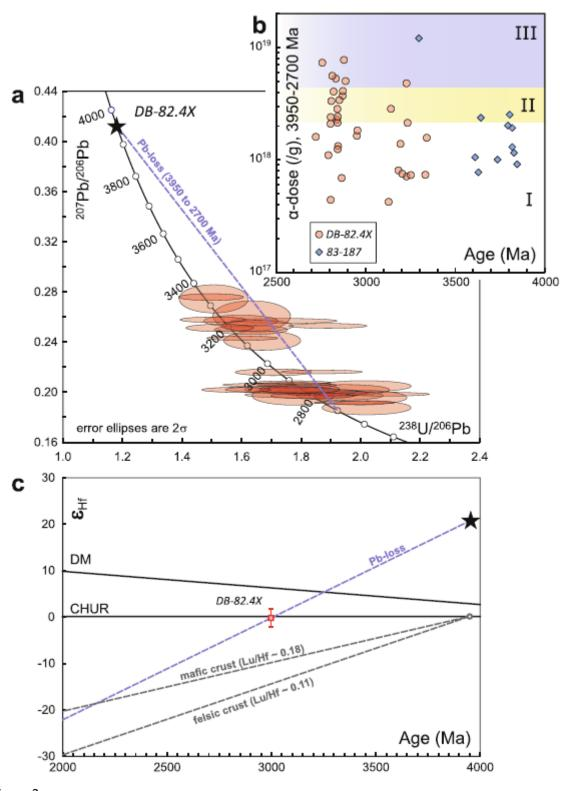


Figure 3

Table 1. Summary of evidence for terrestrial life before 3.4Ga

Biomarker	Claim age	Primary reference	Assessment criteria				
			Field relationships	Geochronological constraints	Suitability of host	Evidence of biogenicity	Reliability
PILBARA, WESTERN	AUSTRALIA						
Microfossils + microscale (SIMS) C isotopes	3.46 Ga	Schopf et al., 2017	Apex chert in stratigraphic sequence with dated volcanics	Indirect: Between volcanics with zircon ages of ca. 3.47, 3.46 Ga (1)	Microfossils hosted by epiclastics and syndepositional hydrothermal veins in chert (2)	Kerogenous filaments w. variable δ13C down to -25%; filaments could be abiogenic phyllosilicate with later hydrocarbon films (3)	low
Microbial mat fossils	3.48 Ga	Noffke et al., 2013	sediments in well-preserved succession	Direct: ca. 3.48Ga from detrital zircon and overlying volcanic (4)	Intertidal sediments	Organic films draped over ripple beds, akin to modern biomats	viable
BARBERTON, SOUTH	AFRICA						
Trace fossils & C isotopes	3.48 Ga	Furnes et al., 2004	Basalt/komatiite in stratigraphic sequence with chemical sediments (chert); Prenite-pumpelleyite-facies metamorphism	Direct: Ar-Ar age for metamorphism (ca. 3.48 Ga, 5); detrital zircon dating (ca. 3.48Ga, 6)	Altered basaltic glass in pillow lavas; oncoids in black chert breccia	δ13C down to -25‰ in oncoids;	viable
ISUA GREENSTONE E	ELT, WEST GREE	ENLAND					
Relict microfossils	3.8 Ga	Pflug & Jaeschke-Boyer, 1979	>3.7 Ga metachert in Banded Iron Formation (BIF)	Direct:: ca. 3.7 Ga, Pb-Pb isochron from metaBIF (7) and detrital (volcaniclastic) zircon (8)	Extreme deformation precludes preservation of spherical body fossils (9)	Apparently fluid inclusions (10) or cavities (11). Organic matter present probably recent endolithic (cf. 12)	discredited
Bulk rock carbon isotopes	3.7 Ga	Schidlowski et al., 1979	metacarbonate (replacing sediments)	metacarbonate age unknown (<3.7 Ga)	IGB metacarbonates not original sediments (13, 14)	Range of bulk $\delta 13C$ not replicated (15)	discredited
Microscale (SIMS) carbon isotopes	>3.7 Ga	Mojzsis et al., 1996	metacarbonate (replacing sediments)	metacarbonate age unknown (<3.7 Ga)	IGB metacarbonates not original sediments (13, 14)	Graphite in apatite association not unique to supracrustals (16)	discredited
Bulk rock carbon isotopes	3.78 Ga	Rosing, 1999	Clastic metasediments in sequence with dated volcanics	Direct: ca. 3.78 Ga Sm-Nd age (with mafics); Indirect: zircon dating of felsic volcanics, more reliable (ca. 3.70 Ga; 17)	Clastic metasediments	Bulk δ13C of about -19 ‰ consistent with a biogenic origin	viable
Microscale (SIMS) carbon isotopes	3.8 Ga	Ueno et al., 2002	Cherts >3.7 Ga; metacarbonate age unknown (<3.7 Ga)	as above	IGB metacarbonates not original sediments (13, 14); cherts more suitable.	Less extreme fractionation (most 813C >-15 ‰), could be abiogenic (18)	low

Table 1 (cont.)

Biomarker	Claim age	Primary reference	Assessment criteria				
			Field relationships	Geochronological constraints	Suitability of host	Evidence of biogenicity	Reliability
ISUA GREENSTONE B	BELT, WEST GREE	ENLAND (cont.)					
Step-release carbon and nitrogen isotopes	3.8 Ga	Nishizawa et al., 2005	BIF	as above	Quartz magnetite BIF; suitable host	Bulk δ13C ~ -30 ‰ from high T release inferred to be in diagenetic Corg in mt.; δ15N values inconclusive (cf. 19)	viable
Stromatolites	>3.7Ga	Nutman et al. 2016	metacarbonate (dolomite) in metasediment-metavolcanic sequence	as above	Suitable	Morphological ('cones'); 3D structural analysis indicates ridges produced by deformation (20)	discredited
AKILIA, GOTHÅBSFJO	ORD, WEST GREE	NLAND					
Microscale carbon isotopes	>3.86 Ga	Mojzsis et al., 1996	metaBIF?	Indirect: ca. 3.65 Ga (21, 22); debatably cut by quartz diorite at ca. 3.86 Ga; age from possibly xenocrystic zircon (21, 23 cf. 24, 25, 26)	Controversial; chemical sediment (21, 27, 28) or metamorphosed igneous rocks (22, 29, 30, 31)?	Graphite inclusions in apatite; graphite not found in some subsequent studies (32, 33 <i>cf.</i> 34); apatite is young (35, 36).	discredited
NUVVUAGITTUQ, QU	EBEC						
Microfossils and carbon isotopes	≥3.77 Ga	Dodd et al., 2017	Altered and metamorphosed ocean floor rocks intruded by trondhjemite	Indirect: zircon dating of intruding trondhjemite: ca. 3.77-3.75 Ga (37)	Fe-rich metasediments (hydrothermal seafloor vent deposits) in ocean floor mafic gneisses and chemical metasediments; amphibolite- facies metamorphism	δ13C down to -15‰ in graphite associated with apatite	viable
SAGLEK BAY, LABRA	ADOR						
carbon isotopes	>3.95Ga	Tashiro et al, 2017	Clastic metasediments assigned to pre-3.95 Ga supracrustals, based on unproven intrusion of ca. 3.9 Ga tonalite into correlated mafic rocks	Indirect: zircon dating of ca. 3.9 Ga tonalitic gniess (38); Direct: pre-3.95 Ga age contradicted by ca. 3.2 Ga detrital zircon in same metasediments (39)	Graphite in clastic metasediments	δ13C down to -25% in graphite from metapelite; graphite absent in enclaves with ironstone or BIF charcteristic of older supracrustals	discredited (this study)

References:

⁽¹⁾ Thorpe et al., 1992; (2) van Kranendonk, 2006; (3) Brasier et al., 2015; (4) van Kranendonk et al., 2008; (5) Lopez-Martinez et al., 1992; (6) de Ronde et al., 1994(7) Frei et al., 1999; (8) Nutman et al., 2009; (9) Appel et al., 2003; (10) Bridgwater et al., 1981; (11) Roedder, 1981; (12) Westall and Folk, 2003; (13) Rose et al., 1996; (14) Rosing et al., 1996; (15) van Zulien et al., 2002; (16) Lepland et al., 2002; (17) Nutman and Friend, 2009; (18) Whitehouse and Fedo, 2007; (19) van Zulien et al., 2005; (20) Allwood et al., 2018; (21) Manning et al., 2006; (22) Fedo et al., 2006; (23) Nutman et al., 1997b; (24) Myers and Crowley, 2000; (25) Whitehouse and Fedo, 2003; (26) Whitehouse and Kamber, 2005; (27) Dauphas et al., 2004; (28) Mojzsis et al., 2003; (29) Bolhar et al., 2004; (30) Fedo and Whitehouse, 2002; (31) Whitehouse et al., 2005; (32) Lepland et al., 2005; (33) Nutman and Friend, 2006; (34) McKeegan et al., 2007; (35) Whitehouse et al., 2009; (36) Chew et al., 2014; (37) Cates et al., 2013; (38); Shimojo et al., 2016; (39) Schiøtte et al., 1992.