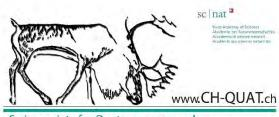




### DÉPARTEMENT DE LA JUSTICE, DE LA SÉCURITÉ ET DE LA CULTURE

OFFICE DU PATRIMOINE ET DE L'ARCHÉOLOGIE SECTION ARCHÉOLOGIE



Swiss society for Quaternary research











Title page: Jean Baptiste, Landschap met koeien nabij Oudenaarde; ©Musea Brugge, Dominique Provost Art Photography, Lukas Art in Flanders vzw

doi: https://10.5281/zenodo.3527265

## Table of content

### **FOREWARD**

P	ROGRAMME	1
A	bstract of talks	4
	SESSION 1 SOIL SCIENCE FROM PAST TO PRESENT	5
	Soils or sediments? The role of Roger Langohr's process-oriented approach in understanding carbonate-related palaeosols of the stratigraphic record  A. Mindszenty	5
	The Abc soil types: Podzoluvisols, Albeluvisols, or Retisols? A review S. Dondeyne and J.A. Deckers	6
	Use of the database of the subsoil in Flanders (DOV) in soil and archaeological research V. Vanwesenbeeck et al.	7
	SESSION 2 SOIL SCIENCE IN RESCUE ARCAEOLOGY	8
	Les faux poteaux plantés, et après ? J. Vanmoerkerke et al	8
	Study of past and present records in soils from Lorraine (France): a geoarchaeological approach in a rescue archaeological context  A. Gebhardt	9
	Méthodologie d'une recherche paléoenvironnementale en archéologie préventive : l'exemple du site de Kerkhove Stuw (Belgique) F. Cruz et al	. 10
	SESSION 3 SOILS AND LANDSCAPES IN PREHISTORY AND HISTORY	. 11
	Contribution of soil science to some neglected aspects of the Neolithic way of life. Synthological contribution of soil science to some neglected aspects of the Neolithic way of life. Synthological contribution of soil science to some neglected aspects of the Neolithic way of life. Synthological contribution of soil science to some neglected aspects of the Neolithic way of life. Synthological contribution of soil science to some neglected aspects of the Neolithic way of life. Synthological contribution of soil science to some neglected aspects of the Neolithic way of life. Synthological contribution of soil science to some neglected aspects of the Neolithic way of life. Synthological contribution of soil science and selected aspects of the Neolithic way of life. Synthological contribution of soil science and selected aspects of the Neolithic way of life. Synthological contribution of soil science and selected aspects of the Neolithic way of life. Synthological contribution of science and selected aspects of the Neolithic way of life.	
	Land use and settlement dynamics in the bays of Bevaix and Cortaillod (Neuchâtel Lake, Switzerland) during the Late Bronze Age (HaB)  J. Deák et al.	. 12
	Pioneers in a tidal landscape: tracking down the Roman colonisation of the Zwin area  D. Verwerft et al	. 13

	25 years of urban geoarchaeology in Belgium Y. Devos et al	14
Δ	Abstract of posters	15
	Soil and archaeological groundworks for landscape development projects of the Flemish Land Agency C. Ampe and K. Gheysen	
	Drift sand-Podzol hydrosequences in the Mol-Dessel area, NE Belgium K. Beerten	17
	Early Middle Age soils and sediments formation in artificialised environment: new evider from micromorphology  Q. Borderie	
	The role of soils in the management of the archaeological heritage of Wallonia  O. Collette	19
	Facing complexity: an interdisciplinary study of a medieval pre-urban Dark Earth from the centre of Aalst (Belgium)  Y. Devos et al.	
	Apports de la micromorphologie des sols à l'interprétation de trois séquences sédimentaires lorraines bien datées  A. Gebhardt et al	21
	Impact anthropique anciens sur les sols forestiers. Quelques études de cas en contexte archéologique et expérimental  A. Gebhardt	22
	Approche interdisciplinaire d'un atelier minéralurgique du XV <sup>e</sup> s à Sainte-Marie aux-Mine (Haut-Rhin, France) A. Gebhardt et al	
	Assèchement et dégradation des sols durant le Subatlantique : un niveau repère antique dans le Grand Est ?  A. A. Gebhardt et al.	
	Traces de roulage ou de labour ? Le diagnostic micromorphologique  A. Gebhardt and R. Langohr	25
	Palaeosoils as indicators of local palaeoenvironmental changes. Mosaics from the Hungarian loess studies  F. Horváth et al.	26

	decalcification?  J. Hinsch Mikkelsen et al	27
	Soil type versus archaeological potential – a complex story P. Pawełczak et al	28
	Decarbonation in semi-arid Mediterranean soils: how is it possible?  R. Poch et al	29
	On the castle at Den Everberg, the Kruisborrekapel and the Oud Verbrand Hof van Boyendael. An archaeological evaluation of the alleged castle of the Heren van Everberg or and around the Everberg in Everberg (Kortenberg, prov. Vlaams-Brabant, Belgium) W. Sevenants	
	The importance of geoarchaeology to deepen the knowledge of ancient monuments: sustainable research and development. Cases studies from Basarabi, Adamclisi, Lower Silvas (Romania) and Barcelona (Spain)  D. Turcanu-Carutiu et al	21
4	bstracts (papers published in the book edited for the conference)	32
	The evolution and medieval re-use of a prehistoric barrow at Wielsbeke (West Flanders, Belgium)  F. Beke et al	3
	Bioturbation and the formation of latent stratigraphies on prehistoric sites: two case- studies from the Belgian-Dutch coversand area Ph. Crombé et al	34
	Settlement of the first farmers in the Belgian loess belt. The edaphic factor.  R. Langohr	35
	L'écobuage, une pratique agricole méconnue des archéologues. L'apport de l'étude archéopédologique du sol écobué de Transinne (Belgique)  C. Menbrivès et al	36
	The byre's tale farming nutrient-poor cover sands at the edge of the Roman Empire (NW-Belgium)  J. Hinsch Mikkelsen et al	37
	Use of the database of the subsoil in Flanders (DOV) in soil and archaeological research K. Oorts et al	
	Archaeology and soil science in Flanders  M. Pieters	39

Soils as records of Past and Present: the geoarchaeological approach. Focus on: is there time for fieldwork today? - Bruges (Belgium), 6 & 7.11.2019.

A distinct pedogenetic path under a Mediterranean climate, the case of soils on Areny sandstone formation (Tremp basin, NE Iberian Peninsula)	
R. Poch et al	40
Micromorphologie des constructions en terre et convergence de faciès. Le cas du site des Genêts à Ablis (Yvelines, France)	;
M. Rué et al	41
Curbing the tide. The discovery of a Roman terp along the Heistlaan in Ramskapelle	
(Knokke-Heist, Belgium)	
D. Verwerft et al	42

#### **FOREWORD**

J. Deák, C. Ampe, J. Hinsch Mikkelsen, M. Deceuninck

This document is edited at the occasion of the Geoarchaeological meeting of Brugge: Soils as records of Past and Present: the geoarchaeological approach. Focus on: is there time for fieldwork today? - Bruges (Belgium), 6 & 7.11.2019. It contains the abstracts of talks and posters presented during the scientific meeting and the abstracts of papers of the book edited at this occasion (Deák et al., 2019)

In the past few decades, soil science has contributed greatly to discussions on climatic and environmental changes, as well as to the understanding of various topics of human impact on landscapes and the environment. This meeting aims to address these complex issues and to demonstrate how they are approached and unravelled through past and current interdisciplinary research. The plenary talks, the posters and the scientific paper of the book edited at the occasion of this meeting try to answer the following questions:

- What is the current state of research on soils as a record of past and present?
- How is soil research able to contribute to the unravelling of important archaeological issues?
- How do formerly collected soil data help us today?
- Can we still learn from nature through field observation?
- Is there still time to do fieldwork?
- Is fieldwork sufficiently relevant, or should it be entirely replaced by graphs and modelling?
- How do we deal with limited budgets when an infinite number of soils characteristics exist and many analyses are possible?
- How to continue when sometimes authorities are reluctant and collaborations are hampered?
- What are some of the future challenges?


By organising this meeting, we would like to pay honour to all the scientific contributions of Roger Langohr, who manages to fascinate, motivate and promote scientists that are active in various research fields and come from all parts of the world.

November 2019

#### References:

Judit Deák, Carole Ampe and Jari Hinsch Mikkelsen (Eds.). 2019. Soils as records of past and Present. From soil surveys to archaeological sites: research strategies for interpreting soil characteristics. Proceedings of the Geoarchaeological Meeting Bruges (Belgium), 6 & 7 November, 2019. Raakvlak, Archaeology, Monuments and Landscapes of Bruges and Hinterland, Belgium. 320 pp.

doi.: https://10.5281/zenodo.3417724



Photos: Roger Langohr

#### 9:15-9:40 Welcome words

Jari Hinsch Mikkelsen – Soil science, archaeology and fieldwork, a brief reflection. Judit Deák and Carole Ampe – GAMB19: why and how? Short overview of a participative project.

Mariebelle Deceuninck – The venue, some practical information.

### Session 1 Soil science for understanding past and present Chair: Dr. Erzsébet Horváth Andrea Mindszenty - Soils or sediments? The role of Roger Langohr's process-9:40-10:00 oriented approach in understanding carbonate-related palaeosols of the stratigraphic record. 10:00-10:20 Stefaan Dondeyne and Seppe Deckers - The Abc soil type: Podzoluvisols, Albeluvisols, or Retisols? A review. 10:20-10:35 Veerle Vanwesenbeeck and Katrien Oorts - Use of the Database of the Subsoil of Flanders (DOV) in soil and archaeological research. 10:35-11:00 **Brief presentation of posters** Chair: Dr. Judit Deák 11:10-11.30 Coffee break Session 2 Soil science in rescue archaeology Chair: Prof. Em. Dr. Seppe Deckers 10:30-11:50 Jan Vanmoerkerke - Les faux poteaux plantés, et après? 11:50-12:10 Anne Gebhardt - Study of past and present records in soils from Lorraine (France): a geoarchaeological approach in rescue archaeological context. 12:10-12:30 Frederic Cruz et al. - Méthodologie d'une recherche paléoenvironnementale en archéologie préventive : l'exemple du site de Kerkhove Stuw (Belgium). 12.30-13:50 Lunch and poster presentations

Session 3	Soils and landscapes in prehistory and history Chair: Prof. Em. Dr. Eric Van Ranst
13:50-14:00	Surprise event.
14:00-14:20	Kai Fechner et al Contribution of soil science to some neglected aspects of the Neolithic way of life. Synthesis of recent works between Rhine and Seine.
14:20-14:40	Judit Deák et al Land use and settlement dynamics in the bays of Bevaix and Cortaillod (Neuchâtel Lake, Switzerland) during the Late Bronze Age (HaB).
14:40-15:00	Dieter Verwerft - Pioneers in a tidal landscape: tracking down the Roman colonisation of the Zwin area
15:00-15:20	Yannick Devos et al 25 years of urban geoarchaeology in Belgium.
15.20-15.50	Coffee break and poster presentations
Session 4	Key-note presentation (15:50-17:00) Prof. Em. Dr. Georges Stoops – Introduction words
	Roger Langohr - Prospection for Geo-, Eco- and Archaeopedology. Potentials, limitations, gaps and problems for the future.
17:00-17:15	Concluding on- and closing of the meeting Prof. Dr. Philippe Crombé
17:15-17:30	Walking to the townhall of Bruges
17:30-17:45	Welcome by Nico Blontrock, Alderman for culture of the city of Bruges in the Gothic Hall
	Interview with the editors of the Proceedings of the Geoarchaeological Meeting: Soils as records of Past and Present.
47 45 40 00	

### 17:45-19:00 Reception offered by the City Council of Bruges



Photos: Roger Langohr

#### SESSION 1 SOIL SCIENCE FROM PAST TO PRESENT

Soils or sediments? The role of Roger Langohr's process-oriented approach in understanding carbonate-related palaeosols of the stratigraphic record

A. Mindszenty

Abstract of talks

Eötvös L. University, Budapest, Hungary

Corresponding author: Andrea Mindszenty, andrea.mindszenty@gmail.com

This paper is a summary of palaeopedologically-oriented research on and the interpretation of subaerial exposure-related features in cyclically organised shallow marine carbonates. We point out that the structure of soil profiles in such environments cannot be interpreted simply in terms of pedogenesis. Apparent soil-thickness is not necessarily proportional with soil-maturity and clays and secondary carbonates are not always direct indicators of climate, either.

**Keywords**: carbonate palaeosols, soil-maturity, climate signal, Late Triassic, Hungary

### The Abc soil types: Podzoluvisols, Albeluvisols, or Retisols? A review

S. Dondeyne<sup>1</sup> and J.A. Deckers<sup>2</sup>

Abstract of talks

- <sup>1</sup> Department of Geography, Ghent University, Gent, Belgium
- <sup>2</sup> Department of Earth and Environmental Sciences, University of Leuven, Leuven, Belgium

© S. Dondeyne https://orcid.org/0000-0002-7422-7860

Corresponding author: S. Dondeyne, <a href="mailto:stefaan.dondeyne@ugent.be">stefaan.dondeyne@ugent.be</a>

At an archaeological excavation site in central Belgium, we found whitish soil material interspersing a clay illuviation horizon under a Roman road. Starting from this case, we will illustrate how insights into soil formation and soil geography are relevant for understanding landscape evolution and archaeology. We do this by focusing on the 'Abc' soil types, which are silt-loam soils that are well-drained and have a mottled and discontinuous clay illuviation horizon. In Belgium, these soils are, almost exclusively, found under ancient forests. To explain their formation, two hypotheses have been proposed. A first assumes that chemical weathering leads to the degradation of the clay illuviation horizon, a process enhanced by the acidifying effect of forest vegetation. A second hypothesis explains their morphology as relict features from periglacial phenomena. We further review how views on their formation were reflected in Soil Taxonomy (Glossudalfs), the FAO legend of the soil map of the world (Podzoluvisols) and in the World Reference Base for soil resources (Albeluvisols and Retisols). If we accept the hypothesis that the morphology of the Abc soil types has to be attributed to periglacial phenomena, Abc soil types must have been more widespread before deforestation. Agricultural activities promoted the homogenisation of the subsoil and the fading of their morphologic characteristics. A Roman road would have prevented such a homogenisation process. These insights help elucidate the evolution of past and current landscapes.

**Keywords**: soil formation, archaeology, Soil Taxonomy, World Reference Base, Belgian soil classification

Use of the database of the subsoil in Flanders (DOV) in soil and archaeological research V. Vanwesenbeeck et al.

Flemish government, Department of Environment, Flemish Planning Bureau for the Environment and Spatial Development (VPO), Brussels, Belgium

Corresponding author: Veerle Vanwesenbeeck, veerle.vanwesenbeeck@vlaanderen.be

Soil data in Flanders are included in the DOV soil database available to all users. As such, the work done by soil surveyors and scientists is still very relevant today. This paper explains what kind of soil data are included in DOV and how they can be consulted. The aim of DOV is to become the reference for sharing data, knowledge and services, about the soil and subsoil of Flanders. It concerns open data, which can be integrated and linked to other data sources. In addition to raw data, DOV offers professional knowledge and interpreted information, as well as the services and applications to activate and mobilize these data.

**Keywords**: soil, soil data, database, DOV, soil profile, soil map, soil heritage, photographs, erosion, soil organic carbon content, landslides, archaeological research

#### SESSION 2 SOIL SCIENCE IN RESCUE ARCAEOLOGY

#### Les faux poteaux plantés, et après ?

J. Vanmoerkerke<sup>1</sup>, W. Tegel<sup>2</sup> and C. Laurelut<sup>23</sup>

Corresponding author: Jan Vanmoerkerke, jan.vanmoerkerke@culture.gouv.fr

Pour un archéologue, une pièce de bois dans le substrat, en positon verticale ou légèrement incliné, est un « poteau », d'autant plus quand le bois est conservé et apparaît régulier et aménagé. Ce véritable dogme archéologique a du mal à être battu en brèche et son identification alternative comme une simple branche enfoncée dans le sol, n'est que rarement envisagé et généralement exclue par maintes archéologues. Vingt ans après il est donc plus que jamais utile, au moins pour les archéologues, de décrire ces structures. Nous discutons également de l'intérêt potentiel de ces branches, qui s'avèrent extrêmement courantes en plaine alluviale, pour d'autres types d'étude.

**Mots-clés** : archéologie, dendrochronologie, poteau planté, chêne, branche enfoncée, faux poteau planté, pseudo trou de poteau

<sup>&</sup>lt;sup>1</sup> Service Regional de l'Archeologie, Ministere de la Culture, Chalons-en-Champagne, France

<sup>&</sup>lt;sup>2</sup> Institut für Waldwachstum und dendroökologie, Universite de Freiburg, Allemagne

<sup>&</sup>lt;sup>3</sup> Inrap, Centre de Reims, UMR Trajectoires, France

Study of past and present records in soils from Lorraine (France): a geoarchaeological approach in a rescue archaeological context

A. Gebhardt

Abstract of talks

Université de Strasbourg, CNRS, LIVE UMR 7362, France Université de Lorraine, CNRS, LIEC UMR 7360, France INRAP Grand Est, France

**Corresponding author**: Anne Gebhardt, anne.gebhardt-even@inrap.fr

This paper presents some aspects of past and present records gathered during the last two decades, examining soil profiles in rescue archaeological contexts in Lorraine. After a general presentation of the regional geomorphological context, the paper will report and discuss some results collected through both archaeological prospection and excavation phases.

Finally, this report is an opportunity to make some conclusions on the possible geoarchaeological approach to rescue archaeology in Lorraine (France).

**Keywords**: rescue archaeology, geoarchaeology, case studies, Lorraine, France

# Méthodologie d'une recherche paléoenvironnementale en archéologie préventive : l'exemple du site de Kerkhove Stuw (Belgique)

F. Cruz<sup>1</sup>, J. Sergant<sup>1</sup>, A. Storme<sup>2</sup>, L. Allemeersch<sup>1</sup>, K. Aluwé1, J. Jacops<sup>1</sup>, H. Vandendriessche<sup>3</sup>, G. Noens<sup>1</sup>, J. Mikkelsen<sup>1</sup>, J. Rozek<sup>1</sup>, P. Laloo<sup>1</sup> and P. Crombé<sup>3</sup>

Auteur de correspondance : Frédéric Cruz, Cruz: fredericcruz@hotmail.com

En archéologie comme dans les études paléoenvironnementales, la phase de terrain est essentielle, car elle constitue la collecte des données et du matériel qui vont servir aux études en laboratoire. Cette étape est d'autant plus délicate en contexte préventif que le temps est un facteur clé. La méthodologie employée lors des fouilles préventives du site de Kerkhove Stuw a permis une étude paléoenvironnementale approfondie, apportant de nouvelles informations sur l'évolution du paysage de la vallée de l'Escaut depuis la fin du Weichsélien.

Mots-clés : méthodologie, fouilles préventives, paléoenvironnement, alluvial, Tardiglaciaire, Holocène

<sup>&</sup>lt;sup>1</sup> Gate bvba, Gand, Belgique

<sup>&</sup>lt;sup>2</sup> Université de Gand, département de géologie, section Paléontologie, Gand, Belgique

<sup>&</sup>lt;sup>3</sup> Université de Gand, département d'archéologie, section Préhistoire, Gand, Belgique

#### SESSION 3 SOILS AND LANDSCAPES IN PREHISTORY AND HISTORY

# Contribution of soil science to some neglected aspects of the Neolithic way of life. Synthesis of recent works between Rhine and Seine

K. Fechner<sup>1, 2</sup>, D. Bosquet<sup>3</sup> and F. Broes<sup>4</sup> avec la collaboration de Laurence Burnez-Lanotte<sup>5</sup>, Viviane Clavel<sup>1</sup>, Laurent Deschodt<sup>1</sup>, Hugues Doutrelepont (†), Guillaume Hulin<sup>6</sup>, Joseph Hus<sup>7</sup>, Roger Langohr<sup>8</sup>

- <sup>1</sup> INRAP, Hauts-de-France, Villeneuve d'Ascq/ Achicourt, France
- <sup>2</sup> UMR 7041 ARSCAN, equipe Archeologies environnementales, France
- <sup>3</sup> Service public de Wallonie, Agence wallonne du Patrimoine, Namur, Belgique
- <sup>4</sup> INRAP, Hauts-de-France, Achicourt, France/ Universite Gand, Belgique
- <sup>5</sup> Professeur, Universite de Namur, laboratoire LIATEC et UMR 8215 , Belgique
- <sup>6</sup> INRAP, Direction Scientifique et Technique, Paris, France
- <sup>7</sup> Centre de physique du globe, Dourbes, France
- <sup>8</sup> ASDIS, Bruxelles, Belgique

Abstract of talks

Auteur de correspondance: Kai Fechner, kai.fechner@inrap.fr

La zone entre Rhin et Seine a été étudiée avec l'aide de pédologues depuis les années 50, avec un focus particulier sur les périodes néolithiques et de l'âge du Bronze. Depuis les années 90, les auteurs ont été actifs en continu sur les sites d'archéologie préventive et proposent un état d'avancement sur une série de sujets étudiés depuis sur le terrain et par des analyses de laboratoire et/ou des lames minces. Il s'agit de remplissages de fossés et de palissades, de fosses de différentes tailles y compris les Schlitzgruben, les horizons de surface bien datés hérités et transformés par les humains, comprenant horizons naturels tardiglaciaires et début holocène des milieux bien drainés, surfaces d'activités et de mise en culture, et pour finir les enclos, avec un focus sur les cartographies de phosphate.

**Mots-clés**: analyses physico-chimiques, micromorphologie, phosphore, Europe du nord-ouest, Mésolithique, Néolithique, âge du Bronze, fossé, palissade, fosse, Schlitzgruben, four, foyer, pédogenèse tardiglaciaire, horizon de surface, labours, fertilité, «sol» d'occupation, jardin, champs, chasse, rituel

The area between Rhine and Seine has been investigated with the help of soils scientists since the fifties, with a special focus on the Neolithic and Bronze age periods. The authors have been active here continuously on survey archaeological sites since the nineties and propose a state of advancement on a number of issues that have been studied since then on the field and by soil analyses and/or thin sections: ditch fillings, palisades, pits of different sizes including Schlitzgruben, well dated surface horizons, inherited or transformed by the humans, including Tardiglacial and Early Holocene natural horizons in well-drained conditions, occupation levels and plough horizons, and finally enclosures, focusing on their phosphate analyses.

**Keywords**: soil analysis, micromorphology, phosphorus, north-western Europe, Mesolithic, Neolithic, Bronze age, ditch, pit, Schlitzgruben, oven, fireplace, tardiglacial soil formation, surface horizon, ploughing, fertility, occupation level, garden, field, hunting, ritual.

# Land use and settlement dynamics in the bays of Bevaix and Cortaillod (Neuchâtel Lake, Switzerland) during the Late Bronze Age (HaB)

J. Deák, F. Langenegger and S. Wüthrich

Office du patrimoine et de l'archéologie Neuchâtel, Section archéologie, Switzerland

J. Deák <a href="https://orcid.org/0000-0001-9802-9394">https://orcid.org/0000-0001-9802-9394</a>

Corresponding author: Judit Deák, judit.deak@ne.ch

Several bays located on the north-western shores of Neuchâtel Lake (Neuchâtel canton, Switzerland) were intensively occupied during the Late Bronze Age (HaB, corresponding to 1060-850 BC). The dendroarchaeological data of the two bays, Bevaix and Cortaillod, were confronted with evidence stemming from the terrestrial sites and archaeopedological study, in order to get insight into the interaction between settlement dynamics, land use, and handling environmental challenges. Although these bays were occupied almost continuously between 1060-1050 and 850 BC, archaeological data reveal that in the hinterland, behind the bays, only few structures attributed to the HaB period are documented. This absence seems to be related to occupational dynamics. The exhaustive study of the piles of the palafittic villages indicates that shoreward colonisation of the lake was carefully planned. The synchronous expansion of satellite villages in two bays has been interpreted as an indication of recurrent interaction between their populations. Moreover, the oak piles, mostly used for the construction of houses, suggest that forest resources exploited by inhabitants of the two bays were considerably different. These data correspond well with the agronomic and forestry potentials of the hinterland as it is reconstructed by applying the principles of land evaluation. This investigation showed that a large part of the soilscape was too humid or too clayey both for cereal production and optimal oak growth. Significant differences of agricultural and forestry suitability of soils in the vicinity of the two bays was revealed as well. To conclude, the superposition of data permitted us to unravel new understandings of the occupation dynamics and management strategies of the environmental challenges faced by the Late Bronze Age population in the studied region.

**Keywords**: Neuchâtel Lake, bays of Bevaix and Cortaillod, Bevaix Plateau, Areuse delta, Late Bronze Age HaB, lake-dwellings, hinterland, village organisation, terrestrial settlements, dendrochronology, archaeopedology, land evaluation, forest resources, agronomic potentials of soils

Abstract of talks

Pioneers in a tidal landscape: tracking down the Roman colonisation of the Zwin area D. Verwerft<sup>1</sup>,

<sup>1</sup> Raakvlak, Archaeology, Monuments and Landscapes of Bruges and Hinterland, Belgium

**Corresponding author:** Dieter Verwerft, <u>dieter.verwerft@brugge.be</u>

Keywords: Roman archaeology, coastal plain of Flanders, terp, soil science, micromorphology

### 25 years of urban geoarchaeology in Belgium

Y. Devos<sup>1, 2</sup>, C. Nicosia<sup>3</sup> and B. Wouters<sup>2,4,5</sup>

- <sup>1</sup>Centre de Recherche en Archéologie et Patrimoine, Université Libre de Bruxelles
- <sup>2</sup> Vrije Universiteit Brussel
- <sup>3</sup> Dipartimento dei Beni Culturali, Università di Padova
- <sup>4</sup> Centre for Urban network Evolutions (UrbNet), Aarhus University
- <sup>5</sup> FWO, Research Foundation Flanders

Y. Devos: <a href="https://orcid.org/0000-0002-5315-1916">https://orcid.org/0000-0002-5315-1916</a>


Corresponding author: Yannick Devos, <a href="mailto:yadevos@ulb.ac.be">yadevos@ulb.ac.be</a>

Urban geoarchaeology concerns the application of earth science methods and concepts (geomorphology, geology, pedology, soil chemistry, physics and mineralogy) to archaeological research in urban contexts. Whereas UK, France and Italy have longstanding traditions, in Belgium, pioneering studies date only back to the 1990's. Since then, the number of geoarchaeological interventions increased significantly and the discipline experienced some important developments (Devos et al., in press). Present contribution intends to discuss some of the main current topics and challenges of the discipline, including site stratigraphy and Dark Earth, reconstruction of the physical (geomorphological) environment, ancient soil pollution and the impact of urbanisation on soils.

Keywords: urban archaeology, urban soils, pollution, urban stratigraphy

#### Reference

Devos, Y., Nicosia, C. & Wouters, B., in press. Urban geoarchaeology in Belgium: Experiences and innovations. *Geoarchaeology*. DOI: 10.1002/gea.21755



Photos: Roger Langohr

# Soil and archaeological groundworks for landscape development projects of the Flemish Land Agency

C. Ampe and K. Gheysen

Vlaamse Landmaatschappij, regio West, Belgium

Corresponding author: Carole Ampe, <a href="mailto:carole.ampe@vlm.be">carole.ampe@vlm.be</a>

This paper describes the preliminary soil and archaeological research carried out by the Flemish Land Agency, to achieve a well substantiated project design. At the circular structure of Ver-Assebroek (Bruges), the site of a former medieval castle, a landscape development project aims to increase the visibility of the structure while respecting the soil values and archaeological structures on the site.

**Keywords:** circular structure, peat, limnic material, land development project

## Drift sand-Podzol hydrosequences in the Mol-Dessel area, NE Belgium K. Beerten

Engineered and Geosystems Analysis, Belgian Nuclear Research Centre, 2400 Mol, Belgium

Corresponding author: Koen Beerten, koen.beerten@sckcen.be

This paper explores the concept of drift sand-Podzol hydrosequences, based on recent observations (exposures and hand augerings) at a small interfluve in the Mol-Dessel area, NE Belgium. It shows that drift sand characteristics and the soil horizon morphology of the buried Podzols covary in a slightly undulating landscape, according to their vertical position with respect to an assumed palaeogroundwater table. Notwithstanding the fact that several issues still need to be resolved, the investigated sequences have great potential as a palaeohydrological archive.

**Keywords:** soil horizon morphology, Podzol, drift sand facies, palaeohydrology, groundwater table, Holocene

# Early Middle Age soils and sediments formation in artificialised environment: new evidence from micromorphology

Q. Borderie

Service de l'archéologie du Conseil départemental d'Eure-et-Loir, CNRS – UMR 7041 ArScAn, équipe « Archéologies environnementales ».

http://orcid.org/0000-0002-2199-4038


Corresponding author: Quentin Borderie, quentinborderie@yahoo.fr

In artificialised environment the soils and stratifications are the result of hundreds years of formation processes strongly dependent on human activities. In northern France, early Middle Age occupation layers were mainly studied by the analysis of Dark Earth (Borderie et al. 2014, Nicosia et al. 2013), less often were made studies on micro-stratified indoor remains (Gebhardt and Langhor 1999). Here are presented results acquired from 15 years of study focused on floors, filling of pit houses, and artisanal features. They show that artificial surfaces can be made by hardened manufactured mineral layers or directly by the geological substratum. The surfaces are then covered by trampled refuse material and show a continuous process of accumulation and maintenance layers. Erosion or deformation of the surface are often noticed. The maintenance of the surface is characterised by inputs of ash and mineral layers. Thin layers of plants mats can be preserved in the shape of decayed wood, grass or even articulated phytoliths (Borderie et al. 2019). In big pit houses, the organisation of activities within the building can be precise by floors formation processes. The smaller ones can show a more complex history of use, a thick accumulation of floors, phytoliths mats and excrements (Borderie 2019). The study of refuse produce in artisanal pits give information on the type of fuel used (grass, dung) and even the multiple use of the oven, such as cooking into pottery dedicated oven. The comparison of contemporaneous indoor and outdoor contexts show that different refuse is discarded inside and outside a building. Finally, the study of elites settlement (9<sup>th</sup>-11<sup>th</sup> castra) shows that agricultural activities are taking place within those centre of power, such as crop processing or goat/sheep housing (Borderie et al. 2019).

Keywords: micromorphology, floors, dark earth, early Middle Ages, phytolith, town, pit house, castle

#### References

- Borderie, Q., 2019. *Toury (Loiret), analyse géoarchéologique, micromorphologie*. Service de l'archéologie du Conseil départemental d'Eure-et-Loir, Chartres. Unpublished report. 23 pp.
- Borderie, Q., Ball, T.B., Banerjea, Y.R., Bizri, M., Lejault, C., Save, S., Vaughan-Williams, A., 2018. Early Middle Ages houses of Gien (France) from the inside: geoarchaeology and archaeobotany of 9th-11th c. floors. Environ. Archaeol. 1–19.
- Borderie, Q., Devos, Y., Nicosia, C., Cammas, C., Macphail, R.I., 2014. Dark Earth in the geoarchaeological approach to urban contexts, in: *French Geoarchaeology in the 21th Century* (Ed. N. Carcaud, G. Arnaud-Fassetta), 245–255. CNRS, Paris.
- Gebhardt, A., Langohr, R., 1999. Micromorphological study of construction materials and living floors in the Medieval Motte of Werken (West-Flandres, Belgium). *Geoarchaeology* 14, 595–620.
- Nicosia, C., Devos, Y., Borderie, Q., 2013. The contribution of geosciences to the study of European Dark Earths: a review. *Post Classical Archaeology* 3, 145–170.



## The role of soils in the management of the archaeological heritage of Wallonia O. Collette

Agence wallonne du Patrimoine, Namur, Belgique

Corresponding author: Olivier Colette, Olivier.collette@awap.be

In Wallonia, the Walloon Heritage Agency (AWaP) aims in particular to manage the buried archaeological heritage. In practice, it is involved in preventive excavation operations to discover, preserve and enhance the vestiges of the past. The archaeologists in charge of these operations are assisted by a scientific and technical team in the preparation of preliminary files, during the field intervention phases as well as during studies and valorization of their research. The place of the sciences of the earth whose pedology is predominant there. The Walloon examples where the recording of the past is clearly recorded in soils are numerous and varied. In some cases soil science remains the only one able to identify traces of the past.

The poster presents various aspects of the interventions in which geo-pedology participates in the management of the archaeological heritage of Wallonia and various case examples.

# Facing complexity: an interdisciplinary study of a medieval pre-urban Dark Earth from the centre of Aalst (Belgium)

Y. Devos<sup>12</sup>, K. De Groote<sup>3</sup>, J. Moens<sup>4</sup> and L. Vrydaghs<sup>5</sup>

- <sup>1</sup> Centre de Recherches en Archéologie et Patrimoine, Université Libre de Bruxelles, Belgium
- <sup>2</sup> Vrije Universiteit Brussel, Belgium
- <sup>3</sup> Flanders Heritage Agency, Belgium
- <sup>4</sup> Flanders Heritage Agency, Belgium
- <sup>5</sup> Centre de Recherches en Archéologie et Patrimoine, Université Libre de Bruxelles, Belgium
- T. Devos: https://orcid.org/0000-0002-5315-1916

Corresponding author: Yannick Devos, <a href="mailto:yadevos@ulb.ac.be">yadevos@ulb.ac.be</a>

The ubiquitous urban Dark Earths composes a main challenge for urban archaeologists. Due to their homogeneous character they cannot be readily understood based on field data alone. Geoarchaeology (field study and micromorphology) has shown to be particularly well suited to tackle these layers, and to reveal their complex formation histories and the human activities and natural events involved. During the excavations of the site of Sint-Jozefs college in the centre of Aalst (Belgium) a thick dark earth was discovered underneath the remains of the rampart of the 11th century town wall. An interdisciplinary study, involving archaeology, geoarchaeology and phytolith analysis has been performed. It demonstrates that the Dark Earth layer has a long formation history involving pasture and crop growing, intimately mixed with soil processes such as bioturbation and colluviation. The identified activities confirm the rather rural character of the area until the 11<sup>th</sup> century AD.

Keywords: urban geoarchaeology, soil micromorphology, phytoliths

# Apports de la micromorphologie des sols à l'interprétation de trois séquences sédimentaires lorraines bien datées

A. Gebhardt<sup>1</sup>, M. Georges-Leroy<sup>2</sup>, P. Rohmer<sup>3</sup> and B. Triboulot<sup>4</sup> Poster présenté aux 10èmes Journées d'Etude des Sols, Strasbourg, 11-15/5/08.

Corresponding author: Anne Gebhardt, <a href="mailto:anne.gebhardt-even@inrap.fr">anne.gebhardt-even@inrap.fr</a>

This study of three buried and well dated pedo-sedimentary sequences from Lorraine helps to better understand the impact of ancient agro-pastoral activities on the soils. It also points out soil micromorphology concern for understanding passed interactions between Man and his natural environment. Erosion seems to occur earlier on the sandstony vosges mountains slopes (Varrinchatel, late Iron age) than on the marl substrate from the *plateau lorrain* (Imling, early Roman), but is, in both cases, due to deforestation and soil exposure for cultivation. In the Forêt de Haye (Roman time), the soil buried under the stone heap, removed from the cultivated area, seems less eroded. The terraces formation and the use of organic manuring probably helped to stabilized the soil in an already controlled landscape.

Keywords: erosion, Iron Age, pedology, soil micromorphology, Lorraine, France

#### Reference

Gebhardt A., Georges-Leroy M., Rohmer P., Triboulot B., 2009. Apport de la micromorphologie des sols à l'interprétation de trois séquences sédimentaires lorraines bien datée. *Archives pédologiques : pédoarchéologie et dynamique des paysages*. Actes des 10èmes Journées d'Etude des Sols, Strasbourg, 11-15/5/08 session 1, 39-40.

<sup>&</sup>lt;sup>1</sup> LIVE UMR 7362, CNRS-Université de Strasbourg, France, INRAP

<sup>&</sup>lt;sup>2</sup> SRA Lorraine, UMR6249 Chrono-environnement

<sup>&</sup>lt;sup>3</sup> INRAP

<sup>&</sup>lt;sup>4</sup> SRA Ile de France, UMR 7044 étude des civilisations de l'Antiquité, Archéo Vosges



### APPORTS DE LA MICROMORPHOLOGIE DES SOLS A L'ETUDE DE TROIS SEQUENCES PEDO-SEDIMENTAIRES LORRAINES fossilisées sous des structures archéologiques bien datées

institut national de recherches archéologiques préventives **ARCHEO** 

VOSGES

Anne GEBHARDT<sup>1,2,3</sup>, Muriel GEORGES-LEROY <sup>4,5</sup>, P. ROHMER<sup>2</sup>, B. TRIBOULOT <sup>6,7,3</sup>

1.ERL7230 LIVE/Strasbourg; 2.INRAP GE; 3.ARCHEO VOSGES; 4.SRA Lorraine; 5.UMR 6249 Chrono-enviror iement : 6.SRA Île de France : 7.UMR 7044 Etude des Civilisations de l'Antiquité (anne.gebhardt-even@inrap.fr)



Les recherches pédo-sédimentaires effectuées sur une trentaine de sites archéologiques lorrains montrent que les paléosols complets et peu anthropisés, préservés sous des structures bien datées, sont rares. Ces premiers travaux démontrent que l'érosion des sols, qui semble débuter très tôt (dès l'Age du Bronze ?), se généralise largement durant l'Age du Fer en Lorraine. Dans la majorité des cas, les sols érodés se retrouvent accumulés en fond de vallons ou piégés dans des dépressions à mi-pente. L'analyse de trois séquences pédo-sédimentaires a permis de mettre en évidence les actions anthropiques sur le paysage et les sols au cours de l'Age du Fer : Forêt de Haye (Nancy - 54), Imling (Sarrebourg - 57), Varrinchâtel (Saint-Dié-des-Vosges - 88)

#### Un paléosol enfoui sous un pierrier, en limite du parcellaire romain


Implantée dans une boucle de la Moselle entre Nancy et Toul, la Forêt de Haye, est limitée à l'est par la Côte Bajocienne surplombant la vallée de la Meurthe et sa confluence avec la Moselle. 12 000 ha de forêts domaniales et communales ont fossilisé environ 8000ha de vestiges viaires, d'habitats et de structures agraires attribuées au 1<sup>er</sup> siècle ap. J.-C. A ces vastes pierriers de quelques dizaines de cm de large mais qui peuvent s'étaler sur plusieurs centaines de mètres, délimitant des parcelles, des enclos ou encore des chemins, sont associés à des tas de pierres circulaires plus petits qui ont localement préservé le paléosol.














L'étude micromorphologique met donc en évidence une ouverture du milieu (déboisement, mise à nu du sol) et des apports anthropiques (a

#### Une forte érosion figée sous une villa romaine

A Imling, au lieu dit 'Les Pavots', la présence humaine se caractérise par une villa gallocle ap. J.-C. La fouille a aussi permis la mise au jour de bâtiments annexes situés dans la cour de la villa, de fossés de drainage et d'un aigayoir, bassin de nettoyage des sabots des bêtes de trait ap



#### Dégradation forestière et érosion avant enfouissement sous le second rempart gaulois.

Le site de hauteur de « Varrinchâtel » (Saint-Benoît-la-Chipotte, 88), cerné par deux enceintes talutées, est le plus ancien habitat celtique fortifié connu dans le département des Vosges. A une trentaine de mètres en contrebas du sommet gréseux, une petite carrière moderne laisse apparaître une séquence pédosédimentaire scellée sous une enceinte secondaire datée du Veme s. av. Jésus-Christ.



L'étude micromorphologique met en évidence trois phases d'évolution dans l'évolution du paysage

Ces trois exemples montrent combien les sols lorrains ont été influencés par les activités humaines depuis au moins 2500ans, mais que ces perturbations ne semblent pas affecter également tous les secteurs.

Sur les pentes des montagnes vosgiennes gréseuses et les collines marneuses d'Imling, l'érosion est précoce et les formations pédologiques sont fortement affectées par les activités humaines. Cette érosion peut être liée à une déforestation rapide et une mise en culture intense.

Sur le plateau de la Forêt de Haye, par contre, le sol étudié est anthropisé, mais moins fortement affecté par l'érosion car sans doute rapidement enfoui sous le pierrier. De plus, il semble que des amendements organiques et le parcellaire plus ou moins terrassé ont participé à une stabilisation des sols et la mise en place d'un paysage maîtrisé que la forêt actuelle a fini par figer.

# Impact anthropique anciens sur les sols forestiers. Quelques études de cas en contexte archéologique et expérimental

A. Gebhardt

Poster présenté au colloque <u>La mémoire des forêts</u> : <u>Forêt, archéologie et environnement</u> à INRA Nancy, les 14-16 déc 2004.

Université de Strasbourg, CNRS, LIVE UMR 7362, France Université de Lorraine, CNRS, LIEC UMR 7360, France INRAP Grand Est, France

Corresponding author: Anne Gebhardt, anne.gebhardt-even@inrap.fr

Imprinted with numerous traces of historic anthropogenic occupation, our modern forests are in fact not so natural if we take time to look at them closely. Over time, the history of these forests has been punctuated by phases of deforestation and reforestation which has caused significant changes in the substrate at different scales from the soil microstructure up to the local landform scale. Once forest is re-established, and where a protective forest cover is retained, evidence of these earlier changes is preserved up to the present day. Although forested environments are often considered stable, they are still fragile. A range of forest and activities (e.g, cattle grazing, charcoal making, and timber getting) will result in localized, but very real, erosion that we need to take into account in reconstructing the history of forest and woodland landscapes and their evolution.

**Keywords**: archaeology, pedology, experimental analogue, forest, soil micromorphology, France, Germany

#### Reference

Gebhardt A., 2007.Impact anthropique anciens sur les sols forestiers. Quelques études de cas en contexte archéologique et expérimental. *La mémoire des forêts, Forêt, archéologie et environnement,* INRA Nancy, 211-218 (https://hal.archives-ouvertes.fr/hal-02064272)



### IMPACTS ANTHROPIQUES ANCIENS SUR LES SOLS FORESTIERS Quelques études de cas en contexte archéologique et expérimental



A. GEBHARDT

INRAP GE-Nord, UMR 6566 CNRS, Univ. Rennes 1, Anne Gebhardt@univ-rennes1 fr

Mots clefs: Archéologie, Pédologie, Forêt, Micromorphologie des sols, France,



Marquées par de nombreuses traces d'occupations humaines anciennes, nos forêts actuelles n'apparaîssent finalement pas si naturelles à qui sait les regarder de près. Outre un grand nombre de structures d'habitats anciens attestant de l'ouverture passée du milieu, on peut y observer de nombreuses traces d'exploitation forestière ancienne.

Plus qu'un travail exhaustif, ce poster propose quelques pistes de réflexion à travers l'étude de perturbations d'origine anthropique du milieu forestier, effectuées au cours de 20 années de recherches archéopédologiques sur les paysages du Nord de la France et des régions limitrophes.

Des chemins creux ont été étudiés au Grand Hachu (Contrexéville) et à Mandray (Vosges). Leur grand nombre en parallèle, leur orientation suivant la pente, et l'absence de carrières plaident en faveur de chemins d'exploitation forestière de type débardage.





cture très ouverte et d'horizo

Le mode d'utilisation des chemins de vidange souligne leur rôle dans le transport des sédiments au sein d'un milieu forestier considéré comme stable par ailleurs.





En 1995, à l'Ecomusée de Haute Alsace (Haut Rhin) les différentes étapes de la fabrication du charbon de bois ont pu être suivies pour en étudier l'impact sur la microstructure d'un sol forestier alluvial de l'III, à priori jamais cultivé. Ce travail a permis de mieux comprendre l'étude de charbonnières anciennes comme celles de la Forêt de Paimpont en Bretagne.



essentielle pour la réussite de la carbonisation. Ainsi, la recolonisation de la

végétation est faible sur les







En 1985, une expérimentation de labour à l'araire néolithique à été menée sur sol limono-læssique dans la hêtraie/charmaie de

Hambacher Forst, par J. Meurers Balke et son équipe (Université de Cologne, Allemagne), afin d'étudier au sol les traces aratoires. Huit séries de 4 labours croisés ont été effectuées pendant 1 an sur une parcelle préalablement défrichée et débarrassée des feuilles.



Au Wasserwald (Bas-Rhin), dans la forêt des Vosges gréseuses du nord, le village gallo-romain dit «des hauteurs » fouillé par F. Petry en 1985, présente bâtiments et chemins encore bien visibles. Y sont associés des tas d'épierrement, indices probable d'agriculture.







Au village médiéval de Lann Gouh en Melrand (Morbihan), deux 'cochons de Bayeux' ont été parqués dans une zone de taillis clairsemés. Après deux semaines, l'état du sol soulignait le rôle érosif du sur-pâturage porcin sur un sol forestier. Un horizon colluvionné est apparu en aval de la parcelle.







# Approche interdisciplinaire d'un atelier minéralurgique du XV<sup>e</sup>s à Sainte-Marie aux-Mines (Haut-Rhin, France)

A. Gebhardt<sup>123</sup>, E. Camizuli<sup>45</sup>, J. Gauthier<sup>5</sup>, A. Poszwa<sup>1</sup>, D. Bartier<sup>6</sup>, C. Guilleux<sup>1</sup> and P. Fluck<sup>4</sup> Poster présenté aux Rencontres Géosciences- Archéologie, Strasbourg, mai 2019.

Corresponding author: Anne Gebhardt, anne.gebhardt-even@inrap.fr

The mineral processing site of *Berg Armuth* (Alsace, France, XV<sup>e</sup> s. AD) brought to light finely layered washed residue stored in structures related to galena and grey brass exploitation. Through a multidisciplinary study between geosciences and archaeology, we try to understand the sedimentary processes and taphonomy of those metallic residues accumulated in storage basins.

Micromorphological analysis confirmed the cyclical organisation of the deposits revealing microsedimentary features related to functioning and interruption phases of the basin. But the rhytmicity is still to be defined. Core-scanner XRF analysis, done on the corresponding consolidated blocks, allowed us to follow the stratigraphical evolution of the relative quantities in lead (Pb), in the same level identified by the micromorphological analysis. MEB cartography pointed out alternation between silicates and sulfides, but can also inform on the decantation phases and the form of the grains. Beside X-ray diffraction, which provided mineralogical informations, geochemical analysis help to understand the chemical behaviour of elements likely to be present in the environment: total content (major and traces) and content of elements mobilizable by erosion (Cd, Cu, Ni, Pb, et Zn).

**Keywords:** ore mineral processing workshop, sedimentation dynamic, soil micromorphology, geochemistry, Sainte Marie aux Mines France

(https://hal.archives-ouvertes.fr/hal-02265799v1)

<sup>&</sup>lt;sup>1</sup>LIEC UMR 7360, CNRS-Université de Lorraine, Nancy, France

<sup>&</sup>lt;sup>2</sup> LIVE UMR 7362, CNRS-Université de Strasbourg, France

<sup>&</sup>lt;sup>3</sup> INRAP

<sup>&</sup>lt;sup>4</sup> CRESAT EA 3436, Université de Haute-Alsace, Mulhouse, France

<sup>&</sup>lt;sup>5</sup> Chrono-environnement UMR 6249, CNRS-Université de Franche-Comté, Besançon, France

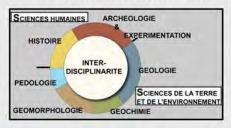
<sup>&</sup>lt;sup>6</sup> CREGU, Georessources, CNRS-Université de Lorraine, Nancy, France

### APPROCHE INTERDISCIPLINAIRE D'UN ATELIER MINERALURGIQUE VOSGIEN DU XV°s. (SAINTE-MARIE-AUX-MINES, HAUT-RHIN, FRANCE).

Le site minéralurgique Berg Armuth (Alsace, France, XV. s. A.D.) a livré des structures de stockage de résidus de lavage finement lités, en lien avec l'exploitation de la galène et des cuivres gris.



Une étude interdisciplinaire, à différentes échelles, entre géosciences et archéologie, y est menée pour mieux comprendre les processus de sédimentation et la taphonomie des résidus minéralurgiques accumulés dans un bassin lavage.





#### 1. TERRAIN: a. Contexte

géologique, géomorphologique, pédologique. archéologique.





b. Description stratigraphique, pédo-sédimentaire c. Prélèvements

en vrac, en blocs orientés, carottes.

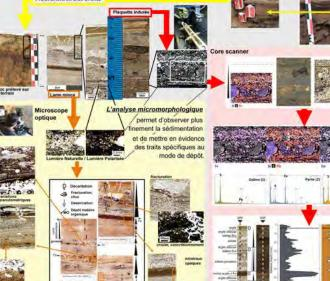


la nature des phases et la forme des grains.

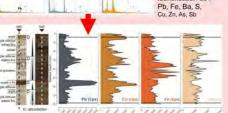
identification de

#### 2. LABORATOIRE:

Micromorphologie Géochimie MEB XRF Core Scanner XRF portable (NITON) DRX







XRF Core Scanner Mesure en co onde, 30s tous les 500um, fenêtre de 2mm/50um entaire relative

### Diffraction des Rayons X (DRX) Cortège minéralogique classique :

- Argiles (Sr
- Feldspaths (Onto
- Hématite, Anatase

LBa1 18a2 LBa3

Apparition de carbonate de Pb (PbCO, cérusite) dans LBa2 et LBA3

AND LOUISING

## XRF portable (NITON) Ordre de grand des concentrations dans les sédiments

me/ks	Cu	Zn	Ni	Sb	Pb
Min	528	221	269	71	10 049
Max	1095	476	543	101	42 620

#### MEB et Core Scanner :

Identifient différents cycles en fonction de l'échelle d'étude et les met en relation avec la chimie des sédiments comme l'alternance d'éléments en lien avec leur densité : niveaux argileux riches en plomb (la galène se broie facilement) niveaux sableux riches en silice.

#### Analyses minéralogiques et géochimiques :

Identifient la nature des sédiments de lavage et donnent les teneurs totales (majeurs et traces) en éléments potentiellement mobilisables par les eaux.

#### Nos études permettent :

- 1. d'affiner l'observation des processus de sédimentation et mettent en lumière une certaine rythmicité dans le travail du minerai (rythmicité qu'il reste à expliquer).
  - 2. de préciser la qualité de ces matériaux archéologiques et d'estimer l'influence de ces résidus sur l'environnement actuel.

Anne Gebhardt<sup>1, 2, 3</sup>, Estelle Camizuli<sup>4, 5</sup>, Joseph Gauthier<sup>4, 5</sup>, Anne Poszwa<sup>2</sup>, Danièle Bartier<sup>6</sup>, Camille Guilleux<sup>2</sup>, Pierre Fluck<sup>4</sup> LIVE UMR 7362, CNRS-Université de Strasbourg ; LIEC UMR 7360, CNRS-Université de Lorraine, Nancy ; l'NRAP ; CRESAT EA 3436, Université de Haute-Alsace, Mulhouse 'Chrono-Environnement UMR 6249, CNRS-Université de Franche-Comté, Besançon ; "CREGU, Géoressources, CNRS-Université de Lorraine, Nancy."





Analyse micromorphologique

Affine et précise la cyclicité observée sur le terrain

(alternance de dépôts grossiers et plus fins,

accumulations micro-organiques).

Révèle des figures micro-sédimentaires de courants,

érosion, figures de charge, dessiccation,

liées au fonctionnement du bassin.



















## Assèchement et dégradation des sols durant le Subatlantique : un niveau repère antique dans le Grand Est ?

A. Gebhardt<sup>123</sup>, A. Champougny<sup>1</sup> and P. Wuscher<sup>1</sup> Poster présenté au GMPCA de Rennes, avril 2017.

Corresponding author: Anne Gebhardt, anne.gebhardt-even@inrap.fr

In north-eastern France, minor-range polygonal networks with finger-like structures or digitations are frequently observed during archaeological fieldworks and were commonly interpreted as small periglacial networks of frost cracks. From the study of four archeological sites, this type of minor network is developed in a sediment of an age constrained between the end of the Iron Age and Early Middle Age, and the periglacial origin systematically given is questioned. The origin of such polygonal digitations in Late Holocene soils is related to a network of desiccation cracks developed under hydric stress and drying- out of water-saturated clay-loamy sediments. The origins of this well marked regional desiccation of soils seem both anthropogenic and climatic.

Keywords: soil desiccation, soil marker, Antic period, North eastern France, France

#### Reference

Gebhardt A., Champougny A., Wuscher P., 2018. Assèchement et dégradation des sols durant le Subatlantique : un niveau repère antique dans l'Est de la France, *Archéosciences*, 42-2, 77-84 (https://hal.archives-ouvertes.fr/hal-02073987)

<sup>&</sup>lt;sup>1</sup> Université de Strasbourg, CNRS, LIVE UMR 7362, France

<sup>&</sup>lt;sup>2</sup> Université de Lorraine, CNRS, LIEC UMR 7360, France

<sup>&</sup>lt;sup>3</sup> INRAP Grand Est, France



### ASSECHEMENT ET DEGRADATION DES SOLS DURANT LE SUBATLANTIQUE


GEBHARDT Anne<sup>1,2</sup>, Champougny Anaïs<sup>1,2</sup>, Wüscher Patrice<sup>1,2</sup>
<sup>1</sup>UMR 7362, LIVE, Univ. de Strasbourg ; <sup>2</sup>INRAP ; <sup>3</sup>Archéologie Alsace

Alsace Archéologie

Dans le Grand Est, lors de travaux de diagnostic archéologique, il est fréquent d'observer un réseau pseudo-polygonal de faible amplitude, longtemps interprété comme des petites fentes de gel périglaciaires.











### Un premier calage chronologique...

En 2009, sur la fouille du site de Bouxière-sous-Froidemont (Meurthe-et-Moselle), situé en bordure d'un petit vallon, ces traces impactent le sommet d'une séquence sédimentaire colluviale d'environ 1m de puissance, calée par le matériel archéologique entre l'Age du Fer et l'Antiquité romaine...



#### Les fentes de dessiccation

Forme pseudo-polygonale de faible diamètre, remplissage limoneux blanchâtre, éléments organiques, masse appauvri en fer et argile, traversent des fragments d'horizon 'BT' remaniés.

Prennent forme à la surface du niveau gallo-romain fouillé, et traversent les forma-tions protohistoriques sous jacentes.

### ...entre fin de l' Age du Fer et Mérovingien

Depuis, une attention particulière à été portée à ce type de figure pédologique et d'autres sites (Marspich; Bernolsheim) ont permis d'affiner le calage chronologique de cet événement, qui semble pour l'instant, antérieur à l'époque mérovingienne.





#### Un gros stress hydrique

Le développement de telles fentes dans le sol est le résultat d'un stress hydrique au sein de sédiments argilo-limoneux. Ce stress n'est pas uniquement attribué au gel, mais peut-être lié à déficit en eau au cours une saison chaude et sèche.



Or, ce petit réseau réticulé est généralement observé en bas de versant bordant un milieu humide.

#### Impact du Petit Optimum Romain ...

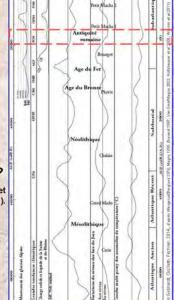
Au début de l'Antiquité, le recul des glaciers alpins, la faible charge des eaux du Rhône et de la Saône, la baisse du niveau des lacs jurassiens attestent une période climatique plus clémente (POR).

#### ...ou drainage des fonds de vallée au début de l'Antiquité ?

Mais à cette époque plus clémente, dans l'est, on voit l'installation de nombreuses infrastructures et occupations romaines des zones basses (Lesmesnils/Bouxière, Damblain, Coussey, Haut Clocher...).

#### Deux hypothèses non exclusives!

Ces premières conclusions élaborées à partir d'observations de terrain sur divers diagnostics et fouilles archéologiques préventives demandent encore à être affinées par des calages chronologiques. Mais on semble déjà s'orienter, dans le Grand Est, vers la reconnaissance



Scichamp (Meurike et Musel

d'un NIVEAU REPERE du DEBUT de l'ANTIQUITE!

#### Traces de roulage ou de labour ? Le diagnostic micromorphologique

A. Gebhardt<sup>1</sup> and R. Langohr<sup>2</sup> Poster présenté au GMPCA de Caen, avril 2013.

Corresponding author: Anne Gebhardt, anne.gebhardt-even@inrap.fr

Field observations on the many effects of wheeled traffic and ploughing noted during geoarchaeological site investigations in Belgium and France permitted the authors to identify three main characteristics differentiating these phenomena. 1: ploughing produces a better aerated soil microstructure while compression characterized the effects of heavy wheeled traffic; 2: redoximorphic mottling is more common in the compressed soils of wheel tracks; 3: anthropogenic artefacts transported along with farmyard manure occur more often in ploughed soils than in the trackways themselves. These broad differences should be evident in soil thin section studies, further aiding the differentiation of trackway deposits from ploughed soils.

Keywords: carriage track, plough mark, soil micromorphology, pedology, France, Belgium

#### Reference

Gebhardt A. et Langohr R., 2015. Traces de roulage ou de labour? Le diagnostic micromorphologique, *Archéosciences*, 39, 31-38. (https://hal.archives-ouvertes.fr/hal-02005122)

<sup>&</sup>lt;sup>1</sup> Université de Strasbourg, CNRS, LIVE UMR 7362, France Université de Lorraine, CNRS, LIEC UMR 7360, France INRAP Grand Est, France

<sup>&</sup>lt;sup>2</sup> Laboratory of Soil Science, University of Ghent, Belgium
Association for Diffusion of Sciences, (ASDIS), non-profit Association, Brussels, Belgium



### TRACES DE ROULAGE OU DE LABOUR ?

### Le diagnostic micromorphologique

A. GEBHARDT1 et R. LANGOHR2

\*UMR 7362 LIVE, Univ.de Strasbourg; INRAP GE, anne.gebhardt-even@inrap.fr \*Laboratoire des sols, Univ. Gand (Be); ASDIS, roger.langohr@skynet.be



Le décapage archéologique en plan fait parfois apparaître des traces linéaires qu'il est souvent difficile de déterminer par de simples critères de terrain. De plus, en lame mince, la simple reconnaissance de revêtements argileux poussiéreux caractéristiques d'une mise à nu du sol reste insuffisante.

#### Les effets du labour

Les traces de labour apparaissent souvent ondulantes. On y observe aussi souvent des formes de reprise du sillon, après un dérapage du soc.













A l'araire ou la houe, le travail du sol se fait plutôt sous condition sèche ou légèrement humide. Il provoque l'émiettement du sédiment, avec variation de la taille et de la forme des agrégats en fonction de l'outil employé et du type de sol.





La charrue retourne de grosses mottes générant de gros agrégats anguleux, avec certaines parois lissées parfois visibles sur le terrain.









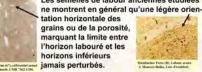
glissement du soc, mais que la faune peut aisément perforer.

Petits fragments de tessons (T), charbons (C) et os (O), roulés sont abondants dans les parcelles régulièrement amendées par du fumier de ferme.

Un léger tassement est signalé par Duhamel de Monceau (186mes), qui fait mention d'un niveau de compaction favorisant le



Les semelles de labour anciennes étudiées



#### Les effets du roulage

Phénomènes de surface, les traces de roulage sont caractérisées une par orientation linéaire avec de possibles recoupements et un fort tassement, vers le bas et latéralement, qui remanie les horizons de surface sous la forme d'involutions plus ou moins bien marquées. Les traces sont parfois associées à des empreintes de sabots ou accompagnées de fers d'animaux tractant.





Des caractères d'humidité temporaire, voire de saturation en eau, sont révélés par l'abondance de petites concrétions d'oxyde de Fer/Manganèse (C) et des fentes de dessiccation (D) dans les accumulations d'argile.













Cette étude comparative sur le terrain et au microscope, de quelques exemples archéologiques ou expérimentaux,

> montre que la reconnaissance de critères diagnostics micromorphologiques et macroscopiques, rend possible la distinction entre roulage et labour.





### Palaeosoils as indicators of local palaeoenvironmental changes. Mosaics from the Hungarian loess studies

E. Horváth<sup>1</sup>, Á. Novothny<sup>1</sup>, G. Barta<sup>1</sup>, D. Csonka<sup>1</sup>, T. Végh<sup>1</sup> and B. Bradák<sup>2</sup>

 É. Horváth
 https://orcid.org/0000-0002-0197-4152

 Á. Novothny
 https://orcid.org/0000-0003-3513-0406

 G. Barta
 https://orcid.org/0000-0002-5460-1085

 D. Csonka
 https://orcid.org/0000-0002-2318-6720

**Corresponding author**: Erzsebet Horváth: <u>erzsebet.horvath@ttk.elte.hu</u>

The loess palaeosoils are known for their palaeoclimatic significance and have also been used for regional stratigraphic correlations. In this paper, three important loess section sites were studied in the frame of an interdisciplinary approach. The soil-sedimentary sequences presented here cover the timespan between the MIS9 and MIS3. Basaharc is one of the key loess sections of the European loess belt. New sections allow for the description of so far unknown facies of the famous Basaharc Double (BD) and Basarharc Lower (BA) palaeosoils. Moreover, they indicate so far unknown sudden environmental changes during the development of the Upper Mende (MF) palaeosoil.

The seven analysed sections of Verőce brickyard allowed the characterisation of the Last Interglacial palaeosoil in various landscape positions.

The detailed investigations of the loess-palaeosol series at Hévízgyörk suggest hiatuses which may have been hidden by a well-developed palaeosol complex formed over multiple interglacial periods during the Late Middle Pleistocene.

This research allows us to complement former knowledge by applying newly available research methods, to obtain new chronological data, and to highlight that soil characteristics of loess palaeosoils are not only influenced by climatic parameters, but also by geomorphological settings.

**Keywords**: loess-palaeosol sequences, climate changes, paleoenvironmental reconstruction, Hungary, Basaharc, Hévízgyörk, Verőce

<sup>&</sup>lt;sup>1</sup> ELTE, Eötvös Loránd University, Institute of Geography and Earth Sciences, Department of Physical Geography, Budapest, Hungary

<sup>&</sup>lt;sup>2</sup> Paleomagnetic Laboratory, Department of Physics, Burgos University, Burgos, Spain

### Can we learn more about vanished Neolithic loess soil monuments based on the depth of decalcification?

J. H. Mikkelsen<sup>1</sup>, A. Verbrugge<sup>2</sup>, E. Verbeke<sup>2</sup>, J. De Kempeneer<sup>2</sup>, B. Cherretté<sup>2</sup>, M. Benallou<sup>3</sup> and S. Milis<sup>4</sup>

Corresponding author: Jari Hinsch Mikkelsen, jari.mikkelsen@brugge.be

In the outskirts of the city of Ninove (central Belgium) the intercommunal SOLVA excavated a 23 Ha large business park in 2018-2019. During the excavation two burial monuments dating back to the later prehistory (2500-2000 BC) were uncovered also. The monuments were interpreted as burial mounds with ditches and ramparts (hills), but during the excavation only the ditches could be documented. The existence of ramparts remains a hypothesis. The 2<sup>nd</sup> monument has two circular ditches, respectively at 3m and 18m from the centre.

In the leaching climate of Belgium, in natural conditions, one of the soil forming processes is the decalcification. In landscapes affected by anthropic changes the progress of this process might be influenced by the displacement of soil horizons. In the studied case we formulated the hypothesis that after the construction of the monuments, the decalcification will speed up below a ditch due to a higher infiltration rate as the upper part of the soils is removed. Opposite, below a rampart the decalcification will slow down due to the thicker deposit here.

A NW-SE augering transect, crossing the centre of the monument, with observations points each meter, was executed in order to test the decalcification depth along this structure.

The detailed study of the decalcification depths allowed us to recognise 5 positions of deeper decalcification: at distances of 3m, 8m, 18m, 23m, and 36m from the circular centre. Moreover, these deeper decalcification spots have symmetric distribution pattern being present both to the NW and SW part of the transect. During the archaeological excavation at 3m and 18m distance from the centre two closed ditches were recognised, confirming thus the hypothesis that a zone characterised by a deeper decalcification corresponds to a ditch. No ditches have been unravelled for the deeper decalcification spots of 8m, 23m and 36m though. This suggest that there was a chronological difference in the digging and functioning of the ditches. As an example, most probably, the ditch at 23m was part of the original monument or belonged to an early renovation phase of the monument. In a later or final renovation phase the ditch at 18m was dug; possibly at this occasion the sedimentary remains of the earlier phase (23m) were removed as well. Further research is required to confirm the suggested ditches at 8m and 36m distance from the centre. It is not excluded though that a ditch was never dug out, but due to the location between two ramparts a depression is created that will have the same effect on the decalcification rate as that of a ditch. Attempting to interpret where and how ramparts had been constructed is a much more difficult exercise. We suggest that 4 ramparts may have been constructed at one or more periods through the lifetime of this monument. Possibly ramparts were constructed peaking at 6m, 12m, 27,5m and 32m from the centre. Obviously not all ramparts were visible at the same time.

Finally, the data on decalcification depths suggest a monument that must have undergone several major renovation phases. During these phases of renovation, the ditches and ramparts were relocated, but the resurrected monument would always maintain the same circular centre. The data also suggest that the circular structure is considerable larger (72m diameter) than what the excavation data suggest (36m diameter).

**Keywords:** Prehistoric, burial mounds, loess, decalcification, auger observations

<sup>&</sup>lt;sup>1</sup> Raakvlak, Archaeology, Monuments and Landscapes of Bruges and Hinterland, Belgium

<sup>&</sup>lt;sup>2</sup> SOLVA; <sup>3</sup> University of Ghent; <sup>4</sup> University of Brussels

#### Soil type versus archaeological potential – a complex story

P. Pawełczak<sup>1</sup>, Y. Perdaen<sup>2</sup> and N. Krekelbergh<sup>3</sup>

Corresponding author: Piotr Pawelczak, piotr.pawelczak@baac.be

Since the introduction of the new archaeological legislation in Flanders in 2016 soil documentation became a standard and obligatory element at various stages of commercial archaeological research from desktop analyses to large scale excavations. At the same time more pressure has been put on the integration of Stone Age archaeology into the research strategy. As an answer to this needs BAAC Vlaanderen has developed a holistic and interdisciplinary geoarchaeological approach towards potential Stone Age sites. However, this new situation revealed some gaps in the archaeological understanding of soil development and how it needs to be interpreted. One of the main problems is the perception of the dependency between a soil type and an estimated archaeological potential of a study area. A peculiar approach is to be found in the Stone Age preliminary research strategy which is often limited to the areas dominated by *Podzolic soils*. Such an approach cannot be justified, neither by means of soil-related insights nor archaeological practice. Recent works of BAAC Vlaanderen within the loam and sandy loam belt in Flanders give clear indications for a wider distribution of preserved Mesolithic sites in Flanders, located on other soil types than *Podzols*. The aim of the poster is to present a summary of this research alongside general remarks regarding the methodological approach.

Keywords: archaeological potential, soil type, Stone Age, Flanders, sandy loam belt, loam belt, archaeological prospection

<sup>&</sup>lt;sup>1</sup> BAAC-Vlaanderen Studiebureau, Belgium

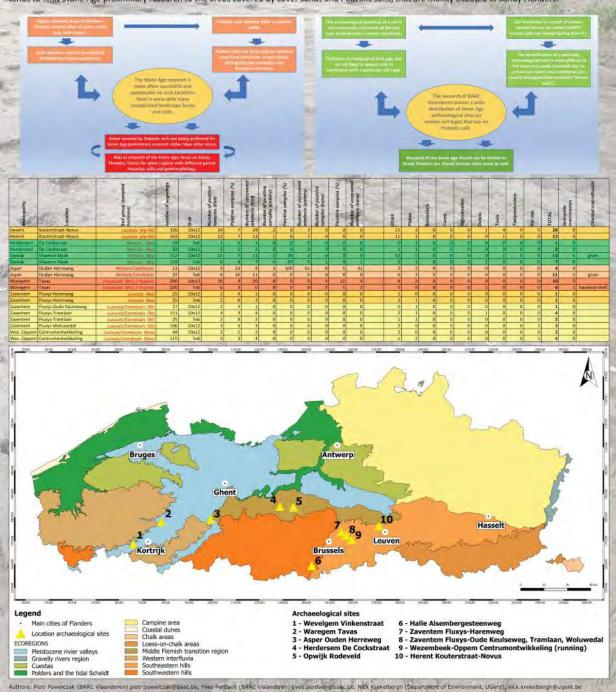
<sup>&</sup>lt;sup>2</sup> BAAC-Vlaanderen Studiebureau, Belgium

<sup>&</sup>lt;sup>3</sup> Department of Environment, Ghent University, Belgium

# VS ARCHAEOLOGICAL POTENTIAL A COMPLEX STORY



Since the introduction of the new archaeological legislation in Flanders in 2016 soil documentation became a standard and obligatory element at various stages of contract archaeological research from desktop analyses to large scale excavations. At the same time more pressure has been put on the integration of Stone Age archaeology into the research strategy. As an answer to this needs BAAC Vlaanderen has developed a holistic and interdisciplinary geoarchaeological approach towards potential Stone Age Sites. Recent work of BAAC Vlaanderen within the loam and sandy loam belt in Flanders gives clear indications for a wide distribution of preserved sites on *Luvisols*, *Retisols* or *Cambisols*. This contradicts the common approach in contract archaeology which tends to limit Stone Age preliminary research to the areas covered by cover-sands and *Podzolic soils*, that are mainly situated in Sandy Flanders.



#### Decarbonation in semi-arid Mediterranean soils: how is it possible?

Rosa M Poch<sup>1</sup>, J Carles Balasch<sup>1</sup>, Montserrat Antúnez<sup>1</sup>, Jaume Vadell<sup>2</sup>, Antoni Forss<sup>2</sup> and Jaume Boixadera<sup>1,3</sup>

 ID R.M. Poch
 https://orcid.org/0000-0001-8639-4204

 J.C. Balasch
 https://orcid.org/0000-0001-5970-1918

 M. Antúnez
 https://orcid.org/0000-0001-8509-9086

 J. Vadell
 https://orcid.org/0000-0002-0980-4908

 J. Boixadera
 https://orcid.org/0000-0002-0258-0761

Corresponding author: Rosa.M. Poch, rosa.poch@macs.udl.cat

The Areny Formation is an Upper Cretaceous sandstone outcropping in the South Pre-Pyrenean area. It is composed of well-sorted quartz sand and gravel, cemented by calcite. It outcrops at a wide range of altitudes (400 to 1700 m). Soils developed on this formation in the Tremp basin (NE Iberian Peninsula) have xeric/ustic and mesic soil climate regimes. They display several soil characteristics corresponding to advanced stages of pedogenesis such as decarbonation, clay formation, and illuviation and rubefaction, ranging from Cambisols and Luvisols to Lixisols. These pedofeatures are absent in adjacent soil units of similar age, developed on finer materials, such as marls and calcareous conglomerates, where the dominant soil formation processes are carbonate translocation and weak cementation. These neighbouring soils are mainly Calcisols, some of them with a petrocalcic horizon. Six profiles formed on the Areny sandstone were selected for an in-depth study of their soil formation processes. A multi-scale approach, from geomorphological to micromorphological analyses, was employed. The soils have a neutral to slightly acidic reaction in the Bt horizons, with loamy sand textures and a clay content of 10 % that appears completely as illuviated clay in the thin section; reddish hues (2.5YR) and high chromas, the absence of calcite in the upper horizons or in the whole profile, and the presence of iron pans in some locations. Amorphous iron is found in low amounts compared to Fe in silicates and as finely crystalline forms. The latter increases with depth in the decarbonated profiles. The high weathering degree of the oldest profiles is shown by kaolinite being the dominant clay, which was probably inherited from the pre-Quaternary period. The clay fraction also contains remarkable amounts of mixed layers chlorite/smectite, chlorite/vermiculite or illite/smectite, which may be considered products of present-day pedogenesis. The geomorphological analyses allowed us to determine the ages of the surface formations of four of the profiles (50 to more than 350 ky), which indicated much faster soil formation rates than those reported in similar Mediterranean environments. Thus, the proposed stages of soil evolution in these sediments imply a fast decarbonation, followed by clay formation, and illuviation. These processes have strong implications in establishing the soil-landscape relationships in the area.

Keywords: carbonate, decalcification, rubefaction, clay illuviation, clay formation, Catalonia

<sup>&</sup>lt;sup>1</sup> Departament de Medi Ambient i Ciències del Sòl, Universitat de Lleida

<sup>&</sup>lt;sup>2</sup> Departament de Biologia, Universitat de les Illes Balears, Palma

<sup>&</sup>lt;sup>3</sup> Departament d'Agricultura, Ramaderia i Medi Ambient, Generalitat de Catalunya

### **Decarbonation in semi-arid Mediterranean** soils: how is it possible?





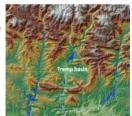


Rosa M Poch<sup>1</sup>,\*, J Carles Balasch<sup>1</sup>, Montserrat Antúnez<sup>1</sup>, Jaume Vadell<sup>2</sup>, Antoni Forss<sup>2</sup>, Jaume Boixadera<sup>1,3</sup>

<sup>1</sup> Departament de Medi Ambient i Ciències del Sòl, Universitat de Lleida. <sup>2</sup> Departament de Biologia, Universitat de les Illes Balears, Palma.

<sup>3</sup> Departament d'Agricultura, Ramaderia i Medi Ambient, Generalitat de Catalunya.





Tremp Basin: Mean anual rainfall: ~500 mm. Mesic and Xeric climate regimes





Areny sandstone: quartz sands and gravels with CaCO<sub>3</sub> cement

2.7 2.3 100 72

2.1 100

6.6

3.8 3.9 100

6.8 100

85

100

100

Profile / horizon	Depth (cm)	Munsell colour (moist)	Clay coatings Calcitic pedofeatures				
Nerets 1 A AB Bt1 Bt2 Bt3 Bt4	0-11 11-25 25-42 42-75 75-113 113-140	2.5YR 5/4 2.5YR 5/8 2.5YR 5/8 2.5YR 4/8 2.5YR 4/6 2.5YR 4/8	- - Frequent clay coatings Abundant clay coatings Continuous clay coatings Abundant clay coatings				
Nerets 2 Bt 2Btk1 2Bk2 3Bk3	0-40/150 40/150-155/160 155/160-160/200 160/200->230	2.5YR 5/6 5YR 5/8 - 5YR 5/8	Abundant clay and silt coatings Few clay and silt coatings, Carbonate pseudomycelia, Carbonate pseudomycelia and rhyzocretions. Carbonate pseudomycelia and rhyzocretions.				
Nerets 3 Oa A Bt 2Bwk1 2Bwk2	-1-0 0-9 9-38/49 38/49-41/70 >41/70	- 5YR 3/4 2.5YR 4/5 5YR 5/6 5YR 4/6	- Clay coatings Frequent carbonate pseudomycelia and queras. Frequent carbonate pseudomycelia and queras.				
Nerets 4 A Bt 2Bk 3Bwk 4Bk	0-8 8-36 36-127 127-177 177->277	5YR 5/6 2.5YR 4/6 7.5YR 6/6 7.5YR 5/6 10YR 6/6	- Few clay coatings around quartz grains Carbonate pseudomycelia and few queras Carbonate pseudomycelia, abundant rhyzocretions Generalized carbonate accumulation				

0.6

0.5

0.1

11 1

18.2

18.2

14

LS LS

SL

SL

SL

7.2 6.7 6.4

8.6

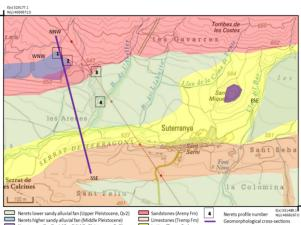
Petric Calcisol on a surface of the same age in the Tremp basin on different materials



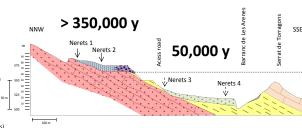
Nerets lower sandy alluvial fan (Upper Pleiste Nerets higher sandy alluvial fan (Middle Pleistocene) Gravelly alluvial fan (Middle Pleistocene) andstones, conglomerates and lutites (Tremp Fm), Maastrichtian (Upper Cretaceous)

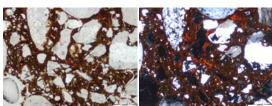
Lutites (Tremp Fm), Maastrichtian (Upper Cretaceous) Quartz sandstones (Areny Fm), Campanian - Maastrichtian (Upper Cretaceous)

An advanced weathering stage occurs in the Nerets soils, as evidenced by the red colour, the decarbonation, and by the predominance of kaolinite. While the red colour might be attributed to presentday processes under a Mediterranean climate, decarbonation and kaolinite are apparently not in agreement with the

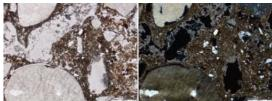


Four profiles on two alluvial fans made of weathering products from Areny sandstones





Progressive clogging of packing pores by micromass in Bt2 horizon of Nerets 1.



Loose discontinuous infilling of needle calcite in a channel (upper left) and micrite coating and impregnative hypocoating in a pore (lower right) in 2Bk horizon of Nerets 2.

8.5 0.36 22.3 SCL 9.9 100 5.1 3.4 100 climate of the area. 0 8 17 7.9 8.2 2.9 100

Profile and horizon	Fine earth mineralogy				Clay mineralogy						
	Quartz	K-Feldspar	Plagiocl.	Phyllos.	Calcite	Kaolinite	Illite	Smectite	Chlorite	Chl/Sm	III/Sm
Sandstone A	46	0.4	-	3.5	49.5	2.0	5.3	-	-	-	92.8
Sandstone B	17.5	0.2	-	1.5	80.9	90.0	9.8	-	-	-	
Nerets 1											
A	60.0	21.0	-	19.0	-	50.0	8.3	8.3	-	20.0	16.7
AB	67.8	3.0	2.0	27.2	-	46.7	13.3	6.7	6.5	19.0	6.4
Bt1	85.2	2.1	-	13.1	-	42.9	14.3	4.8	9.5	20.0	4.8
Bt2	37.8	15.2	5.2	41.8	-	42.1	26.3	5.3	-	18.0	5.3
Bt3	27.0	1.4	0.9	70.7	-	40.0	24.0	4.0	-	20.0	12.0
Bt4	42.3	2.6	1.8	53.3	-	88.9	4.4	0.7	-	19.0	2.2
Nerets 2											
Bt	44.8	5.2	1.4	48.6	-	33.3	25.9	3.7	-	20.0	11.1
2Btk1	57.6	2.0	0.9	39.6	-	28.6	21.4	3.6	-	20.0	28.6
2Bk2	57.8	1.1 15.3	11.4	29.7	-	50.0	50.0	-	-	18.0	
3Bk3	50.6	13.3	22.9	11.2	-	33.3	41.7	4.2	-	20.0	4.2

The formation of kaolinite must be due to past (wet, warm) climates, thus decarbonation, kaolinite formation and redness probably occurred consecutively in a short time in the past, and therefore are palaeofeatures. Clay illuviation should be seen as a present-day process.

The Areny sandstone is easily decarbonated because of its sandy nature, partial

brecciation and because calcite is present as cement.

The Nerets soils formed on pre-weathered pedosediments that underwent strong weathering. This pedogenesis is confronted with the formation of petrocalcic horizons on surfaces of similar ages in the same basin. Thus, the degree of development of the studied soils is being controlled by the nature of the parent material

On the castle at Den Everberg, the Kruisborrekapel and the Oud Verbrand Hof van Boyendael. An archaeological evaluation of the alleged castle of the Heren van Everberg on and around the Everberg in Everberg (Kortenberg, prov. Vlaams-Brabant, Belgium)

W. Sevenants

Archeologische Werkgroep Kortenberg (Belgium)

Corresponding author: Walter Sevenants, walter.sevenants@triharch.be

Den Everberg is a special and mysterious place for the inhabitants of this eponymous municipality in the province of Vlaams-Brabant in Belgium. According to a number of historians, the first castle of the Heren van Everberg stood on this hill in the 11th - 12th centuries. At the foot of the hill, the Kruisborrekapel and the place name Oud Verbrand Hof van Boyendael are said to refer to the church and the farm of these Heren van Everberg. The Everberg is also cited within archaeological circles as one of the few well-preserved small ringwall fortifications from the 11th - 12th century.

The fact is, however, that these claims have never been archaeologically investigated. The Archeologische Werkgroep Kortenberg has changed this, with the financial support of the province of Vlaams-Brabant. From 2013 to 2016, an area of approximately 12 hectares on and around the Everberg was systematically investigated. This research consisted of a desktop study into the physical-geographical, cultural-historical and archaeological context of the project area, and various field studies in the form of visual terrain studies, landscape soil studies, geophysical studies, field mapping, archaeological coring and trial trenching.

The research clearly refutes the presence of a medieval castle site on and around the Everberg. To such an extent that we have to ask ourselves whether the small ringwall fortifications have existed at all as an independent medieval fortification type in the low countries.

On the other hand, the research revealed a number of sites and insights which allowed us to rewrite part of the history of the landscape on and around the Everberg, and the role man played in this.

**Keywords:** community archaeology, landscape archaeology, geoarchaeology, medieval castle, small ringwall fortification, dormice (*Gliridae*)

The importance of geoarchaeology to deepen the knowledge of ancient monuments: sustainable research and development. Cases studies from Basarabi, Adamclisi, Lower Silvas (Romania) and Barcelona (Spain)

D. Turcanu-Carutiu<sup>1</sup>, A. Ravotto<sup>2</sup>, S. Tincu<sup>3</sup>, V. Schroder<sup>4</sup> and R.-M. Ion<sup>5</sup>

#### Corresponding author: Daniela Turcanu-Carutiu, d turcanu2002@yahoo.com

Thanks to interdisciplinarity, the vast field of study called geoarcheology becomes increasingly important for deepening the understanding of already well-know monuments and for their preservation. Through experimentation and critical approaches, the geo-archaeological involvement takes place in all the stages of the archaeological investigations. It includes a whole set of techniques of geophysical/chemical/biological exploration, in order to better identify the geographical and historical context of the sites, as well as to look into their formation processes, both the natural and the cultural one.

Four archaeological sites were chosen for the present work. The Basarabi Chalk Churches, located in the Constanţa district (Romania), dating from the IX th century, a cave complex that was excavated in chalk deposits of Senonian age; Adamclisi (Civitas Tropaensium), a Roman castra, promoted to municipium around 200AD, also located in Constanţa region; the so-called Goat Hill Site of Lower Silvas, a Bronze age tumular necropolis, located in the Hunedoara district (Romania); and, finally, the Roman city of Barcino (Barcelona, Spain), founded at the end of the first century BC, whose shape was defined by its imposing Augustan city walls. In all those sites, the heritage value can be deepened by geomorphological and geophysical investigations. In Silvas, for exemple, geomagnetic measurements and electrical resistivity tomography revealed several anomalies, suggested a stratigraphic sequence and allowed the delimitation between the anthropic levels and the underlying geological layers.

The reconstruction of the ancient landscape on which the city of Barcino arose – an approach started in 1997 by J. M. Palet and developed today in various forms by different researchers - continues to be an essential aid in the interpretation of the genesis and subsequent development of the Roman colony. Recently, a strict correspondence has been found between the results of a "channel network" algorithm, executed over an historic digital elevation model, and some archaeological evidences related to urban wastewater management.

Finally, in Constanta district specific geotechnical measurements for the evaluation of the resistance of the massive chalk to physical wear and chemical action, will lead, along with other geoarchaeological studies, to find realistic solutions to protect the site.

**Keywords**: geoarchaeology, geophysical methods, interdisciplinarity, soil stratigraphy, sediments.

This work was supported by a grant of the Romanian Ministry of Research and Innovation, CCCDI – UEFISCDI, project number PN-III-P1-1.2-PCCDI-2017-0476/51-PCCDI/2018, within PNCDI III, ACRONIM: ARHEOCONS

<sup>&</sup>lt;sup>1</sup> Institute of Science, Culture and Spirituality - Ovidius, Constanta, Romania

<sup>&</sup>lt;sup>2</sup> Universitat Autònoma de Barcelona, Department of Antiquity and Middle Age Studies; Institut Català d'Arqueologia Clàssica, Tarragona (Spain)

<sup>&</sup>lt;sup>3</sup> Corvin's Castle, Hunedoara, Romania

<sup>&</sup>lt;sup>4</sup> Ovidius University of Constanta, Romania

<sup>&</sup>lt;sup>5</sup> ICECHIM, Bucharest, Romania





https://www.4terres.ch/gamb19

THE IMPORTANCE OF GEOARCHAEOLOGY TO DEEPEN THE KNOWLEDGE OF ANCIENT MONUMENTS: SUSTAINABLE RESEARCH AND DEVELOPMENT. CASES STUDIES FROM BASARABI, ADAMCLISI, LOWER SILVAS (ROMANIA) AND BARCELONA (SPAIN)

Poster presentation: Daniela Turcanu- Carutiu & Alessandro Ravotto Session 1: 7 November 2019, 10:35-11:00

Daniela Turcanu- Carutiu<sup>1</sup>, Alessandro Ravotto<sup>2</sup>, Sorin Tincu<sup>3</sup>, Verginica Schroder<sup>4</sup>, Rodica- Mariana Ion<sup>5</sup>


1 Institute of Science, Culture and Spirituality -Ovidius, Constanta, Romania, 2 Universitat Autonoma de Barcelona, Department of Antiquity and Middle Age Studies; Institut Català d'Argueologia Clàssica, Tarragona, Spain,

3 Corvin's Castle, Hunedoara, Romania, 4 Ovidius University of Constanta, Romania, 5 ICECHIM, Bucharest, Romania


Four archeological sites are presented here: The Basarabi Chalk Churches, located in the Constanța district (Romania), dating from the IX the century, a cave complex that was excavated in chalk deposits of Senonian age; Adamclisi (Civitas Tropaensium), a Roman castra, promoted to municipium around 200AD, also located in Constanța region; the so-called Goat Hill Site of Lower Silvas, a Bronze age mound necropolis, located in the Hunedoara district (Romania); and, finally, the Roman city of Barcino (Barcelona, Spain), founded at the end of the first century BC, whose shape was defined by its imposing Augustan city walls. Those sites have been chosen to illustrate how several geoarchaeological techniques can be used to contribute to the Cultural Heritage approach, whether it concerns the conservation of monuments (Basarabi, Adamclisi), the elaboration of archeological research strategies (Lower Silvas) or a better understanding of a historic urban project within its territory (Barcelona).

Barcelona was founded around 15-10 BC, in a slight relief next to the sea. In order to better understanding the relationships between the urban project and landscape, a digital elevation model (DEM) of the terrain has been obtained from XIX century data. Then, an algorithm for calculating the "channel network" (i.e., roughly, the water flowing directions) has been applied to the model.

The result has shown that several archaeologically documented sewers that carried the wastewater out of the city took advantage of those natural channels, suggesting a rational adaptation of the builders to the landscape. Also, this kind of study allows approximating the position of two streams surrounding the recorded by the literature but nowadays disappeared.



3D view of the DEM of the Barcelona surroundings (Z slightly exaggerated).



Channel network calculated over the DEM, superposed on the Roman city perimeter.





Detail of the inside of the Basarabi churches (left), and degraded chalk sample under SEM (right)

The rock complex from Basarabi, excavated in chalk deposits, is in an extremely critical condition. The geological studies are being considered as an important part of a project of evaluation, control and limitation of the process of degradation of the monument. First, a characterization of the area from the geomorphological and, especially, hydrogeological point of view was undertaken, thanks to the use of previous coring surveys conducted by commercial companies, as well as new specifically oriented boreholes and geophysical surveys (gravimetric and "vertical electric sounding" methods).

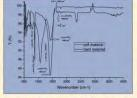
Secondly, the humidity effects on the walls of the monument have

been assessed by using different analytical techniques: "Fouriertransform infrared spectroscopy" (FTIR), optical and scanning electron microscope (OM, SEM), freeze-thaw.

Currently, the influence of Fantanita Lake water composition situated very close to the church is discussed, pointing out the salts migration from the lake to the church walls



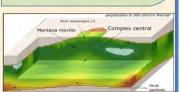




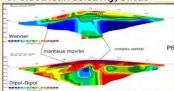
FTIR: Calcium sulphates as indicator of degradation

At Adamclisi (ancient Civitas Tropaensium), geoarchaeology techniques were used to assess the state of preservation and the risk of degradation of the "Tropaeum Traiani" monument. On the one hand, the biochemical characteristics of the surrounding soil have been monitored, for a few months, to approximate the predisposition of the soil to the uncontrolled growth of vegetation: the results indicate, in effect, that it is a soil favourable to the proliferation of plant species. On the other hand, a couple of techniques have been carried out on the monument itself to assess its state of conservation. "Epifluorescence microscopy" has highlighted the morphology of the species of lichens on the limestone surfaces, while "Fourier-transform infrared limestone surfaces, while "Fourier-transform infrared spectroscopy" (FTIR) helped to monitoring the presence of calcium sulphate, that is a major factor of degradation.


In the Goat Hill Site of Lower Silvas, a Bronze age tumular necropolis, the geoarchaeological approach was carried with traditional geophysical methods. Over one barrow (M3) of the ten mounds spotted across the territory, magnetic and resistivity surveys have been carried on. In this case, the interest of the research lies in having carried out a subsequent archaeological verification of the anomalies found; this way, the results can provide clues to the application of geophysical techniques in similar Geomagnetic measurements and electrical resistivity tomography revealed several anomalies, suggested a stratigraphic sequence and allowed the delimitation between the anthropic levels and the underlying geological layers. The results of the partial excavation of the mound shown a notable degree of coincidence with the suggested by geophysics.




Three-dimensional model of electrical resistivity, Silvas



Tomography of electrical resistivity, M3 Mound, Silvas



Microscopy with epifluorescence Hyphae attacking , Adamclisi



Photos: Roger Langohr

#### The evolution and medieval re-use of a prehistoric barrow at Wielsbeke (West Flanders, Belgium)

F. Beke<sup>1</sup>, J. Hinsch Mikkelsen<sup>2</sup> and A.C. van den Dorpel<sup>3</sup>

Jari Hinsch Mikkelsen https://orcid.org/0000-0002-4189-8879

Corresponding author: Floris Beke, <a href="fisher-be">f.beke@raap.be</a>

During archaeological research in the sandy loamy region of north-western Belgium in 2015, a prehistorical burial mound was uncovered. Based on detailed macro and meso soilscape analyses, the archaeological excavation data, and a soil micromorphological study, we were able to reconstruct the life cycle of this barrow. After its initial erection in the Bronze Age, the barrow was restored during the Iron Age. A cremation burial was added to the burial mound in the late Iron Age. Roman pottery finds from the ditch filling illustrate that the barrow was still present in the landscape at the time of founding of a late Iron Age to Roman Age settlement in the direct vicinity of the barrow. Finally, in the High Middle Ages, a new and larger mound was erected superimposing the original barrow.

Keywords: Prehistory, Iron Age, Middle Ages, burial mound, soil micromorphology

<sup>&</sup>lt;sup>1</sup> RAAP Archeologisch Adviesbureau bvba, Eke, Belgium

<sup>&</sup>lt;sup>2</sup> Raakvlak, Archaeology, Monuments and Landscapes of Bruges and Hinterland, Belgium

<sup>&</sup>lt;sup>3</sup> Ruben Willaert bvba, Bruges, Belgium

## Bioturbation and the formation of latent stratigraphies on prehistoric sites: two case-studies from the Belgian-Dutch coversand area

Ph. Crombé<sup>1</sup>, L. Messiaen<sup>1</sup>, D. Teetaert<sup>1</sup>, J. Sergant<sup>1</sup>, E. Meylemans<sup>2</sup>, Y. Perdaen<sup>2</sup> and J. Verhegge<sup>1</sup>

Ph. Crombé https://orcid.org/0000-0002-4198-8057

Corresponding author: Philippe Crombé, <a href="mailto:Philippe.crombe@ugent.be">Philippe.crombe@ugent.be</a>

"Soil is not a static body; it is a dynamic, open system, in which a variety of processes may act to move not only soil matter, but objects (including artifacts), from one position to another. It must therefore be included as one of the major natural features we must contend with in interpreting the archaeological record." (Wood and Johnson, 1978, p. 316)

This paper discusses the vertical distribution of artefacts of two Mesolithic-Neolithic sites within the sand belt of Belgium and the southern Netherlands. Contrary to prevailing theories claiming that sites from these archaeological stages are generally no more than mixed surface sites, the present study demonstrates the existence of a latent stratigraphy, which can be traced in the vertical distribution of the different categories of archaeological finds (lithic artefacts, pottery sherds, carbonized plant remains, calcined bones). Furthermore it is suggested that the formation of these latent stratigraphies is due to long-term faunalturbation occurring in non-podzolic soils.

Keywords: sand belt, vertical migration, faunalturbation, prehistory, latent stratigraphy, podzol soil

<sup>&</sup>lt;sup>1</sup> Department of Archaeology, Ghent University, Belgium

<sup>&</sup>lt;sup>2</sup> Flemish Heritage Agency, Belgium

### Settlement of the first farmers in the Belgian loess belt. The edaphic factor R. Langohr

Laboratory of Soil Science, University of Ghent, Belgium Association for Diffusion of Sciences, (ASDIS), non-profit Association, Brussels, Belgium

Corresponding author: Roger Langohr, roger.langohr@skynet.be

The first farmers to settle in the Belgian loess belt belong to the Linearbandkeramik Culture (LBK), formerly Danubian Culture, and the Blicquy/Villeneuve-Saint-Germain group. As elsewhere in Europe, these populations preferred settling on loess soils. We can distinguish three patterns when they reached Belgium. Firstly, they settled only at the southern and eastern fringe of the loess belt. Secondly, the village occupations lasted only about one generation (some 25 years). Thirdly ,after 2 to 3 centuries the occupation ends, leaving a hiatus before the next period of settlements. Several hypotheses are proposed to explain this particular behaviour, such as a research hiatus, contact with the huntergatherers that lived in the area, and heredity rules. In this paper attention is paid to the impact of the edaphic factor, an essential element besides climate when it comes to crop production. From archaeopedological research on LBK sites, it appears that the soilscape in this European Atlantic biogeographical area was similar to the soils that occur today in the 50 km2 tall Sonian Forest. Exceptionally, this area situated in the middle of the Belgian loess belt, has never been cleared for agricultural purposes and the soils have very low chemical and physical fertility. This status provides a plausible explanation for the particular behaviour of the first farmers reaching the Belgian loess belt. Simple shifting cultivation, as practised in the equatorial forest, was not sustainable in this temperate climate and therefore whole villages would have to move. Obviously, the workload for these Neolithic farmers was too severe and they abandoned the further colonisation of the Atlantic loess belt.

Keywords: LBK farmers, loess, Belgium, soil fertility, crop production, Sonian Forest, shifting village

### L'écobuage, une pratique agricole méconnue des archéologues. L'apport de l'étude archéopédologique du sol écobué de Transinne (Belgique)

C. Menbrivès<sup>1</sup>, C. Petit<sup>1</sup>, M. Elliott<sup>1</sup>, W. Eddargach<sup>1</sup> and K. Fechner<sup>1,2</sup>

Auteur de correspondance : Clément Menbrivès, clement.menbrives@outlook.fr

Les feux de végétation naturels ou anthropiques produisent des écofacts qui peuvent perdurer à l'échelle plurimillénaire dans les sols et les sédiments. Les charbons de bois micro- et macroscopiques sont ainsi employés comme marqueur paléoécologique (pédoanthracologie) ou dans l'étude de l'histoire des feux (charbons sédimentaires). La question de la détermination de l'origine, naturelle (climatique) ou anthropique (agropastorale, accidentelle), reste toutefois délicate à l'échelle de chacun des événements des paléo-feux. Parallèlement, la découverte de résidus de combustion, dans des horizons de sols anciens ou le comblement de dépressions naturelles (chablis) est souvent expliquée par les archéologues comme le fait de brûlis anthropiques du couvert forestier ou de feux affectant les souches des arbres. Toutefois, les hypothèses favorisées dans les interprétations archéologiques, concordent peu avec les pratiques de feux agricoles présentes dans la documentation historique des agronomes. De plus, certaines techniques qui possédaient une relative importance à l'époque Moderne ne sont quasiment jamais mentionnées. C'est notamment le cas de l'écobuage, qui au sens classique, fait référence à une technique de préparation du champ, qui procède par une extraction de la couche superficielle du sol, dont les mottes servent à la réalisation de fourneaux de combustion. Des résidus de combustion potentiellement liés à des feux anthropiques, signalés dans un horizon de sol par Roger Langohr et échantillonné avec lui par Kai Fechner, dans le contexte de la carrière de Transinne (Belgique), font l'objet d'une analyse micromorphologique, anthracologique, et de cuissons expérimentales contrôlées. Ces résultats sont interprétés en fonction des connaissances des processus de combustion des feux naturels et agricoles.

**Mots-clés:** écobuage, essartage, agriculture, incendie, rubéfaction, pédoanthracologie, spectrocolorimétrie

<sup>&</sup>lt;sup>1</sup> UMR 7041 ArScAn, Équipe Archéologies Environnementales, Université Paris 1 Panthéon-Sorbonne, Maison Archéologie & Ethnologie René-Ginouvès, Nanterre Cedex, France

<sup>&</sup>lt;sup>2</sup> Institut National de Recherche en Archéologie Préventive Nord-Picardie, France

#### The byre's tale farming nutrient-poor cover sands at the edge of the Roman Empire (NW-Belgium)

J. Hinsch Mikkelsen<sup>1</sup>, R. Langohr<sup>2</sup>, V. Vanwesenbeeck<sup>3</sup>, I. Bourgeois<sup>4</sup> and W. De Clercq<sup>5</sup>

- <sup>1</sup> Raakvlak, Archaeology, Monuments and Landscapes of Bruges and Hinterland, Belgium
- <sup>2</sup> Ghent University, Department of Geology; ASDIS, non-profit association, Brussels, Belgium
- <sup>3</sup> Flemish Government, Department of Environment, Database Subsoil Flanders (DOV), Brussels, Belgium
- <sup>4</sup> Heritage Service, Province of Antwerp, Belgium
- <sup>5</sup> Ghent University, Department of Archaeology, Historical Archaeology Research Group, Belgium

J. Hinsch Mikkelsen <a href="https://orcid.org/0000-0002-4189-8879">https://orcid.org/0000-0002-4189-8879</a>
 W. De Clercq <a href="https://orcid.org/0000-0002-5560-486X">https://orcid.org/0000-0002-5560-486X</a>

Corresponding author: Jari Hinsch Mikkelsen, jari.mikkelsen@brugge.be

Prior to the construction of a high-speed railway track (TGV) between Antwerp (Belgium) and the Dutch border, archaeological and geoarchaeological research was conducted at several archaeological sites. All are situated in the northern Campine, a region characterised by quartz-rich, nutrient-poor cover sands. On the site of Brecht-Zoegweg, two well preserved deepened byres ('potstallen') were uncovered in Roman stable-houses. Stables with sunken floors are commonly recorded on Roman-period farms in the sandy part of northern Belgium. Following medieval to sub-recent parallels in the area, they are considered to be features serving agricultural fertilising purposes through the intentional accumulation of dung and the creation of manure by mixing with added organic matter (sods or 'plaggen'). This archaeopedological research investigates several questions concerning the origin and the infill process of these remarkable features. Field observations, analytical and micromorphological data point to a gradual succession of events leading to a byre with a sunken floor, rather than an intentional digging out of the floor concomitant with the house construction and a post-occupational filling or levelling. It is furthermore suggested that plaggen fertilisation could indeed have been applied, at least in some of the phases of the byre use.

**Keywords**: byre, potstal, cover sands, Gallo-Roman period, northern Belgium, soil micromorphology, archaeopedology

### Use of the database of the subsoil in Flanders (DOV) in soil and archaeological research K. Oorts, V. Vanwesenbeeck, M. Van Damme and S. Buyle

Flemish government, Department of Environment, Flemish Planning Bureau for the Environment and Spatial Development (VPO), Brussels, Belgium

Corresponding author: Katrien Oorts, <a href="mailto:katrien.oorts@vlaanderen.be">katrien.oorts@vlaanderen.be</a>

Soil data in Flanders are included in the DOV soil database available to all users. As such, the work done by soil surveyors and scientists is still very relevant today. This paper explains what kind of soil data are included in DOV and how they can be consulted. The aim of DOV is to become the reference for sharing data, knowledge and services, about the soil and subsoil of Flanders. It concerns open data, which can be integrated and linked to other data sources. In addition to raw data, DOV offers professional knowledge and interpreted information, as well as the services and applications to activate and mobilize these data.

**Keywords**: soil, soil data, database, DOV, soil profile, soil map, soil heritage, photographs, erosion, soil organic carbon content, landslides, archaeological research

#### Archaeology and soil science in Flanders

M. Pieters

Flanders Heritage Agency, Havenlaan 88 bus 5, B-1000 Brussel

Corresponding author: Marnix Pieters, <a href="marnix.pieters@vlaanderen.be">marnix.pieters@vlaanderen.be</a>

This paper presents some of the personal reflections of an archaeologist who studied soil sciences at Ghent University in the 1980s. The paper focuses on how soil science, amongst other sciences, gradually found its place in archaeological practice in Flanders, in part thanks to opportunities and activities at Ghent University between 1984 and 2005. Nowadays, the curricula/ educational programmes of the universities in Flanders do not at all stimulate the interaction between soil sciences and archaeology. This feels like a setback, back to the pre-1984 era, which is unfortunate, as earth scientists familiar with archaeology are needed more than ever for archaeological fieldwork in 21st century Flanders.

**Keywords**: soil science, archaeology, educational programmes, 1963-2019, personal reflections, code of good practice.

# A distinct pedogenetic path under a Mediterranean climate, the case of soils on Areny sandstone formation (Tremp basin, NE Iberian Peninsula)

R. M. Poch<sup>1</sup>,\*, J. C. Balasch<sup>1</sup>, M. Antúnez<sup>1</sup>, J. Vadell<sup>2</sup>, A. Forss<sup>2</sup>, J. Boixadera<sup>1,3</sup>

Corresponding author R.M. Poch, <a href="mailto:rosa.poch@macs.udl.cat">rosa.poch@macs.udl.cat</a>

©R.M. Poch 0000-0001-8639-4204; J.C. Balasch 0000-0001-5970-1918; M. Antúnez 0000-0001-8509-9086; J. Vadell 0000-0002-0980-4908; J. Boixadera 0000-0002-0258-0761

The Areny Formation is an Upper Cretaceous sandstone outcropping in the South Pre-Pyrenean area. It is composed of well-sorted quartz sand and gravel, cemented by calcite. It outcrops at a wide range of altitudes (400 to 1700 m). Soils developed on this formation in the Tremp basin (NE Iberian Peninsula) have xeric/ustic and mesic soil climate regimes. They display several soil characteristics corresponding to advanced stages of pedogenesis such as decarbonation, clay formation, and illuviation and rubefaction, ranging from Cambisols and Luvisols to Lixisols. These pedofeatures are absent in adjacent soil units of similar age, developed on finer materials, such as marls and calcareous conglomerates, where the dominant soil formation processes are carbonate translocation and weak cementation. These neighbouring soils are mainly Calcisols, some of them with a petrocalcic horizon. Six profiles formed on the Areny sandstone were selected for an in-depth study of their soil formation processes. A multi-scale approach, from geomorphological to micromorphological analyses, was employed. The soils have a neutral to slightly acidic reaction in the Bt horizons, with loamy sand textures and a clay content of 10 % that appears completely as illuviated clay in the thin section; reddish hues (2,5YR) and high chromas, the absence of calcite in the upper horizons or in the whole profile, and the presence of iron pans in some locations. Amorphous iron is found in low amounts compared to Fe in silicates and as finely crystalline forms. The latter increases with depth in the decarbonated profiles. The high weathering degree of the oldest profiles is shown by kaolinite being the dominant clay, which was probably inherited from the pre-Quaternary period. The clay fraction also contains remarkable amounts of mixed layers chlorite/smectite, chlorite/vermiculite or illite/smectite, which may be considered products of present-day pedogenesis. The geomorphological analyses allowed us to determine the ages of the surface formations of four of the profiles (50 to more than 350 ky), which indicated much faster soil formation rates than those reported in similar Mediterranean environments. Thus, the proposed stages of soil evolution in these sediments imply a fast decarbonation, followed by clay formation, and illuviation. These processes have strong implications in establishing the soil-landscape relationships in the area.

Keywords: carbonate, decalcification, rubefaction, clay illuviation, clay formation, Catalonia

<sup>&</sup>lt;sup>1</sup> Departament de Medi Ambient i Ciències del Sòl, Universitat de Lleida, Catalonia, Spain

<sup>&</sup>lt;sup>2</sup> Departament de Biologia, Universitat de les Illes Balears, Palma, Spain

<sup>&</sup>lt;sup>3</sup> Departament d'Agricultura, Ramaderia, Pesca i Alimentació, Generalitat de Catalunya, Spain

## Micromorphologie des constructions en terre et convergence de faciès. Le cas du site des Genêts à Ablis (Yvelines, France)

M. Rué<sup>1,2</sup> and A. Hauzeur<sup>1,3</sup>

- <sup>1</sup> Paléotime, Archéologie préventive, Villard-de-Lans, France
- <sup>2</sup> Université Paul-Valéry Montpellier, Archéologie des Sociétés Méditerranéennes, France
- <sup>3</sup> Université de Liège, Service de Préhistoire, Belgique
- **1** M. Rué https://orcid.org/0000-0001-7948-9459

Auteur de correspondance : Mathieu Rué, mathieu.rue@paleotime.fr

La fouille préventive d'un site ayant initialement livré des restes de constructions en terre néolithiques, dans l'extrémité nord de la Beauce, nous a fourni l'occasion d'étudier plus précisément son contexte stratigraphique (micromorphologie, granulométrie, datation OSL). Les résultats montrent que ces restes ont en réalité été confondus avec des organisations naturelles. L'évolution du sol et la bioturbation sont en effet à l'origine de nombreux faciès qui, aux échelles microscopiques, peuvent imiter ceux produits par un travail de la terre. Cette convergence entre faciès naturels et faciès anthropiques constitue un terrain d'étude encore peu exploré dans la reconnaissance des témoins architecturaux en terre crue. L'élaboration plus systématique d'un référentiel de traits naturels (à partir de lames issues du substrat des sites) et anthropiques (à partir d'éléments façonnés avérés) apparaît nécessaire afin de limiter les biais d'interprétation.

Mots-clés : constructions en terre, Néolithique, Bassin parisien, micromorphologie, équifinalité

### Curbing the tide. The discovery of a Roman terp along the Heistlaan in Ramskapelle (Knokke-Heist)

D. Verwerft<sup>1</sup>, J. Hinsch Mikkelsen<sup>1</sup> and W. De Clercq<sup>2</sup>

J. Hinsch Mikkelsen <a href="https://orcid.org/0000-0002-4189-8879">https://orcid.org/0000-0002-4189-8879</a>
 W. De Clercq <a href="https://orcid.org/0000-0002-5560-486X">https://orcid.org/0000-0002-5560-486X</a>

Corresponding author: Dieter Verwerft, dieter.verwerft@brugge.be

Archaeologists have long struggled trying to understand the nature of the Roman-period occupation of the coastal plain of Flanders. From the start of the 21st century, following academic and development-led projects, knowledge on the nature of the Roman occupation in the coastal plain has gradually been expanding. To assess the possible destruction of archaeological remains in the area along the A11-highway connection between Damme, Knokke-Heist, and Bruges, a different methodology was implemented. This resulted in the discovery of a 2nd to 3rd century AD site along the Heistlaan in Ramskapelle (Knokke-Heist). Based on geo-archaeological and sedimentological observations, coupled with micromorphological data, the site is interpreted as an artificial dwelling mound or terp. This discovery is a significant step in understanding the impact of human activities on the landscape in the coastal plain. The results help reinterpret older excavation data and aid future research projects.

Keywords: Roman archaeology, coastal plain of Flanders, terp, soil science, micromorphology

<sup>&</sup>lt;sup>1</sup> Raakvlak, Archaeology, Monuments and Landscapes of Bruges and Hinterland, Belgium

<sup>&</sup>lt;sup>2</sup> Department of Archaeology, Ghent University, Belgium



Photos: Roger Langohr