

Concerns and uncertainties associated with the calculations of fluxes of water masses, heat and salt in the North Icelandic Irminger Current



Steingrímur Jónsson Héðinn Valdimarsson Andreas Macrander



Ocean Sci., 15, 379–399, 2019 https://doi.org/10.5194/os-15-379-2019 © Author(s) 2019. This work is distributed under the Creative Commons Attribution 4.0 License.





Arctic Mediterranean exchanges: a consistent volume budget and trends in transports from two decades of observations

Svein Østerhus¹, Rebecca Woodgate², Héðinn Valdimarsson³, Bill Turrell⁴, Laura de Steur⁵, Detlef Quadfasel⁶, Steffen M. Olsen⁷, Martin Moritz⁶, Craig M. Lee², Karin Margretha H. Larsen⁸, Steingrímur Jónsson^{3,9}, Clare Johnson¹⁰, Kerstin Jochumsen⁶, Bogi Hansen⁸, Beth Curry², Stuart Cunningham¹⁰, and Barbara Berx⁴

Correspondence: Svein Østerhus (svein.osterhus@norceresearch.no)

Received: 3 October 2018 – Discussion started: 2 November 2018

Revised: 12 March 2019 – Accepted: 18 March 2019 – Published: 12 April 2019

¹NORCE Norwegian Research Centre, Bergen, Norway

²Applied Physics Laboratory, University of Washington, Seattle, USA

³Marine and Freshwater Research Institute, Reykjavík, Iceland

⁴Marine Scotland Science, Marine Laboratory, Aberdeen, UK

⁵Norwegian Polar Institute, Tromsø, Norway

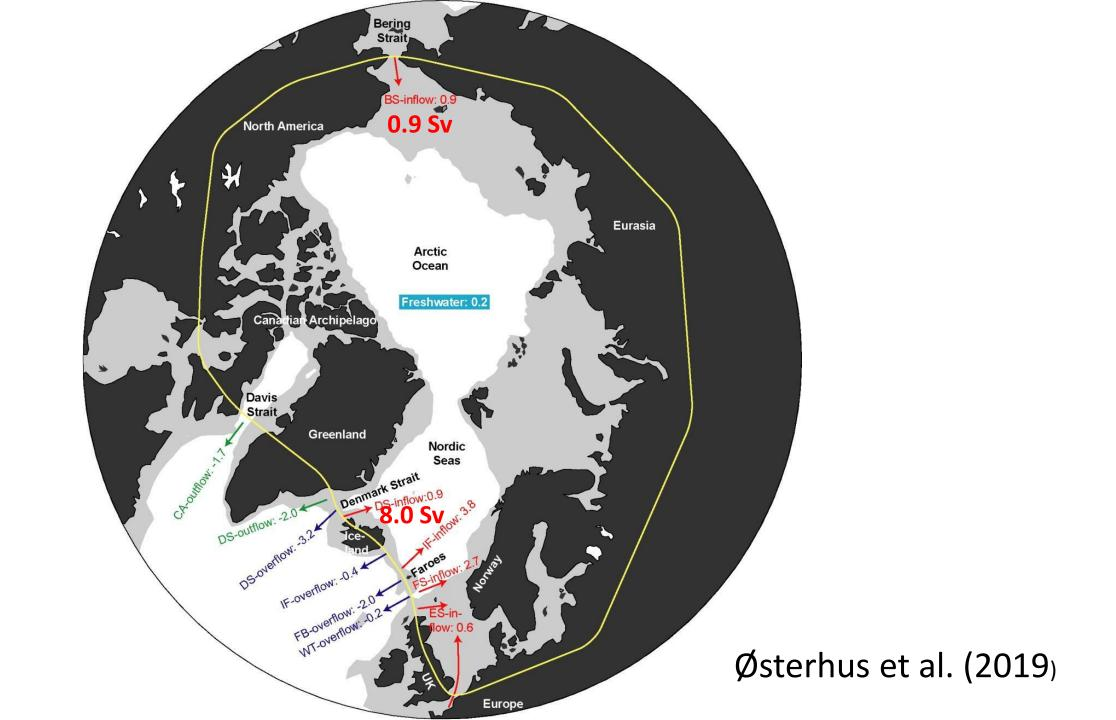
⁶Institut für Meereskunde, Universität Hamburg, Hamburg, Germany

⁷Research and Development, Danish Meteorological Institute, Copenhagen, Denmark

⁸Faroe Marine Research Institute, Tórshavn, Faroe Islands

⁹School of Business and Science, University of Akureyri, Akureyri, Iceland

¹⁰Scottish Association for Marine Science, Oban, UK



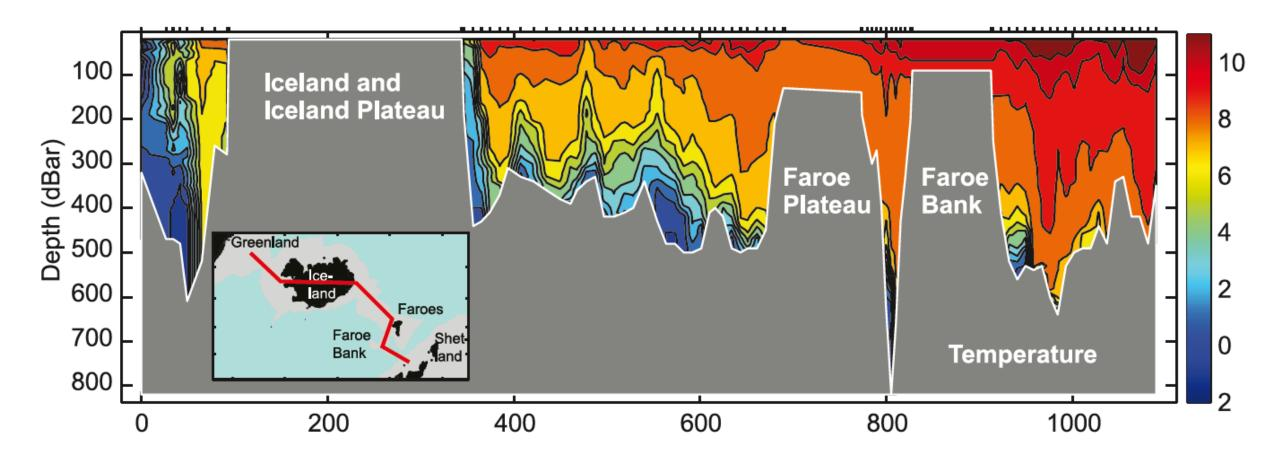
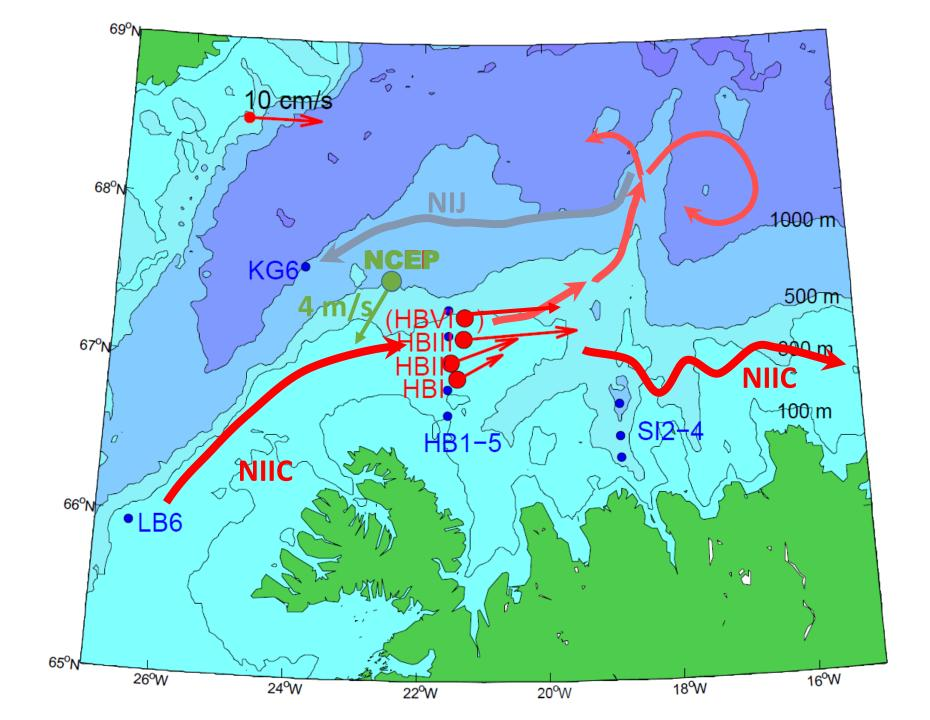
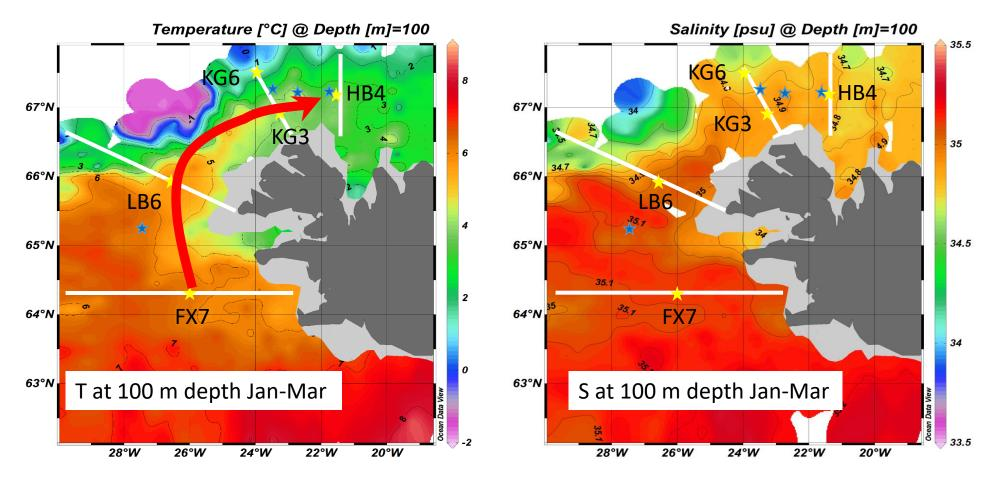


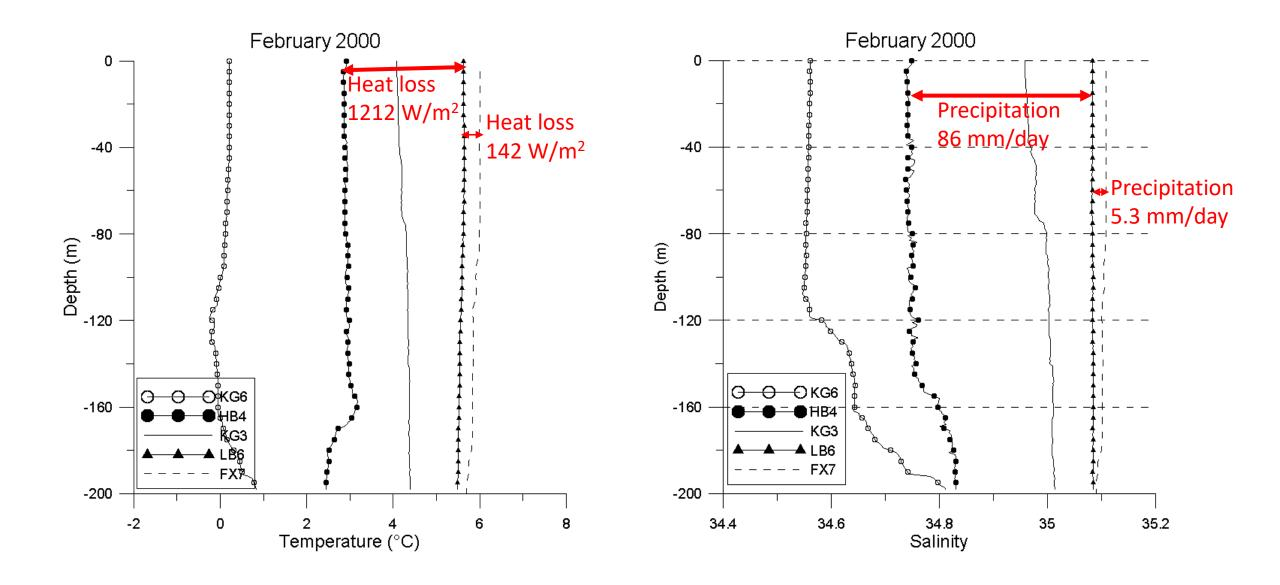
Fig. 1.2 A section following the crest of the Greenland–Scotland Ridge (red line on inset map) showing the temperature in degree Celsius during a cruise in summer 2001

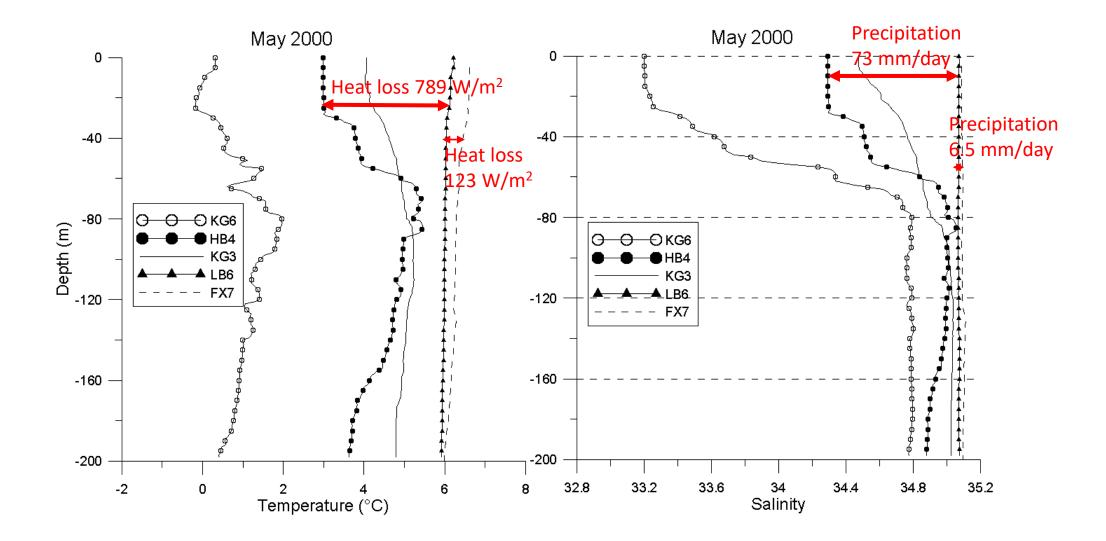
Hansen et al. (2008)

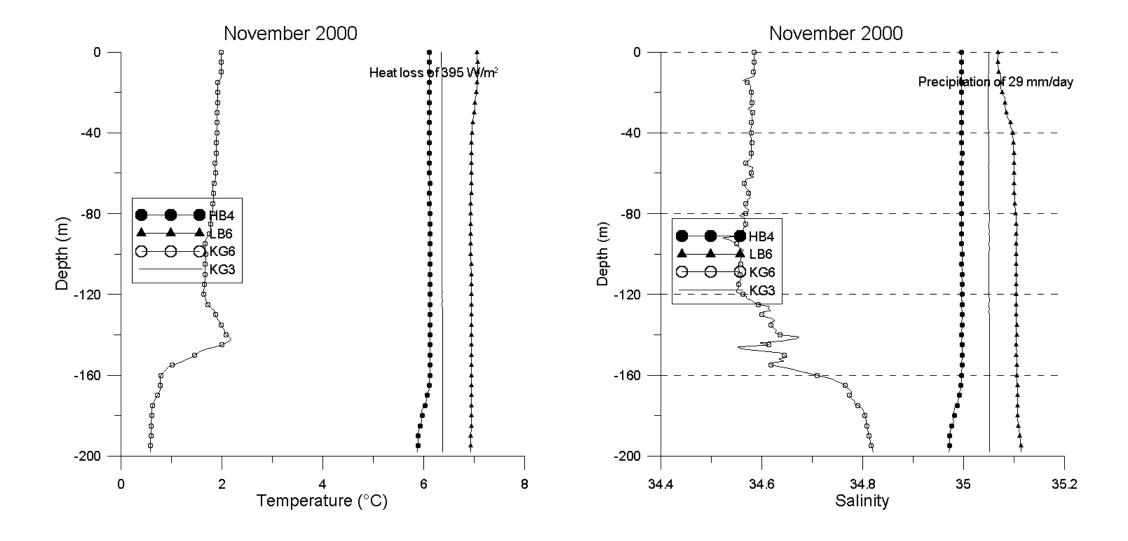


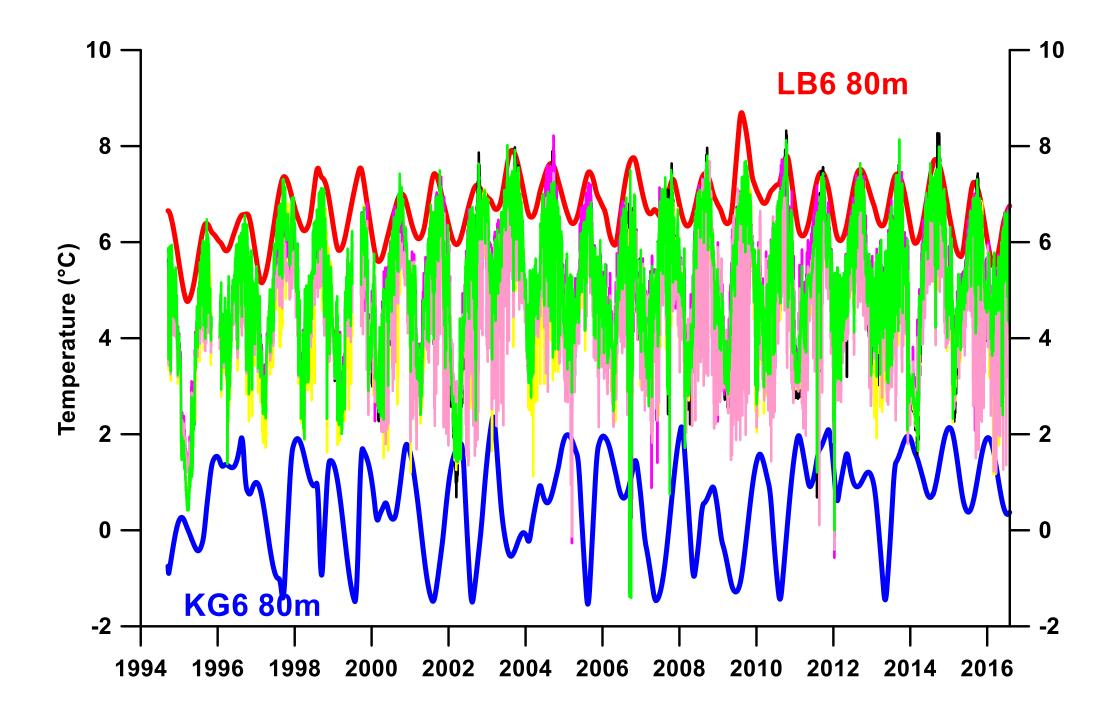


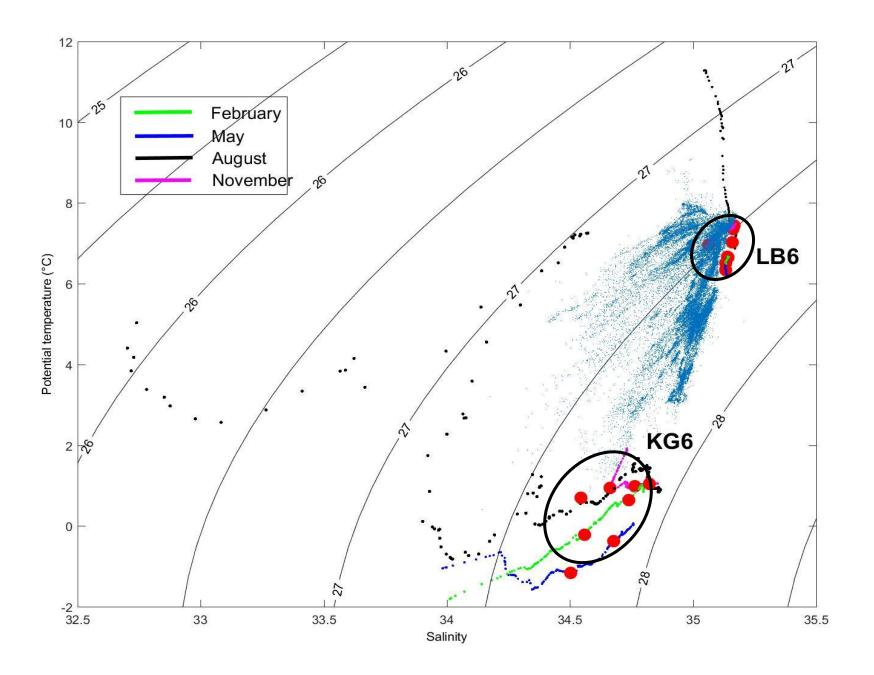
- CTD station
- ★ Current meter station

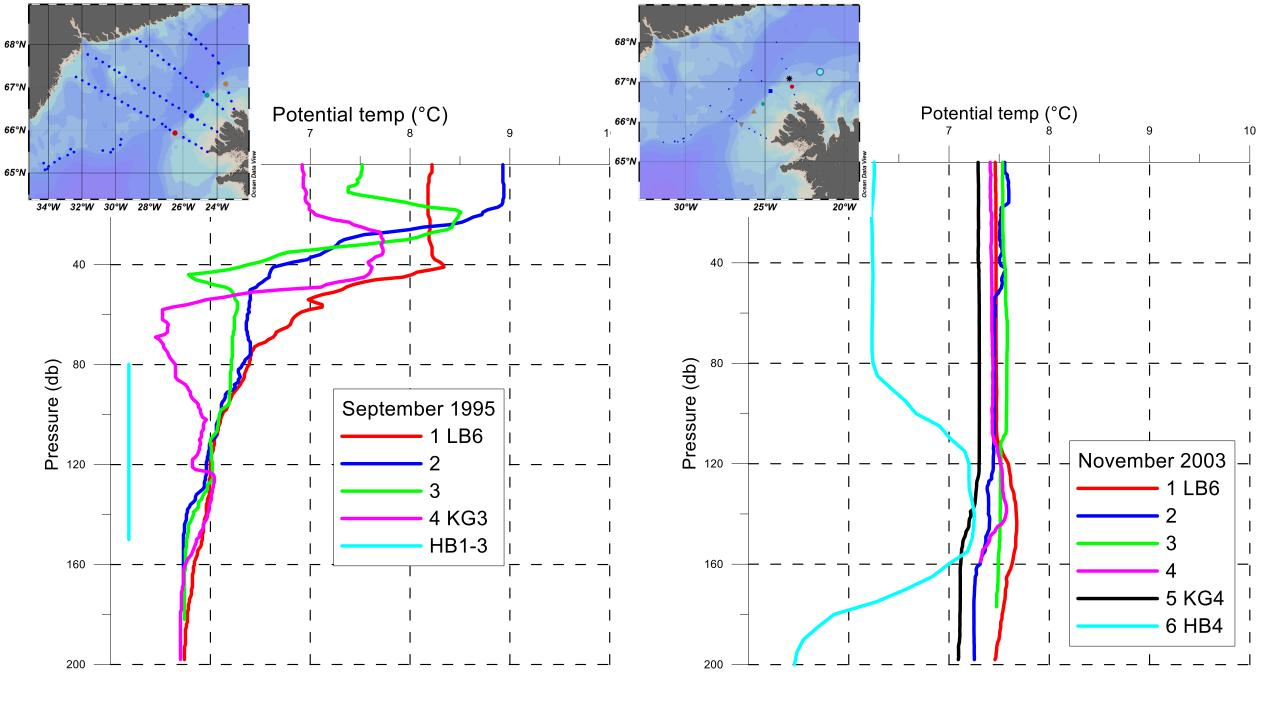


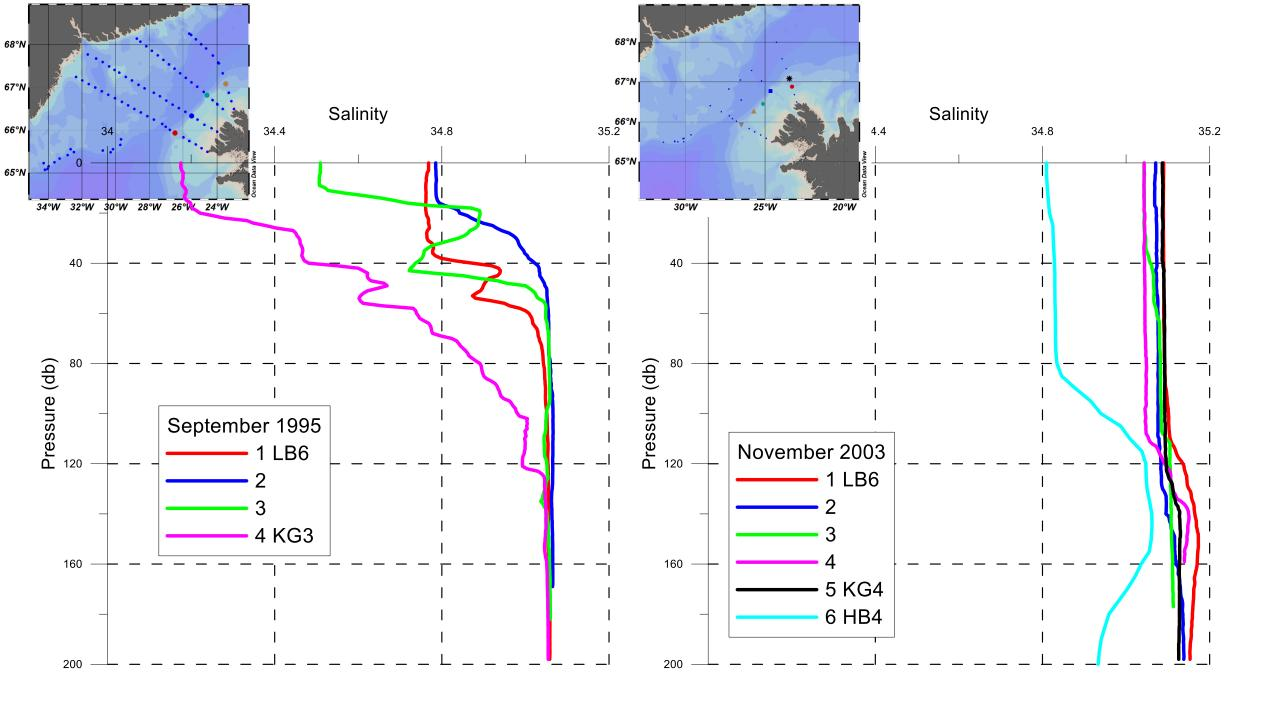


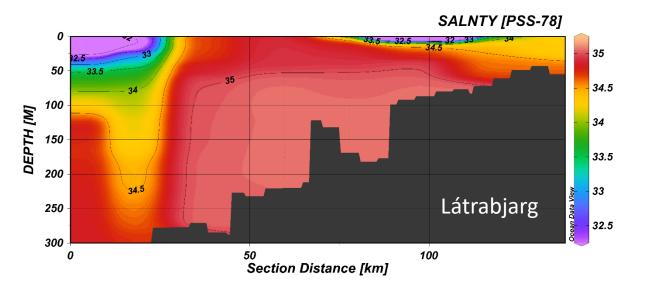


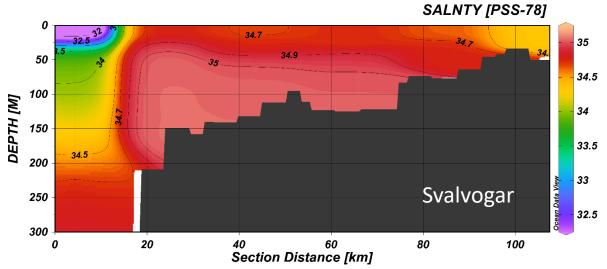


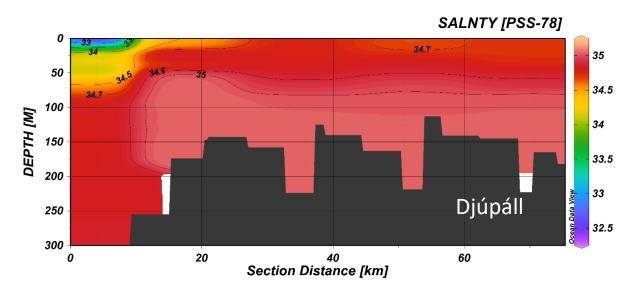


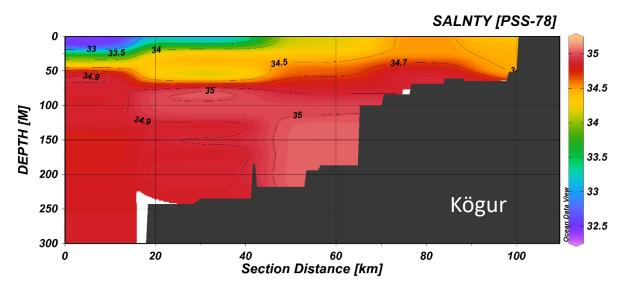


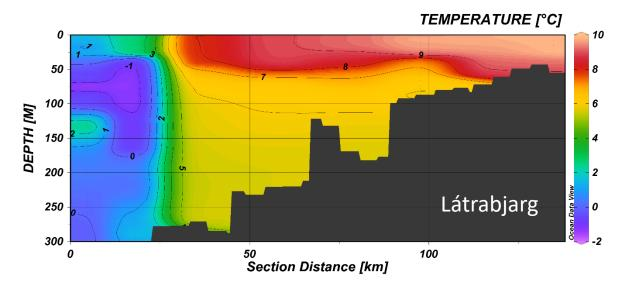


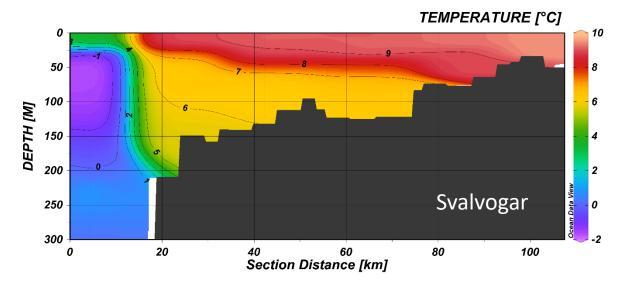


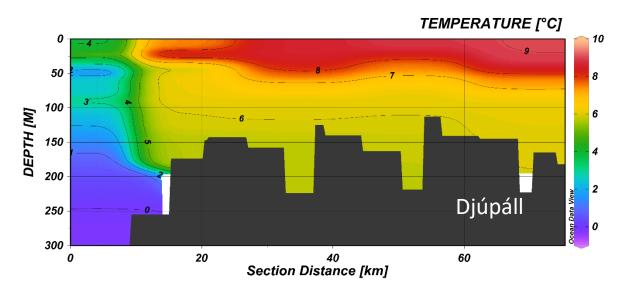


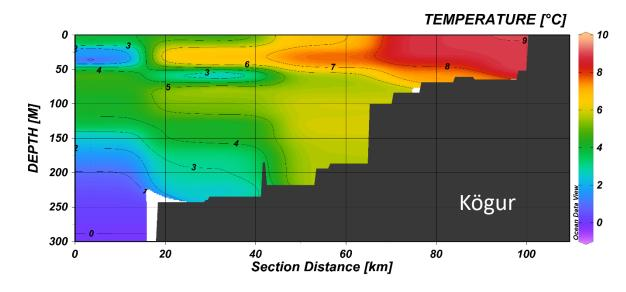


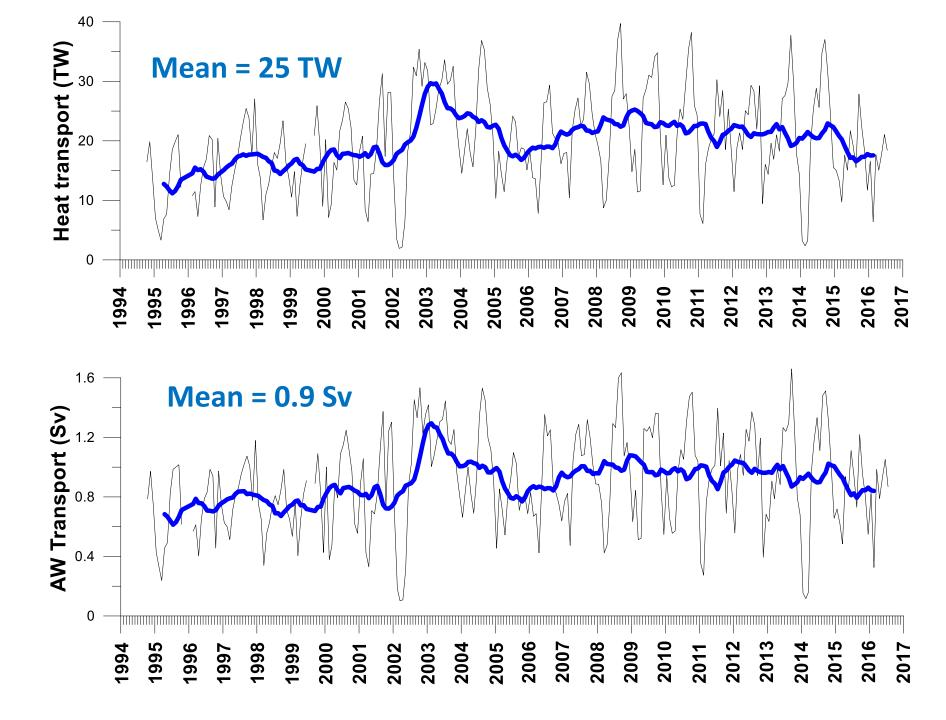


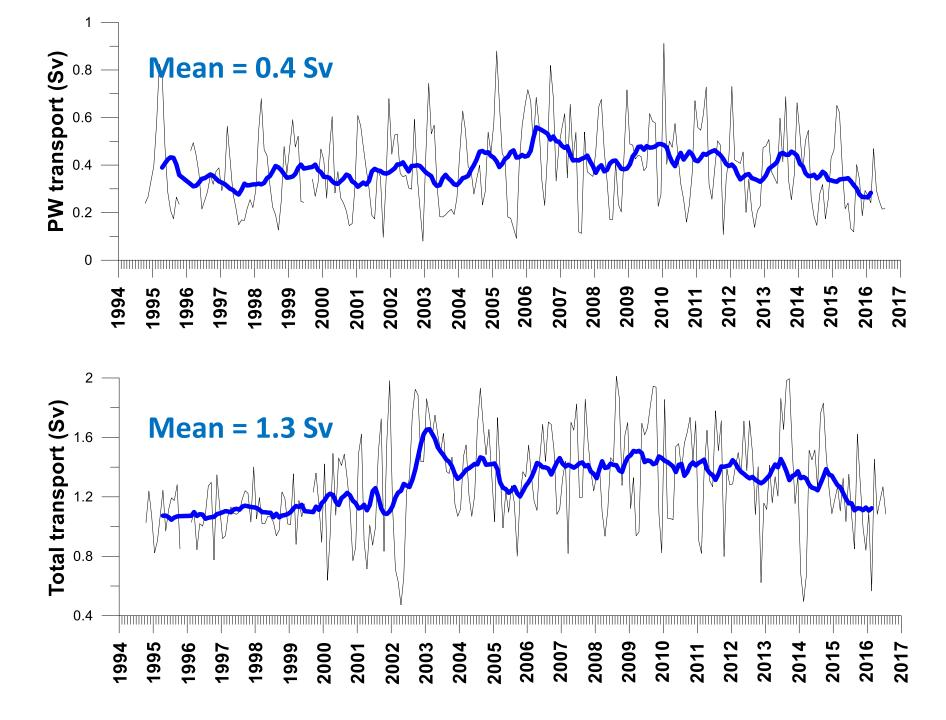





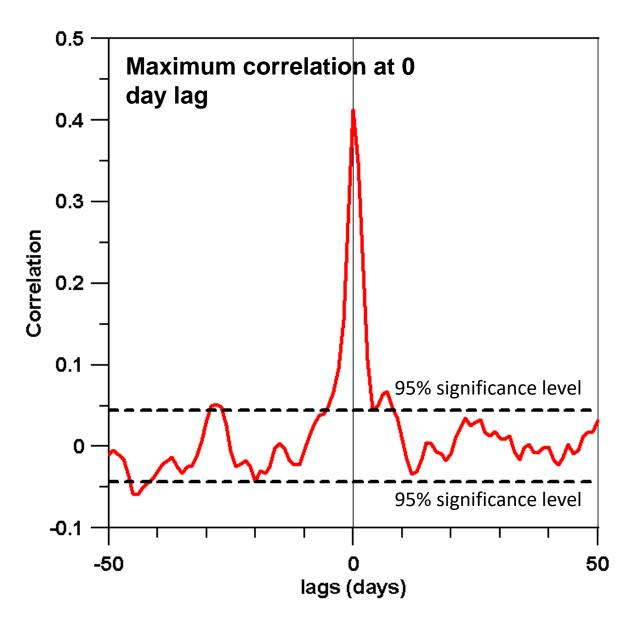




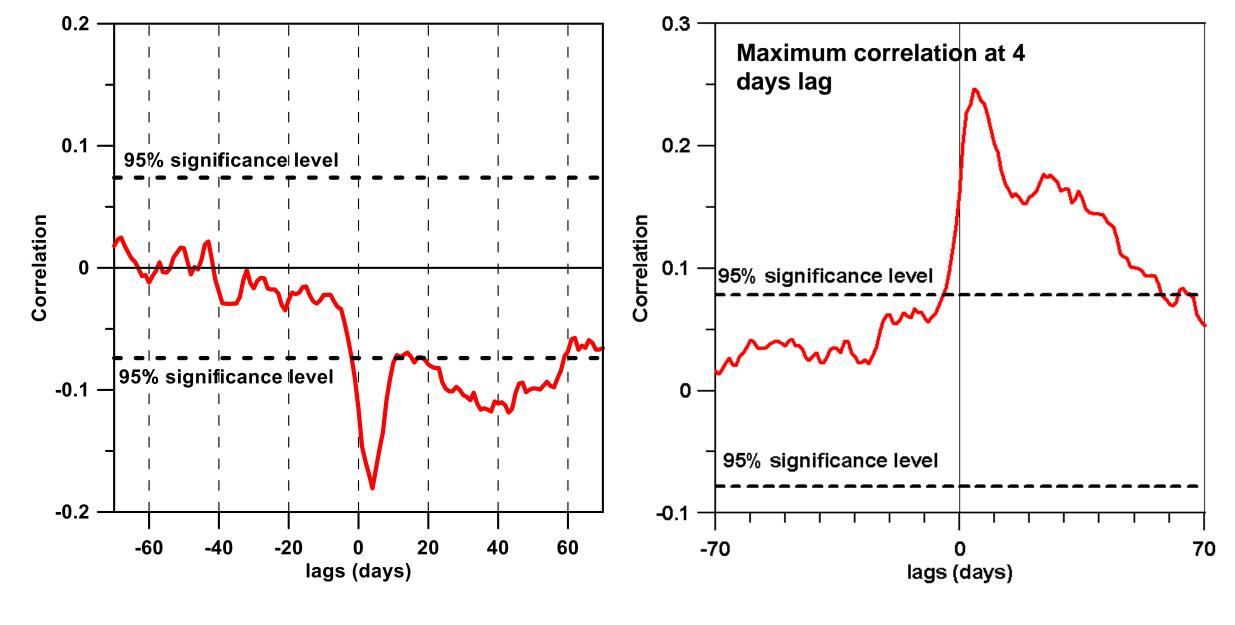




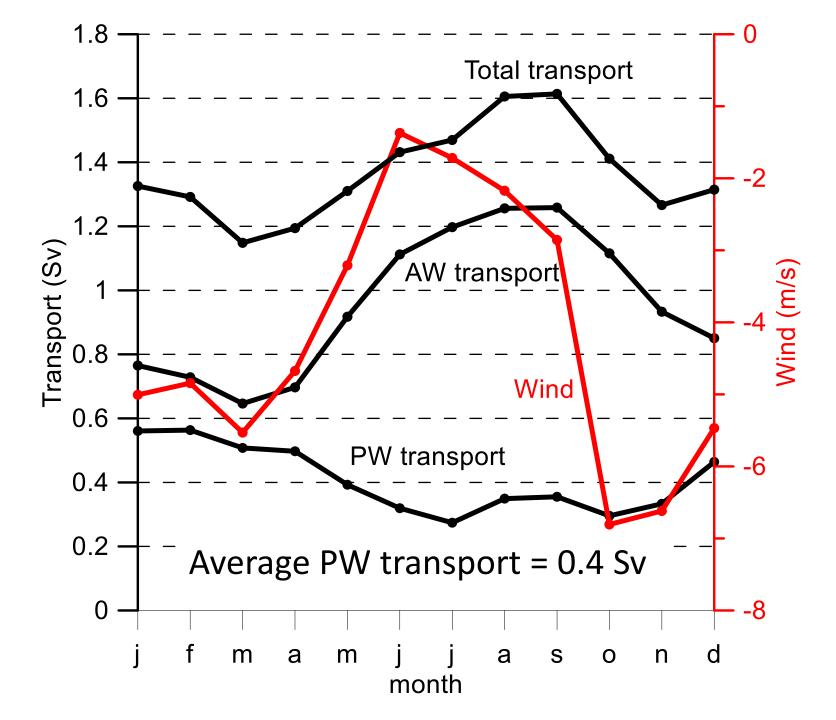


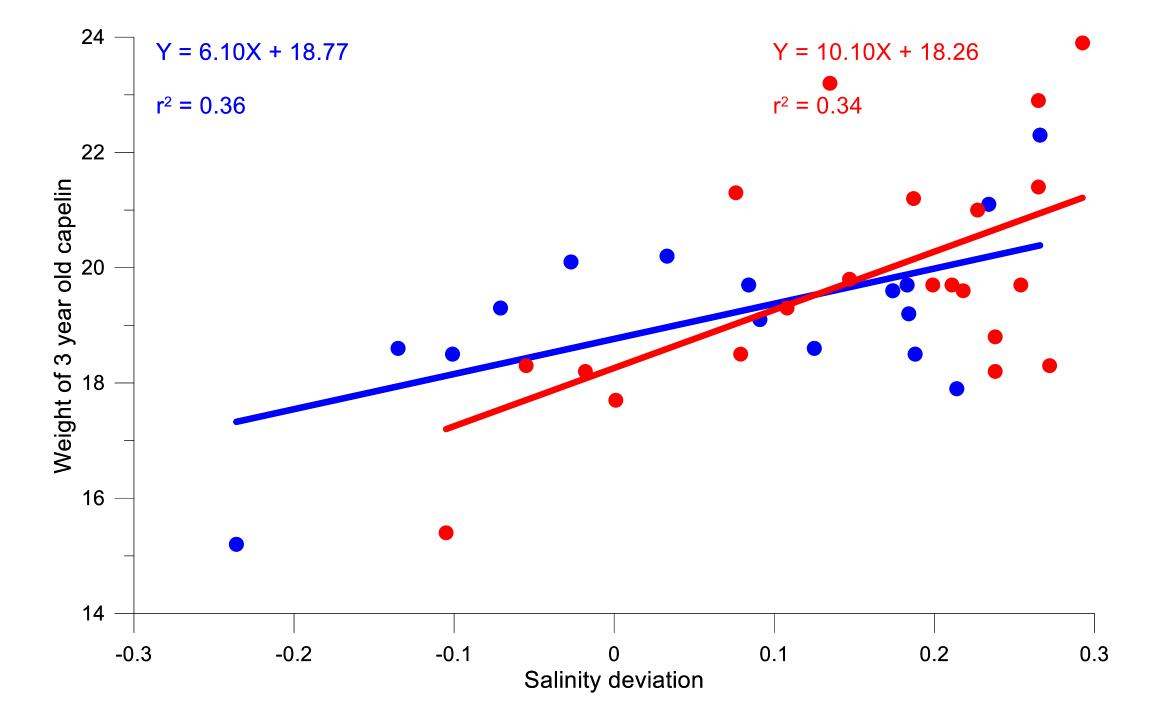


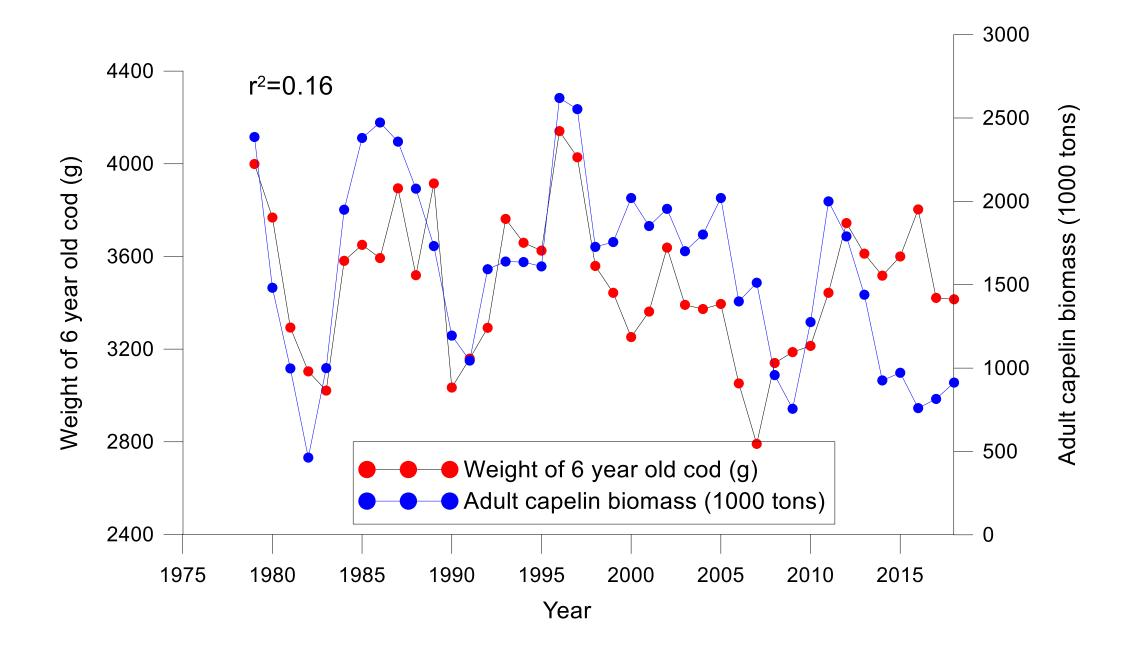
Lagged correlation between the daily E-W component of the current at HBII at 80 m depth and the north-south component of the wind at 67.5°N and 22.5°W for the period 1999-2010.




Lagged correlation between the daily proportion of PW (left) and AW (right) at HBII and the north-south component of the wind at 67.5°N and 22.5°W for the period 1999-2010.







Conceptual model of the ecosystem in Icelandic waters



Astthorsson and Vilhjálmsson (2002)