

D3.2b: Case Studies on Effects of Hydrography and Oceanography on North Atlantic VME Biodiversity and Biogeography ATLAS 4th General Assembly

Authors of D3.2: Lea-Anne Henry (lead of D3.2) and Patricia Puerta

Contributors: (in alphabetical order): Oliver Ashford, Barbara Berx, Graham Bird, Jordi Blasco, Michael Bonsall, Angelika Brandt, Marina Carreiro-Silva, Laurence H. De Clippele, Carlos Domínguez-Carrió, Christopher Barrio Froján, Albert Fuster, Konstantinos Georgoulas, Sarah Gerken, Cristina Gutiérrez-Zárate, Dierk Hebbeln, Lea-Anne Henry, Tammy Horton, Ellen Kenchington, <u>Georgios Kazanidis</u>, Andrew Kenny, Guillem Mateu, Telmo Morato, Ángela Mosquera, Francis Neat, Dick van Oevelen, Covadonga Orejas, Patricia Puerta, Berta Ramiro Sánchez, Olga Reñones, Jesús Rivera, Jose Luis Rueda, Yaiza Santana, Karline Soetaert, Javier Urra, Johanne Vad, Pedro Vélez-Belchí, J Murray Roberts, Alex Rogers



This project has received funding from the European Union's Horizon 2020 research and innovation programme under grant agreement No 678760 (ATLAS). This output reflects only the author's view and the European Union cannot be held responsible for any use that may be made of the information contained therein.



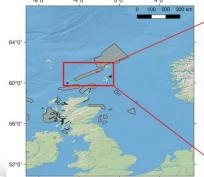
1) Faroe-Shetland Channel (north-east Atlantic UK). Biodiversity of deep-sea sponge grounds in relation to oceanographic and anthropogenic activities

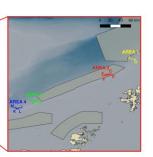
Authors: Georgios Kazanidis, Johanne Vad, Lea-Anne Henry, Francis Neat, Barbara Berx, Konstantinos Georgoulas, J Murray Roberts

Aim: Quantify effects of changing oceanic conditions and human activities on the richness and composition of deep-sea sponge aggregations

Methods:

- Analysis of 465 high-quality images from towed camera
- Transects inside and outside the FSC Nature Conservation Marine Protected Area
- Sponge morphotype composition, sponge density and body-size distribution
- Environmental conditions: Type of substrate, depth, temperature, salinity
- Human activities: Demersal fisheries





Area of study: Camera transects inside and outside the FSC NC MPA



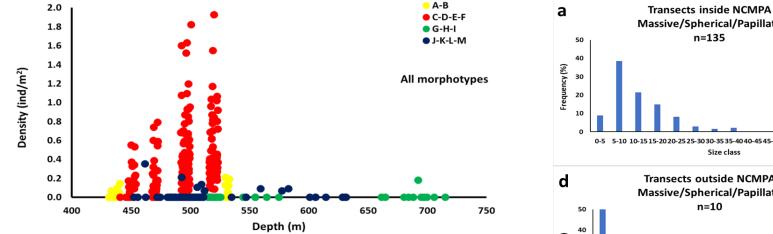
Deep-sea sponge aggregations inside the FSC NC MPA



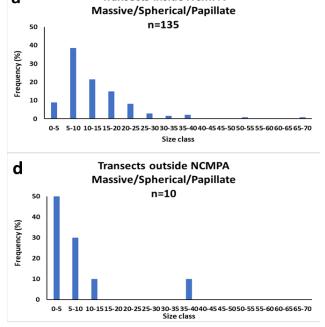
www.eu-atlas.org

Main findings/conclusions

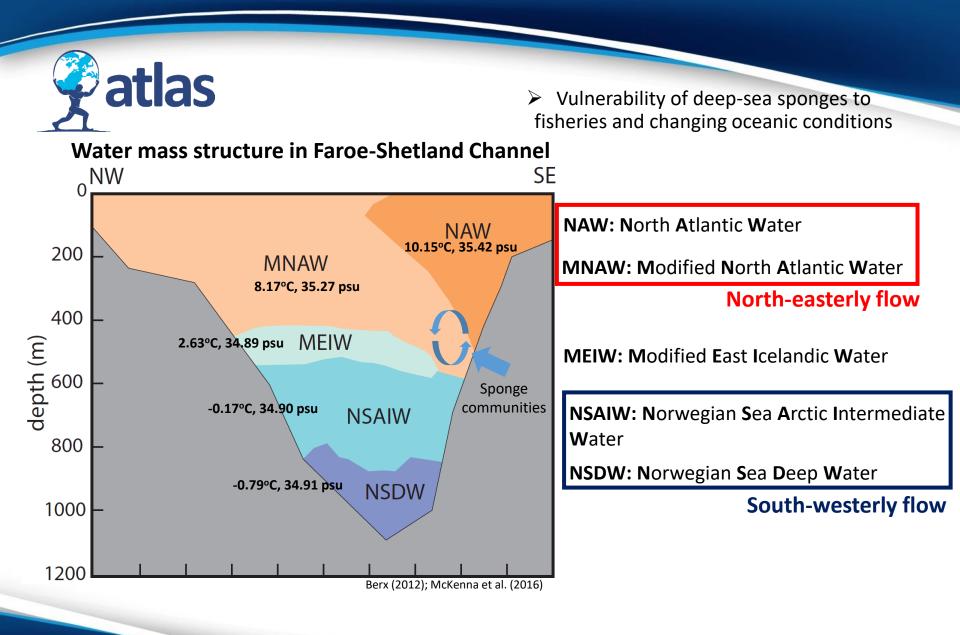
- > Dense sponge aggregations were within a narrow bathymetric zone inside the FSC NCMPA
- Higher number of sponge-size groups inside than outside the FSC NCMPA



Contribution of parameters in explaining sponge density variation: Fisheries (29.8%), type of substrate (12%), salinity (4.9%), temperature (1.1%)



Kazanidis et al. (2019) - Frontiers in Marine Science





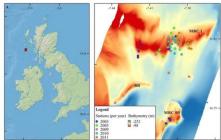
2) Mingulay Reef Complex (north-east Atlantic UK). Impacts of North Atlantic Oscillation and gyre dynamics on cold-water coral reef biodiversity and biogeography

Authors: Georgios Kazanidis, Lea-Anne Henry, Johanne Vad, Laurence H. De Clippele, J Murray Roberts Acknowledgments: Sam Jones, Clare Johnson, Mark Inall

Aim: Quantify effects of the North Atlantic Oscillation relative to spatial variability in seafloor terrain on cold-water coral reef communities in Scotland

Methods:

- Analysis of benthic samples (Van Veen grab) (78 stations, 2003-2011)
- 14 Phyla, 343 taxa
- Spatial gradients: Depth, slope, northness, eastness, ruggedness, fine-scale bathymetric position index, macrohabitat, maximum current speed, average current speed
- Temporal gradients: Previous and same-year North Atlantic Oscillation Index (NAOI)



Mingulay Reef Complex (a) and sampling stations (b)



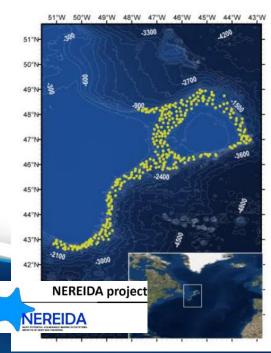


3) Flemish Cap and continental slope (northwest Atlantic, High Seas). Effects of sea temperature, food availability, and currents on macrofaunal species and phylogenetic diversity relative to fishing pressure and biogenic VME habitats

Author: Alex Rogers

Contributors: Oliver Ashford, Andrew Kenny, Christopher Barrio Froján, Michael Bonsall, Tammy Horton, Angelika Brandt, Graham Bird, Sarah Gerken

Aim: Investigate the physical and anthropogenic (fishing) factors driving the structure of deep-sea benthic communities in an area of the High Seas



Box corer deployment locations (yellow dots, n=312) and bathymetry in the Northwest Atlantic (depth range: 582-2294 m)

Macrofauna (sediment samples)

Bathymetry [depth, slope, aspect, seafloor rugosity, bathymetric position index (BPI)]

Physical oceanographic variables (temperature, salinity, current speed)

Seafloor sediment particle size (percentage clay/silt/sand)

Carbon availability [percentage inorganic, organic and total carbon, surface chlorophyll-a and particulate organic carbon (POC) concentrations]

Fishing intensity [(vessel monitoring system (VMS) signal density and total trawl length per km²)]



Conclusions

- Environmental parameters rather than interspecific interactions largely drive the biodiversity and structure of macrofaunal communities at bathyal depths on the NW Atlantic slope
- Seabed trawling has a complex effect on sediment macrofaunal communities, potentially increasing abundance and biomass but reducing the phylogenetic and functional diversity of communities. Trawling potentially selects specific taxa able to survive in conditions where there is physical disturbance (e.g. capitellid polychaetes)
- > Benthic community structure may be extremely sensitive to changes in sea temperature
- The presence of VME taxa, specifically sponges, have a significant and positive effect on many biodiversity measures associated with macrofaunal communities on the NW Atlantic slope.



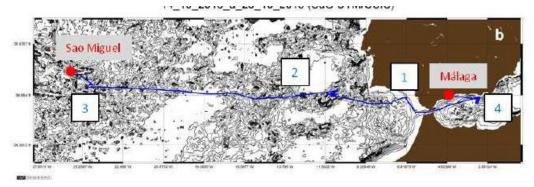
4) Alborán Sea to the Azores: influence of water-mass properties on VME biodiversity and biogeography

Authors: Covadonga Orejas, Patricia Puerta, Ángela Mosquera, Olga Reñones, Carlos Domínguez-Carrió, Jordi Blasco, Albert Fuster, Marina Carreiro-Silva, Jose Luis Rueda, Javier Urra

Contributors: Cristina Gutiérrez-Zárate, Guillem Mateu, Telmo Morato, Jesús Rivera, Yaiza Santana, Pedro Vélez-Belchí

Acknowledgements: Ricardo Aguilar, Álvaro Altuna, Manuela Ramos, Íris Sampaio

Aim: To identify at what degree oceanographic parameters (MOW) shape the distribution patterns of species

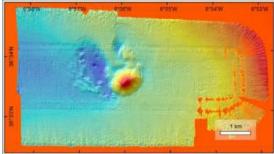




Second leg of MEDWAVES cruise starting in São Miguel (Azores) and finishing in Málaga (Spain)

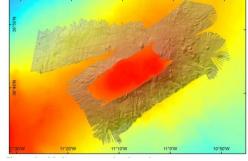


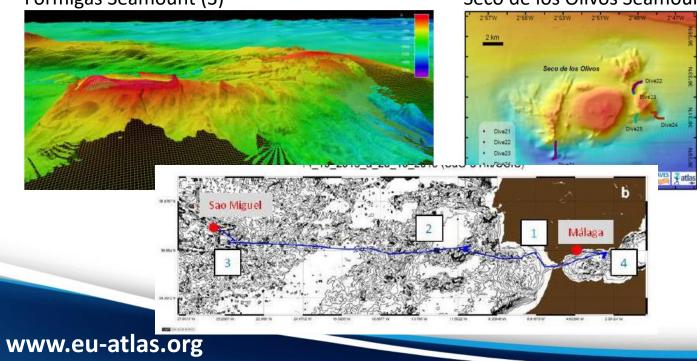




Formigas Seamount (3)

Ormonde Seamount (2)





Seco de los Olivos Seamount (4)





Coral garden dominated by Acanthogorgia sp.

Seco de los Olivos/Gazul Mud Volcano

- Most of the VME taxa inhabited areas bathed entirely by Mediterranean Outflow Water (MOW)
- Flabellum sp. and Acanthogorgia spp. varied with only small variations in O₂

Formigas Seamount

- High VME diversity was noted in areas bathed by MOW
- Effects of O₂ were pronounced for Lophelia pertusa and Acanthogorgia hirsuta
- Salinity had strong effects on abundances of Acanthogorgia hirsuta, Narella bellissima and N. versluyi

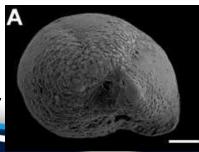


Coral garden dominated by Narella bellissima

Seco de los Olivos – Formigas Seamount foraminiferal communities

Relative abundance of the sinistral forms of the planktonic species Globorotalia truncatulinoides reached maximum values in Mediterranean (Saco de los Olivos; 94%) decreasing towards Atlantic (Formigas; 36%); adequate indicator of the Mediterranean influence in the Atlantic.





Globorotalia truncatulinoides. Sinistral form. Scale bar: 100 μm.



5) Davis Strait, Rockall Bank, Azores: effects of organic matter supply on VME biodiversity

Authors: Lea-Anne Henry, Laurence de Clippele, Dick van Oevelen, Berta Ramiro Sánchez, Karline Soetaert

Contributors: Ellen Kenchington, Dierk Hebbeln (for VME data supplied to the ATLAS WP3 Data Call)

Aim 1: To quantify the importance of particulate organic carbon (POC) on VME indicator taxa richness across three ATLAS Case Studies: Davis Strait, Rockall Bank, Azores

Data sources for VMEs: OBIS, ICES WGDEC, NOAA, literature, ATLAS's Data Call for VME records (WP3)

Estimated (POC) flux to seabed was extracted from Sweetman et al. (2017)

Gaussian Mixture Models grouped areas in each of the case studies in classes of low, medium and high POC flux









GMM class means for daily POC flux in each Case Study area.

Case Study	Low POC class mean (mg C m ⁻² d ⁻¹)	Medium POC class mean (mg C m ⁻² d ⁻¹)	High POC class mean (mg C m-2 d-1)
Rockall Bank	2.189	3.219	88.288
Azores	0.672	0.873	1.053

Conclusions

- POC class had statistically significant effects on VME indicator taxa richness only in the Azores, the case study with the lowest daily POC flux
- VME indicator taxa richness did not exhibit any strong or significant trends related to POC flux in Davis Strait or Rockall Bank



5) Davis Strait, Rockall Bank, Azores: effects of organic matter supply on VME biodiversity


Aim 2: To quantify the role that organic matter (OM) supply plays in structuring biodiversity of non-scleractinian corals in Logachev Mound (Rockall Bank)

Analysis of video material ("James Cook" JC073 Research Expedition)

Numerical model was used to infer the organic matter supply for the Logachev mound province at Rockall Bank (Mohn et al. 2014)

- > Diversity and evenness of octocorals and black corals decreased with increasing OM supply
- Density of these corals positively increased with higher OM suggesting that some coral taxa may thrive and even dominate in areas with very high OM levels

(A) Leiopathes sp. (B) Parantipathes sp. 1 (white arrow) with two crinoids attached to the top (red arrow) (C) Parantipathes sp. 2
(D) Trissopathes sp. 1 (white arrow) Bathypathes sp. (yellow arrow)



Template developed by AquaTT





Georgios Kazanidis University of Edinburgh georgios.kazanidis@ed.ac.uk

Project Contact Details:

Coordination: Professor Murray Roberts <u>murray.roberts@ed.ac.uk</u> Project Office <u>EU-Atlas@ed.ac.uk</u> Communication & Press: <u>atlas@aquatt.ie</u>

Follow us: @eu_atlas f @EuATLAS <u>www.eu-atlas.org</u>



This project has received funding from the European Union's Horizon 2020 research and innovation programme under grant agreement No 678760 (ATLAS). This output reflects only the author's view and the European Union cannot be held responsible for any use that may be made of the information contained therein.