

FOREWORD

UNIVERSITY OF TWENTE.

Good health and well-being, decent work and economic growth, and reduced inequalities are three of the seventeen Sustainable Development Goals adopted by the United Nations in 2015. Despite certain progress, these goals are still out of reach for many population groups, especially refugees. At the same time, displacement scenarios become increasingly complex, and the scale of forced displacement of people will only grow in the future. This calls for new, creative strategies for supporting the displacees, and special attention should be paid to refugee children and youth, a particularly vulnerable community.

Research into the support strategies for refugees suggests the importance of places and activities that instill a sense of competence and autonomy, and provide opportunities for education, social interaction, restoration, and recreation. This brochure aims to draw attention to an activity that uniquely combines all of these components — namely, place-based, outdoor citizen science.

Indeed, place-based citizen science provides space for personal development and learning, for meeting like-minded people, for doing something useful for the local community. Importantly, it encourages deep interaction with the environment, enriching the image of the city with new meanings, emotions, and affective ties. It thus contributes to place attachment, which is known to be closely linked with the physical and emotional well-being of refugees.

While citizen science with vulnerable communities remains a resource-intensive endeavor, we share a vision that the efforts are largely outweighed by the multiple transformative effects of such projects. With this brochure, we hope to inspire you to think the same!



Ekaterina Egorova
Rangers Twente Projects
Principle Investigator,
Geographic Citizen Science Researcher,
University of Twente



Kateryna Miller Rangers Twente Projects Community Manager



Rachel Pateman
Map4Rec Project Advisor,
Researcher,
University of York

// CITIZEN SCIENCE WITH REFUGEE YOUTH

CONTENT

ABOUT THIS REPORT

PAGE 1

WHAT IS CITIZEN SCIENCE?

PAGE 3





RANGERS TWENTE PROJECTS

PAGE 5

WATER
RANGERS
2022

MAPPING FOR RECREATION 2023

IMPACT

PAGE 7













REFLECTIONS

PAGE 10



ABOUT THIS BROCHURE



Citizen science – public participation in scientific projects – is becoming a very popular activity today. In The Netherlands, we have seen the establishment of the Citizen Science Nederland (CS-NL) network in 2022. An increasing number of projects give voice to communities and address problems put forward by citizens, making our cities more inclusive and sustainable.

This brochure describes the pioneering experience of Rangers Twente, focussing on the multifaceted benefits for its participants. It also includes reflections and recommendations for organizations and municipalities, promoting citizen science as a unique therapeutic and empowering activity.

However, citizen science today still does not reach the wider population, leaving aside places and groups of the population whose lives could benefit most from the activities. One example of such systematically excluded groups is refugees and temporarily displaced youths.

"Rangers Twente" is a unique citizen science community created for temporarily displaced children (aged 8-14) from Ukraine. Initiated at the University of Twente in the summer of 2022, it has been growing rapidly ever since, showing its high relevance for society. In the summer of 2024, this includes members from all major cities in Twente, a region in the Overijssel province in the Netherlands.

We hope to inspire you to think of citizen science as a unique therapeutic space that contributes to the resilience of our communities and ecosystems alike.



WHAT AWAITS YOU ON THE PAGES AHEAD

The "Rangers Twente" community was shaped to engage refugee children and youth from Ukraine in the active exploration of their new home environment as part of scientific projects during summer vacations. Apart from providing insights into the refugee youth's perception and use of urban spaces, it aimed to provide them with a space for the restoration of basic needs.

In "Water Rangers" (the summer of 2022), 17 children from a refugee facility in the city of Almelo explored the biodiversity and attractiveness of 57 local lakes, rivers, and canals. In "Mapping for Recreation - Map4Rec" (the summer of 2023), 74 children from refugee facilities in 6 cities in Twente explored and mapped 101 places for sports and recreation.

Our key objective is to showcase the multifaceted nature of place-based citizen science. Apart from collecting valuable data on youth's perception and use of urban spaces, such projects allow participants to gain new knowledge and skills, restore key basic needs such as autonomy and sociality, and explore and gain first-hand, embodied knowledge of the new surroundings.


The brochure defines citizen science and its benefits in general, followed by a detailed description of "Water Rangers" and "Map4Rec". It then focuses on the results of interviews and focus groups, where participants shared their experiences in the projects, followed by the project team's initial observations and recommendations.



Citizen science is a public engagement in the scientific process. Citizen science projects are very diverse: in some, members of the public only help to collect data, in others, they help to identify important research questions.

Geographic citizen science has a strong geospatial component. The increasing availability and democratization of geospatial technology allow to collect geo-referenced data at an unprecedented scale.

Place-based citizen science is a type of geographic citizen science where participants closely interact with certain locations — for example, monitor a beach, or a park.



Anyone with a smartphone can share a wealth of information on the environment, whether grounded in their perceptions and unique experiences with places (e.g., the perceived attractiveness of places) or measured with sensors (e.g., the level of noise or pollution).

BENEFITS OF CITIZEN SCIENCE

Geographic citizen science empowers communities to address diverse issues in their local environments, but also brings multifaceted benefits to its participants.



empowers communities to raise and solve diverse issues in their local environments



allows for multiple forms of sociality – meeting like-minded people, sharing what one sees and learns, and building new connections



provides opportunities for personal development and learning, increases participants' self-efficacy through new knowledge and skills



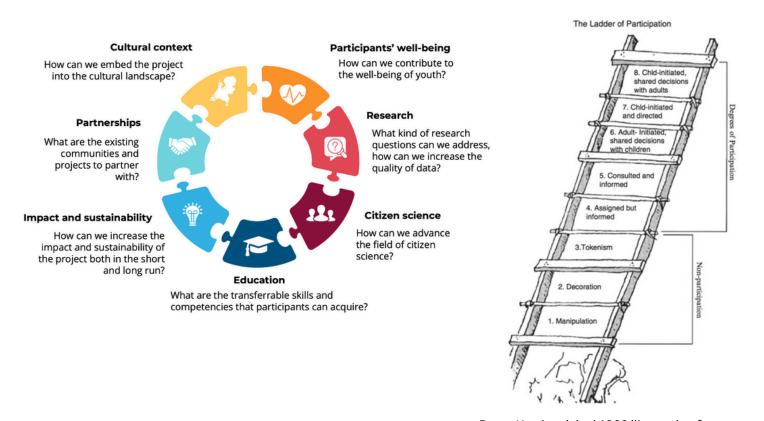
strengthens connections between people and nature, and provides physical and emotional benefits from exposure to nature



contributes to place attachment, enriching participants' images of cities with new emotions and meanings ...and so many more!



The design wheel of "Rangers Twente" had several important "spikes". Apart from addressing research questions related to inclusive urban planning (broadly, exploring how refugee youth perceive and engage with places), we aimed to address the basic needs of newly arrived children, introduce them to the local context, and provide space for new knowledge and skills. It was also important to us to design the projects in a way that would allow children to be actively engaged in decision-making, positioning "Rangers Twente" at steps 5 and 6 on Roger Hart's ladder of participation [1].



Roger Hart's original 1992 illustration from Children's Participation: From Tokenism to Citizenship

RANGERS TWENTE OVERVIEW

WATER RANGERS, 2022

17
participants

21 days

80 fieldtrip hours

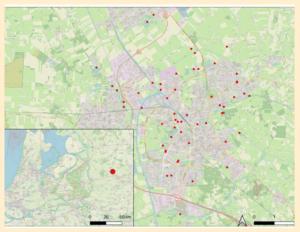
57data points

Exploring urban blue spaces, taking measurements of water quality, filling in individual protocols on place attractiveness, designing a healthy urban blue space. In partnership with Natuur en Milieu.



Almelo

<u>Click here to read the project</u>
<u>report</u>



The 57 urban blue locations visited during the Water Rangers project

MAPPING FOR RECREATION (MAP4REC), 2023

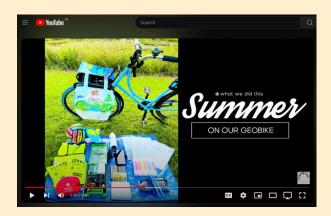
74
participants

3 months

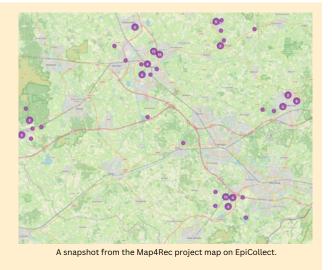
160 fieldtrip hours

101 data points

Exploring and mapping public places for sports and recreation using the EpiCollect application to enter observations on possible activities, perceived place safety and attractiveness, together with sensorbased measurements (e.g., temperature); designing an inclusive recreation spot.



<u>Click here to watch a short</u> <u>video about the project</u>



<u>Click here to explore the</u> <u>project map</u>



Almelo, Boekelo, Vriezenveen, Oldenzaal, Holten, Tubbergen

WATER RANGERS, 2022



MAPPING FOR RECREATION, 2023



01

Introduction and training

Micro-module: Geospatial data collection



02

Co-creation

Co-creation of data collection protocols and project activities



Fieldwork

03

Data collection



Data analysis

04

Making maps, prototyping an inclusive place for recreation

Micro-module: Map making with QGIS

Micro-module: Design Thinking



Closing event

05

Presentation of maps, prototypes, and art projects at the closing event





















Oekraïense kinderen hele zomer druk met specialistisch veldonderzoek voor UT

// CITIZEN SCIENCE WITH REFUGEE YOUTH

IMPACT



SDGs addressed within the Rangers Twente projects:



Make cities and human settlements inclusive, safe, resilient and sustainable.

Understanding refugee youths' patterns of recreation and perceptions of public spaces for recreation; youths as co-researchers



Ensure inclusive and equitable quality education and promote lifelong learning opportunities for all.

Providing space for the development of transferrable skills: geospatial literacy, green and digital competencies



Ensure healthy lives and promote well-being for all at all ages.

Providing space for the restoration of basic needs

In what follows, we will focus on impacts highlighted by participants.



Place attachment — an affective bond between people and places — is closely linked with well-being [2]. For refugees, the first step in developing place attachment is place discovery, whereby individuals gain enjoyment and pleasure from an intentional familiarizing with the place. "Rangers Twente" participants report multiple types of platial and spatial knowledge gained during the projects, as well as positive emotions and memories tied to newly discovered places.

Knowledge of how to navigate. In both projects, children spent around 20 hours on fieldwork on bicycles, and also worked with maps and map-based applications. This allowed them to discover and remember landmarks and routes, improving their self-orienting and wayfinding ability in the new city.

Knowledge of how to engage. Lack of knowledge of places, possible activities, and codes of behavior can be a source of the feeling of unease and limited activities among refugees [3]. Newly arrived children typically have little possibility to explore places without the supervision of adults. In "Rangers Twente", children discovered and mapped multiple places for recreation, gaining knowledge of activities by engaging with places, but also by observing local youth (e.g., fishing, or jumping into the water from the bridge).

Affective relationships with places. Both projects provided space for diverse positive emotions and memories at the newly discovered places. Through active play, teamwork, data collection activities, and interaction with residents and project volunteers, the images of the cities were enriched with new meanings for children, which is crucial for place bonding.



When we cycled around during this project, we got to see a lot of places, and I can now more or less self-orient in the city...and find my way home.



I have learned that there are a lot of beautiful spots in the city. One should spend more time in those places, in the nature. We have already found...and put a mental note on a few places, like that one with blueberries.



But of course, all places are different. Each place left some impressions and emotions. In each place there were funny moments, new jokes.





autonomy and competence [4]. The project provided space for the restoration of these needs.

Restoration of self. Participants' reflections on their experience in "Rangers Twent" often contained words such as "joy", "emotions", and "recreation". Many comments related to fun recreational activities (e.g., "we had fun and made jokes", "there were lots of fun moments", "we played a lot", "being in the nature is cool, I've got a suntan"). The projects were compared to an adventure quest iin nature, and one participant thought

it was one of their best summers because of the "Rangers Twente".

Restoration of autonomy. The projects also restored participants' autonomy, allowing them to explore the cities without the supervision of their parent(s). In "Map4Rec", participants also enjoyed a strong decision-making capacity through the co-creation elements of the projects.



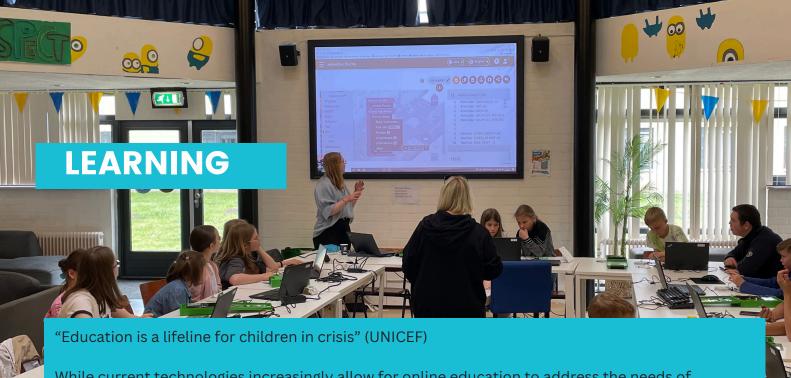
It was cool to go to all those places. I normally don't walk around much, because I am not allowed to walk on my own...
[Before the project]. I had never been beyond [name of store].



At first, I thought it was some summer camp for younger kids...but once we started doing things, like when we had to seal up the sample probe quickly, it got very, very serious...I also felt that we were doing something useful...And the certificates that we have received might help us to get accepted to study ecology in the future, if we would like to.

Restoration of competence. The projects represented a meaningful activity that supported participants' sense of competence. They had a strong feeling that their work mattered and that they helped residents (by collecting litter), the scientific community of ecologists (by collecting data), and the population of The Netherlands (by contributing to the health of the water bodies and nature more generally). Contributing to the community is known to help refugees build their status, but also to leave a mark, a "footprint" in their new environment [3].

CITIZEN SCIENCE WITH REFUGEE YOUTH



While current technologies increasingly allow for online education to address the needs of newly arrived refugee children, initiatives such as "Rangers Twente" can become an important complementary activity taking place in the local natural, social and cultural context.

Place-based citizen science provides space for multiple forms of learning: nature-based learning, challenge-based learning, multidisciplinary curriculum, and co-creation of learning. Participants equally enjoyed learning activities in nature (e.g., learning about aquatic biota), challenge-based learning (designing a healthy and inclusive place for recreation), and more conventional workshops (e.g., programming sensors). "Rangers Twente" thus promote STEM and create a scaffolding for an international network of environmentally-oriented future citizens.



I had been imagining rivers as something "empty"... And then we found all these water animals during the project – I could never imagine there were so many living creatures in the water.



Knowledge, skills and competences developed in the project

Knowledge of Planetary Health and Sustainability

- Water Rangers: Micro-module "Planetary Health", "Aquatic Systems"
- Map4Rec: Micro-module "15-minute city"



Geospatial literacy

- Route planning and navigation during field trips
- First-hand experience with geospatially-enabled data collection applications and data analysis
- Map4Rec: Micro-module "Sensor programming", "Making Maps"

Green Competences

Micro-module "Design Thinking", working on the project challenge (design of a healthy and inclusive place for recreation)

- promoting nature
- supporting fairness
- exploratory thinking
- systems thinking
- collective action
- individual initiative

// CITIZEN SCIENCE WITH REFUGEE YOUTH



displacement have shared challenges, and can provide mutual support. "Rangers Twente" provide opportunities for bonding within the refugee community, but also with the residents.

Friend bonding. Participants got to know each other and strengthened existing relationships during the project. Although they had been residing at the same facility for around three months, some of the "Water Rangers" participants had not known each other before the project, and others had only had fleeting interactions. In "Map4Rec", participants from different cities made friends during joint events (trip to the national park, and the closing event at the university), and maintained friendships after the project.

Community bonding. Participants also commented on multiple social interactions with long-term residents that occurred during field trips — being treated to ice cream by a woman living next to the pond where they were collecting data, being presented with gloves, litter pickers, and water bottles by a municipality employee, or being offered help with wayfinding during the geocaching activity.

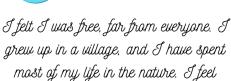


Before the project I had been mostly spending my time at home because all my close relatives had stayed in Ukraine: grandma and grandpa, nieces, and the rest. And somehow I withdrew into myself. When the project started, I more or less opened up and started working in a team. Now I feel like I want to walk more, ride my bike, take part in projects, and not stay at home all the time.





In both projects, participants spent a lot of time in the urban blue and green spaces and visibly enjoyed local flora and fauna. According to the focus groups, children appreciated the tranquility, the beauty of nature, the possibility to explore, climb the trees, pick berries, take nice photographs, but also just sit and relax. For many participants, spending time in nature brought memories of summertime activities in Ukraine, evoked a sense of release and freedom, and held a special meaning.



myself free in nature



I really like that place ... because it is very beautiful. One can just lie under the tree and enjoy the view... And you feel good, you don't want to leave, you don't feel bored, and you like it, you can spend time there... just lie down and relax







REFLECTIONS



Place-based citizen science as a therapeutic and empowering activity

- Place- and nature-based citizen science uniquely combines features of diverse refugee support strategies. For refugee youth, it provides a safe space for outdoor exploration, education, and play. It allows for doing something useful for the local community and ecosystems, interacting with residents while delving into the local socio-ecological context. Place-based citizen science thus represents a genuinely therapeutic activity for refugee youth.
- Participants also acquire skills in working with geospatial tools and data, as well as
 transferable skills related to sustainability, leadership, and teamwork. Citizen science
 raises awareness about current societal challenges and creates a scaffolding for an
 international network of environmentally oriented future citizens who will become
 ambassadors for planetary health in their communities in the future.
- Importantly, citizen science gives voice to the youths, empowering them to
 participate in public life. It promotes their basic needs and rights, ranging from
 education and well-being to spatial justice and participation in the shaping of city
 spaces, as recommended by UNICEF's Child-Friendly Cities initiative.
- Based on our experience, place-based citizen science due to its multifaceted nature — has the power to unite multiple actors who share the same visions and values, including environmental, educational, and volunteer organizations, municipalities, and museums. It leads to the establishment of a transparent and trusting collaboration among diverse stakeholders, united in their commitment to empowering disadvantaged youths.



It takes a village...

Citizen science is a relatively young discipline that grows with breathtaking speed. Given its novelty, conducting citizen science can be a resource-intensive endeavor. This is especially true for pioneering projects that engage vulnerable communities such as refugee youth, where additional language, technological, and societal barriers come into play. We firmly believe, however, that the multiple transformative effects of such projects will largely outweigh the efforts involved in building the infrastructure for more inclusive citizen science. To make such projects sustainable, long-term support for their upscaling is needed. Since place-based citizen science is deeply embedded in the local context, we call local and national authorities to:

- institutionalize place- and nature-based citizen science as a form of a refugee youth support strategy that encourages nature contact, strengthens social structures and integration, and improves longer-term mental and physical health
- institutionalize citizen science as a way of involving refugee youth in public life, develop procedures for making data collected in such projects actionable
- create innovative financing schemes such as co-funding to encourage the uptake of citizen science with vulnerable youth
- develop the digital infrastructure such as online platforms with information on stakeholders and initiatives — to facilitate collaboration and collective action, thus amplifying the impact of such projects through the sustainable use of resources and societal cohesion

Citizen science with refugee youth should be seen as a support strategy that promotes nature contact and protection, leads to place discovery, strengthens social structures, and improves longer-term mental and physical health



References

- [1] Hart, Roger. "Children's participation: from tokenism to citizenship". 1992. Florence, UNICEF Innocenti Research Centre 66 (1992).
- [2] Albers, Thomas, Silvia Ariccio, Laura A. Weiss, Federica Dessi, and Marino Bonaiuto. "The role of place attachment in promoting refugees' well-being and resettlement: A literature review." International journal of environmental research and public health 18, no. 21 (2021): 11021.
- [3] Rishbeth, Clare, Dominika Blachnicka-Ciacek, and Jonathan Darling. "Participation and wellbeing in urban greenspace: 'curating sociability' for refugees and asylum seekers." Geoforum 106 (2019): 125-134.
- [4] Sampson, Robyn, and Sandra M. Gifford. "Place-making, settlement and well-being: The therapeutic landscapes of recently arrived youth with refugee backgrounds." Health & place 16, no. 1 (2010): 116-131.

Further sources

- 1.Egorova, Ekaterina, and Crystal Bae. "The image of the city by temporarily displaced children: how place-based citizen science contributes to place discovery." In 4rd International Symposium on Platial Information Science, PLATIAL 2023, pp. 29–38. 2023. https://doi.org/10.5281/zenodo.8286261.
- 2. Teurlincx, Sven, Rosan van Halsema, Alexandra SM Deffner, Louise Willemen, and Ekaterina Egorova. "Capturing elements of the Nature Futures Framework through in situ place descriptions: an empirical study in urban blue locations." In 4rd International Symposium on Platial Information Science, PLATIAL 2023, pp. 5-13. 2023. https://doi.org/10.5281/zenodo.8286255.
- 3. Egorova, Ekaterina, and Javier Martinez. "Exploring Ways for Assessing Impact of Place-based Citizen Science on Subjective Wellbeing of Refugee Youth." Zenodo, 2 November 2023. https://doi.org/10.5281/zenodo.10891538.
- 4. Egorova, Ekaterina. "Water Rangers Twente Project Report." Zenodo, 15 January 2023. https://doi.org/10.5281/zenodo.12534054.



<u>Article</u> in Tubantia (in Dutch), accessible after free registration.

veldonderzoek voor UT



These projects are a result of a collective effort and we extend a kind thank you to:

- Participants for their enthusiasm
- Participants' parents and volunteers for chaperoning field trips, and being a receptive audience at the closing events, with a special thank you to Marina and Aleksandr Shapovalov
- Managers and staff of refugee facilities in Twente, for supporting the project in multiple ways, with a special thank you to Mark Paalman
- Rosan van Halsema from Natuur en Milieu and NIOO-KNAW, Verena Witte from Re:edu, Karin van den Driesche from KADEN DESIGN, Jasmin Dubbink and Merel van den Toorn from M-pact, Simone Wesselink from Dol op Bouwen, and Javier Martinez from the University of Twente for a very fruitful collaboration
- Louise Francis from Mapping for Change for inspiration and support throughout the Map4Rec project
- Mirjam Zegers from UNICEF Nederland for attending the closing event of the Map4Rec project and providing encouraging feedback
- And all the residents of Twente whom we met during the projects, for their interest and friendliness



Water Rangers Twente was funded by the "Towards the Geographic Citizen Science Hub" Ingenuity Project of the Faculty of Geo-Information and Earth Observation at the University of Twente, project number 11492406-14.



MAP4REC was supported by IMPETUS. IMPETUS is funded by the European Union's Horizon Europe research and innovation programme under grant agreement number 101058677. Views and opinions expressed are, however, those of the authors only and do not necessarily reflect those of the European Union or the European Research Executive Agency (REA). Neither the European Union nor the granting authority can be held responsible for them.

We thank you for your continued support in our efforts to make our cities and communities more inclusive and resilient

Geo and place-based citizen science provides multifaceted benefits to communities and ecosystems alike. Yet today, it does not engage evenly across all sectors of society, leaving aside places and communities whose lives could benefit most from its activities. Together we ensure that place-based citizen science is inclusive and contibutes to resilient cities. Join us on this journey, hop on our GeoBike!

GEO CITIZEN SCIENCE

for resilient communities and ecosystems



Contact

Dr. Ekaterina Egorova Geo Citizen Science Researcher University of Twente Enschede THE NETHERI ANDS

e.egorova@utwente.nl aeocitizenscience.ora

Follow us on Instagram @geocitizenscience

