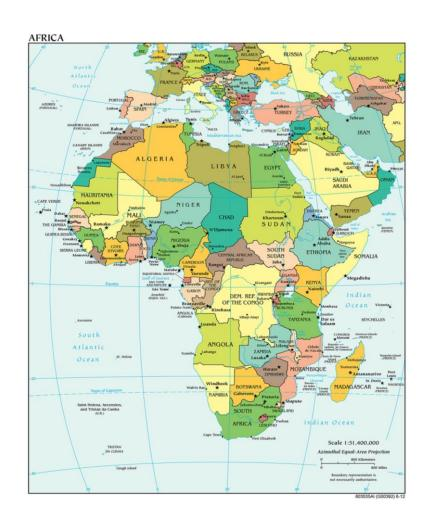
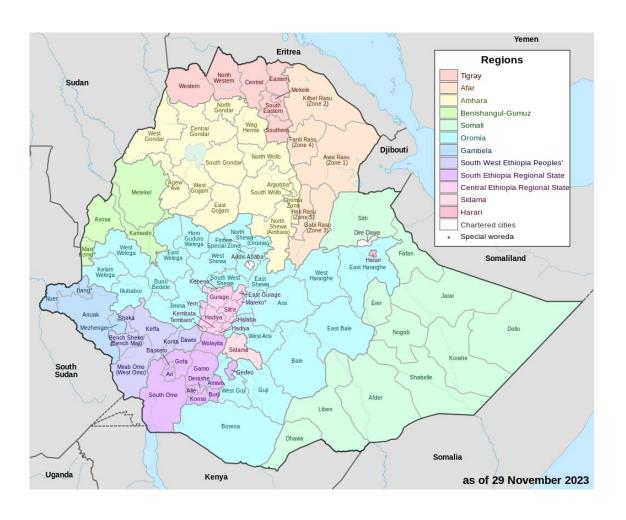
# Guji Societal Practices and Astronomy

Dr Elfneh Bariso


Prof Kevin Walsh

## The Guji Region





## The Guji People



A Guji song https://www.youtube.com/watch?v=VW7luOqzBSc




## Guji Societal Practices and Astronomy

Passing Down Astronomical Knowledge in Guji Culture

Guji astronomical knowledge is deeply embedded in their cultural traditions and practices.

Oral traditions and storytelling play a crucial role in the intergenerational transmission of this knowledge



## Myths, beliefs, rituals



Elders share stories and myths that explain the significance of celestial objects, such as the sun, moon and stars, in Guji beliefs and worldview.

These stories are often woven into cultural rituals, festivals and everyday life, ensuring the continuous engagement with and understanding of astronomical phenomena.

## Indigenous education/ training



Practical skills and observations related to timekeeping, seasonal changes, and agricultural practices are also passed down through hands-on learning and apprenticeship-style training

Younger generations learn from their elders how to interpret the position of the sun, moon, and stars to determine the time of day, the changing of seasons, and the appropriate times for planting and harvesting.

## Astronomical knowledge and environment

This experiential knowledge is essential for the Guji's subsistence-based lifestyle and is deeply integrated into their cultural identity.

The Guji's astronomical knowledge is not confined to a specialised or elite group, but is widely shared and practiced within the community, ensuring its continued relevance and adaptability to changing

environmental conditions.

## Guji names

Waaqaa/Waaqoo (sky or God)


Baatii (new moon)

Goobanaa (full moon)

Aduu (the Sun)

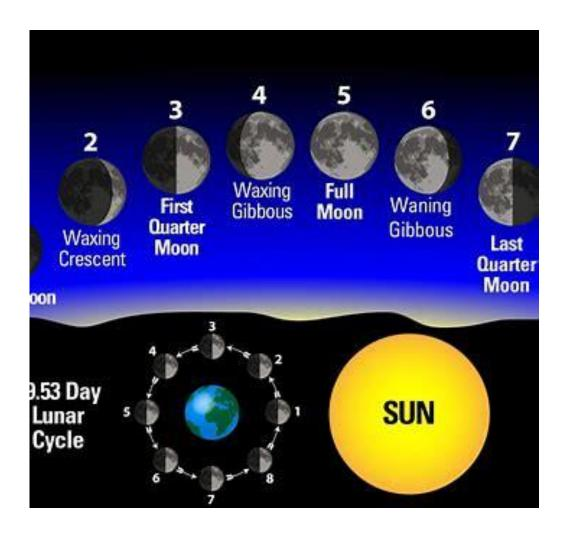
Urjii (stars)

Bakkalchaa (a bright planet such as Venus)



## The Guji Lunar calendar





## The Guji Sun clock

Dayya'a Boruu (down),

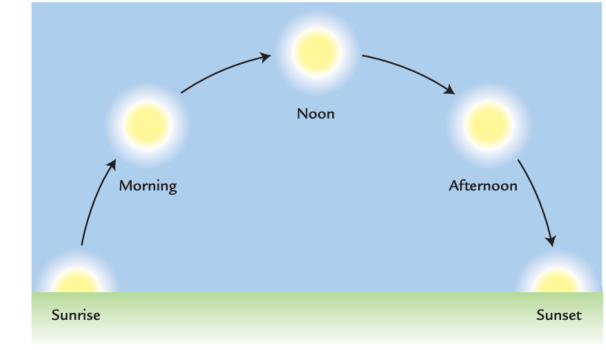
baya aduu (sunrise),

Waaree Gabaadduu (around 9am),

Waaree Dheertuu (around 11am) A

duu Utubaa Geette (12noon), Saafa (afternoon),

Seensuma Aduu (sunset), Dhi'a (evening), Halkan (night), Hoxxeessa Wolqixxaaye (midnight)



DHAWA GUJII' OR 'THE GUJI OROMO CALENDAR' (ኖጉ፯ ኦሮም ክላንደር) Birraa Arfaasaa Oromiyaa Bona Ganna Gujii Hageyya Ganna Adoolessaa Bona Maqaa Ji'ootaa Kalandarootaan Gujii Onkoleessa Qaamuu Badheessa Bitdotteessa Wocabajjii Adoolessa Hageyya Birraa Sadaasa Arraasaa Caansaa Ella Oromiyaa Onkololeessa Sadaasa Muddee Amajjii Ebla Waxabajjii Hageyya Fulbaana Gurraandhala Bitootessa Caamsaa Adoolessaa September October April July Gregorian November Deceember February March May June January August Ethiopia ጥቅምት **ሐም**ስ. መስከረም 1J-9C ተህሳስ TC११ने ने *መጋ*ቢት PRHS ንሃሴ. ሰኔ Shalbaana Deettii Karaabicha Gardaaduma Busaawaa Qaraa ከላንዶር Busaawaa Jidduu Busaawaa Eegee Gidaada Ruuda Gujii (กา.ชี. Areerii Badhoo Areerii Garbittii Adulaa Qaraa Adulaa Eegee Harrattuu Guyyootaa (Ayyaanota) Dhawa Deettii Garba Bitaa Qaraa Bitaa Jidduu Bitaa Eegee Soorsa Algaajima Arba Bolla Basaa Qaraa Basaa Eegee Carrawa Dureettii Dullattii Shalbaana Bidirsaa 

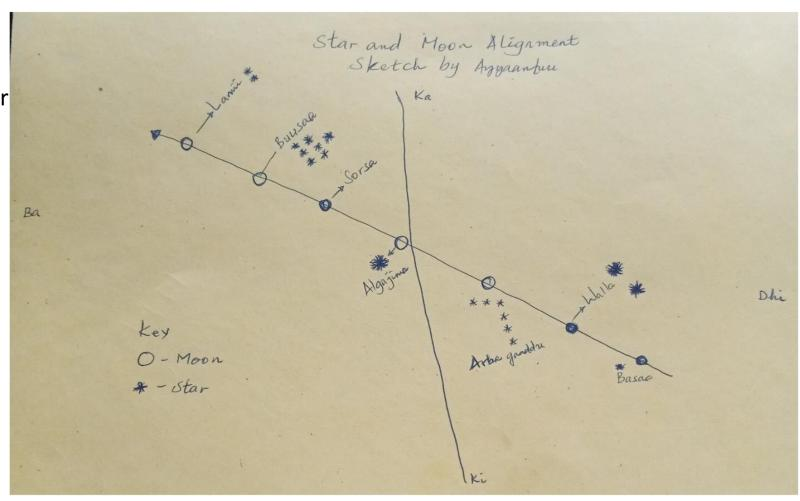
Compiled by Chari Boro Boriso (2020)

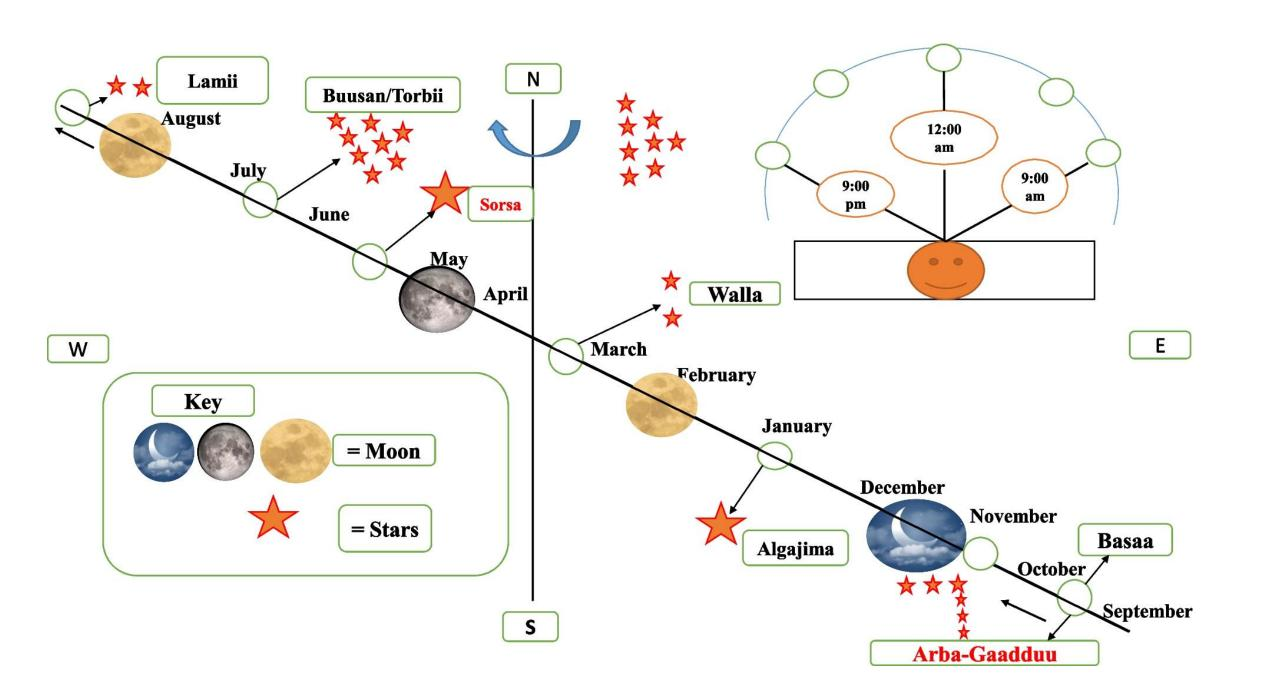
## Position of star and moon drawn by Ayyaantuu

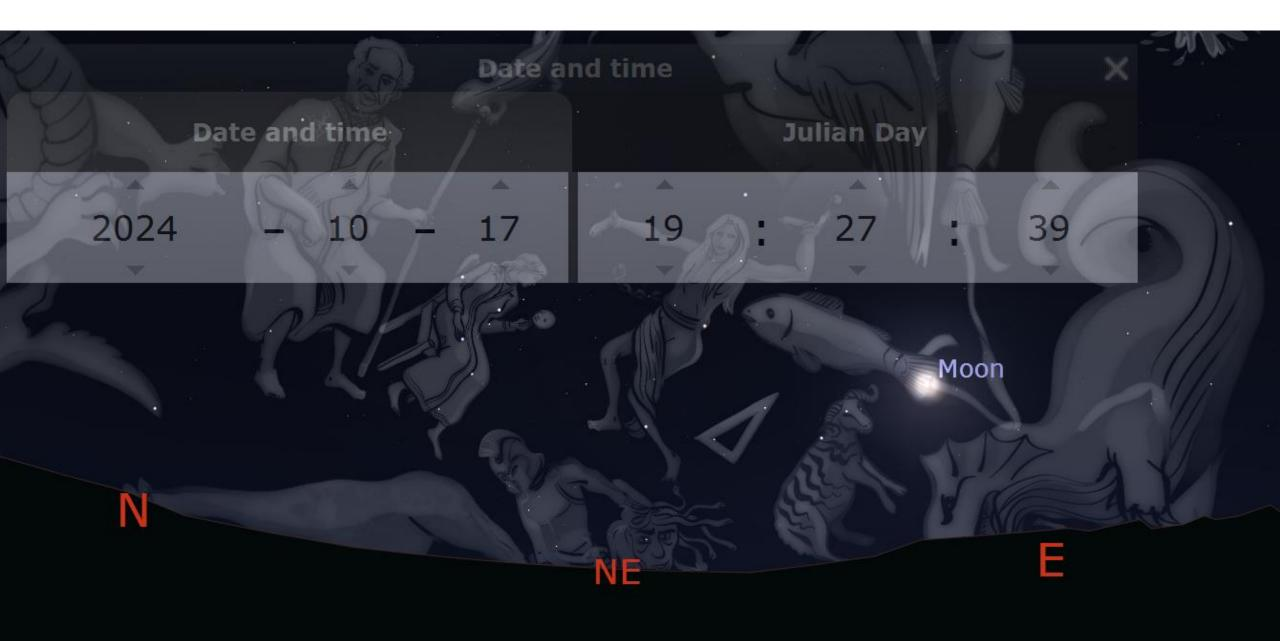
Indigenous weather forecasting among Gujii pastoralists in souther Ethiopia: Towards monitoring drought

Mekuria Guye, Abiyot Legesse & Yimer Mohammed

<u>Pastoralism</u> volume 12, Article number: 43 (2022)

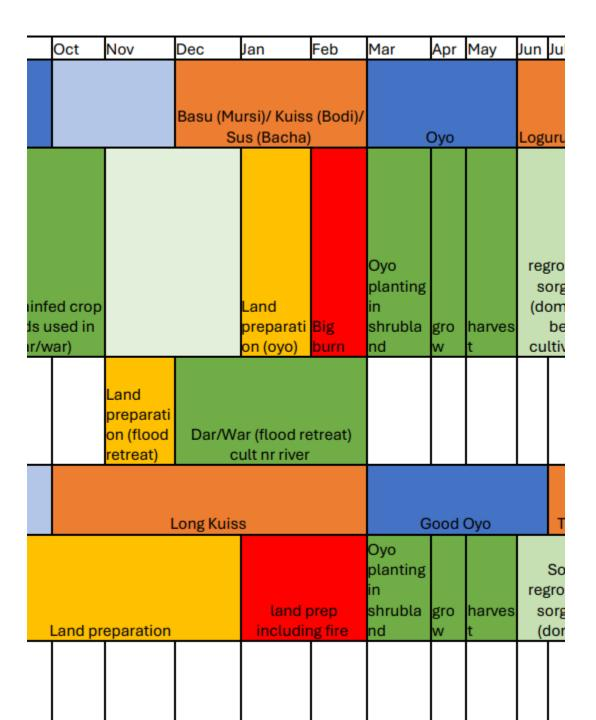






Initial compilation of data to compare actual and predicted seasonal events (Stephenson)

Lack of lining up = slippage and loss of synchronisation



€

Image from: Preliminary notes on the Stelae of Efrata and Gidim of northern Shoa Tekle Hagos, Annales d'Éthiopie Année 2000 <u>16</u> pp. 55-58





## The most famous example



#### New research reveals the 'spectacular' secrets of Britain's earliest stone circles

The two oldest stone circles in the country were built to align with the sun and moon

Katie Forster \* Saturday 20 August 2016 19:27 \* ... Comments











#### Investigating a simple question:

Were the designs and constructions of significant buildings in the ancient world significantly influenced by celestial phenomena?

## Significance and Influence

- Important characters (births, coronations, etc)
- Celestial predictions and calendar
- Agriculture
- Ceremony: religion and cultural practice
- Worship (of the heavens)
- Demonstration of knowledge and power

#### Celestial events

- Passage of time
- Messages and Responses from gods
- Range of phenomena and associated meanings



Caution!





## New ways of exploring old questions.....







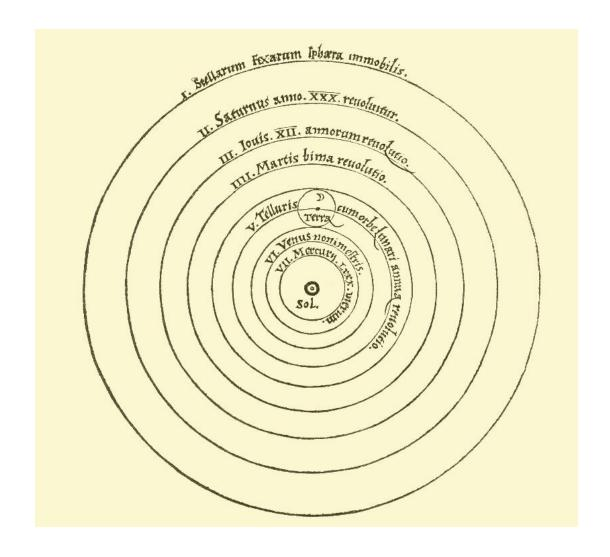
## Ptolemaic system




Schema huius pramissa divisionis Sphararum.



## Copernican System

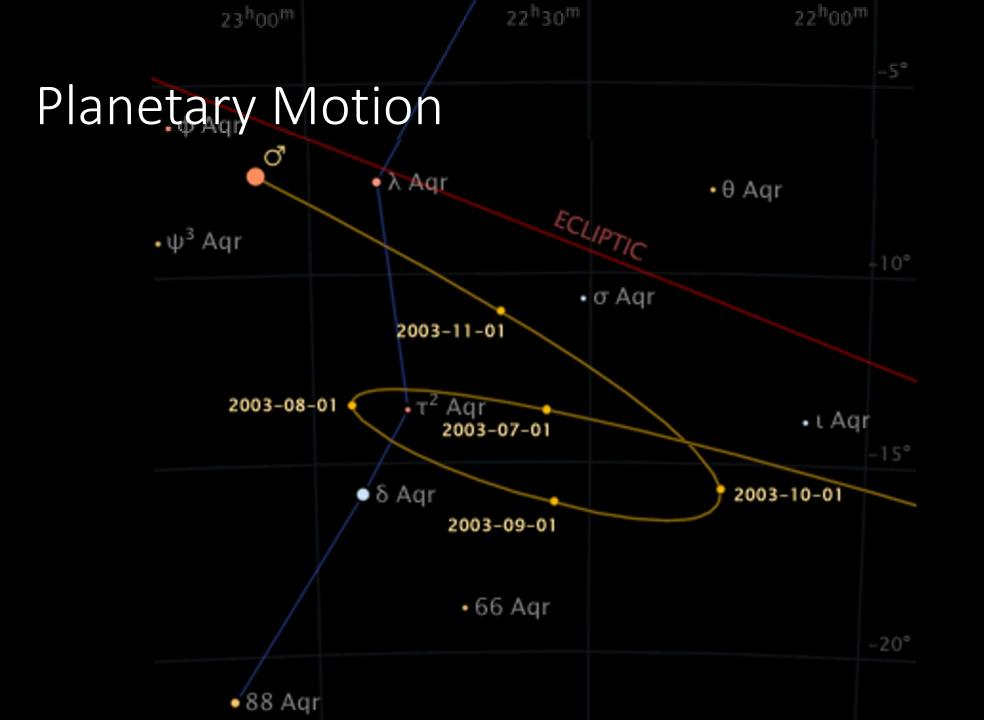






## Lunar phases



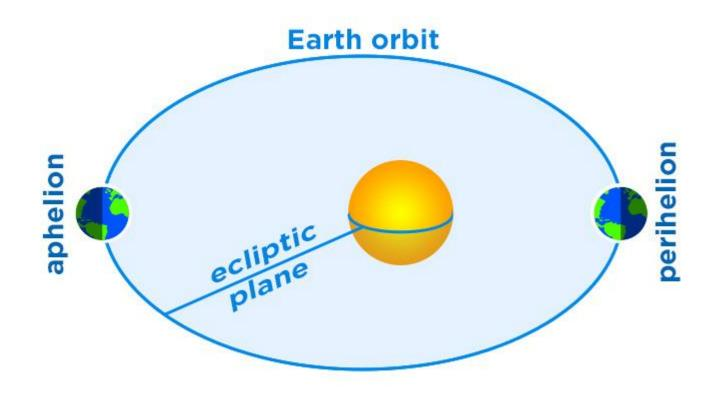


# Rising and Setting of stars

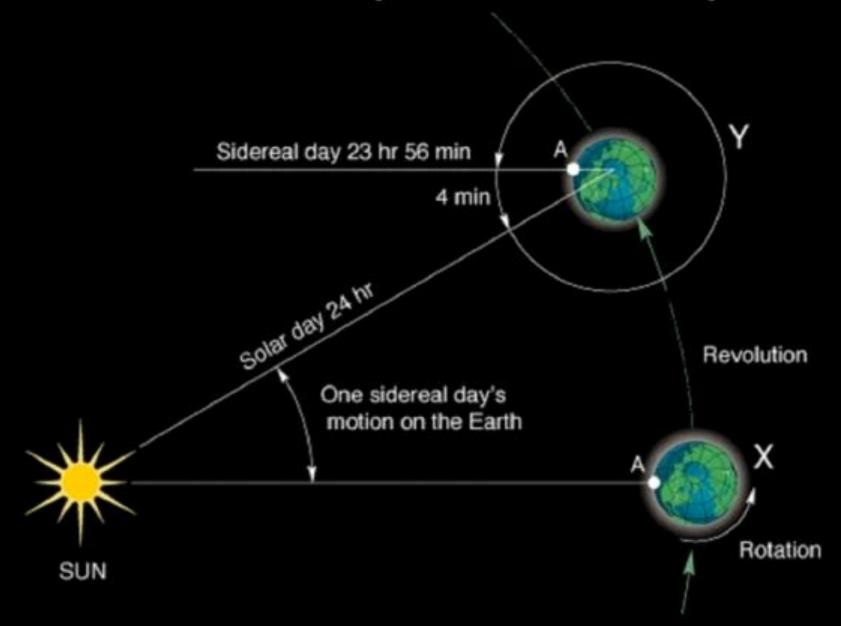
Mars

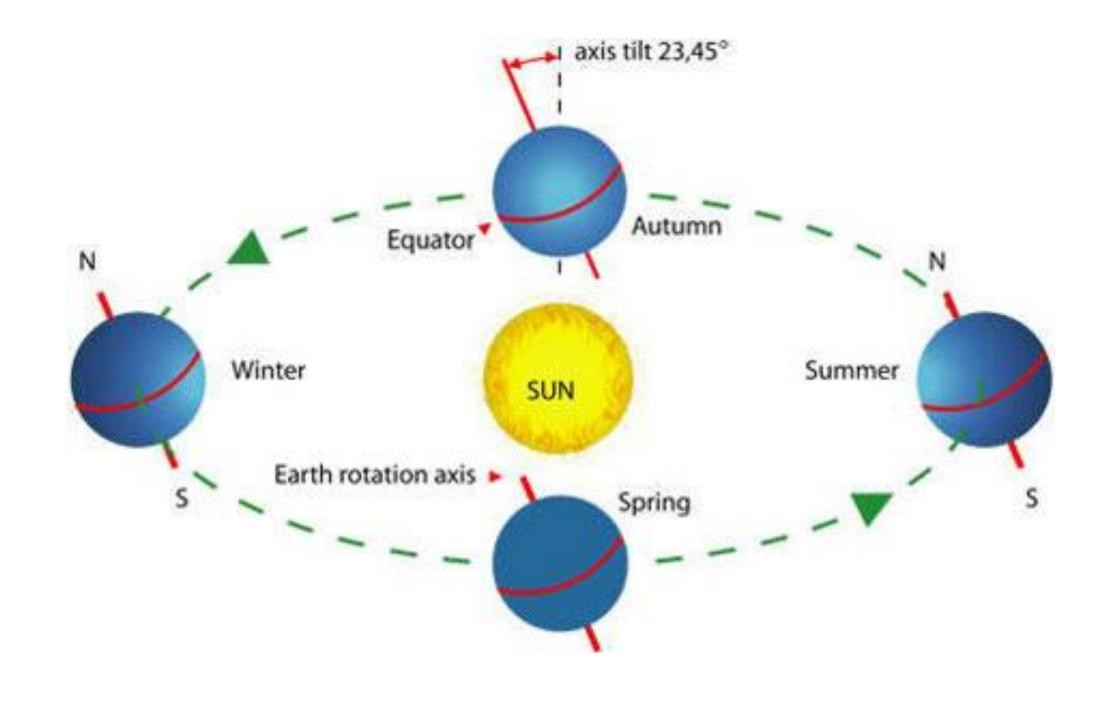
**Antares** 

## Complications...



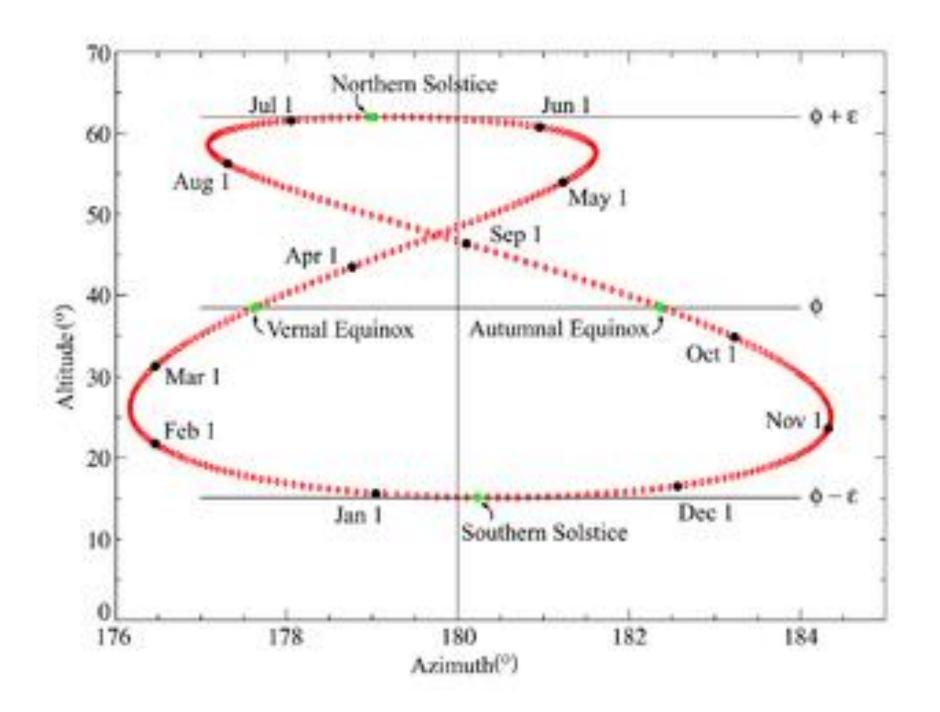
## Sidereal Day vs. Solar Day






## Analemma of the Sun

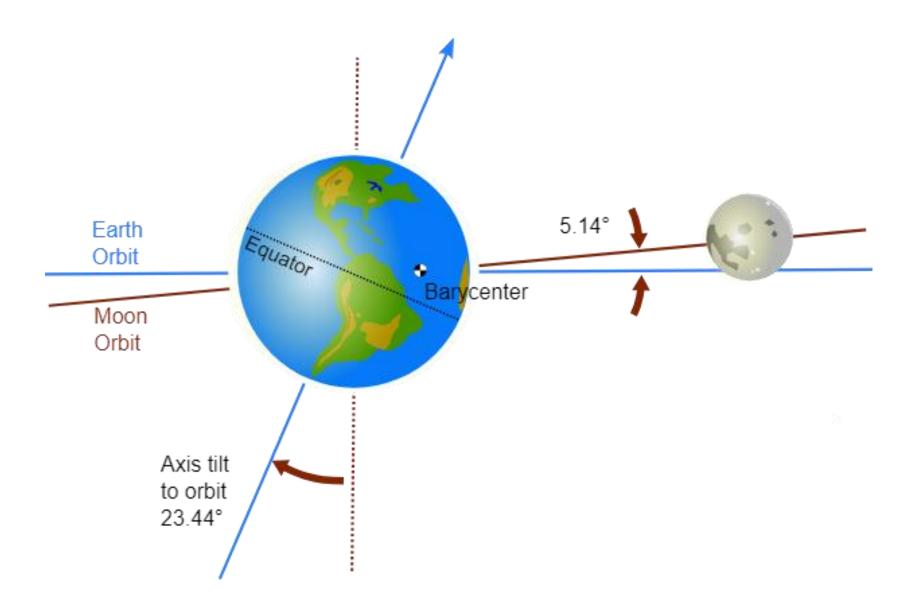




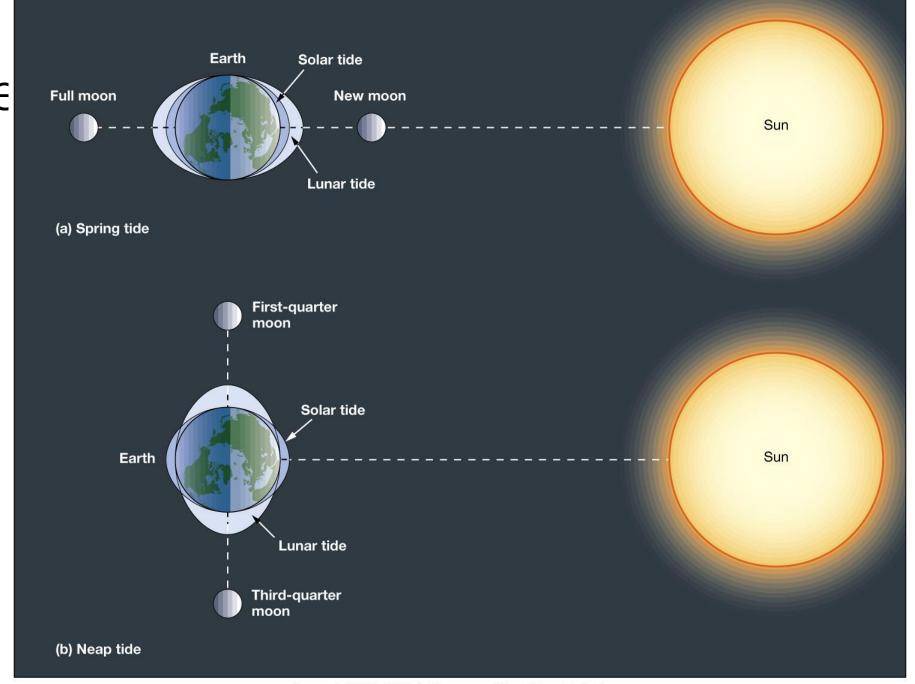
# Elliptical lunar orbit



## Tilt of Moon orbit



# Tide



Copyright © 2004 Pearson Prentice Hall, Inc.

# A project in Archaeoastronomy

- "The study of stars and stones"
- Astronomical events and observations greatly influenced the behaviours and practices of ancient civilisations
- Truly global



# Studying the Astronomy





## A project challenge:

You are the principal technologist in an ancient community and you have been asked to DESIGN and CONSTRUCT a temple.

- 1. Consider the nature of the community. Decide on something astronomical that is revered and worshipped for example, a particular constellation or planet.
- 2. Where is this community located? Consider global and local details.
- 3. What structure is required? What would be its purpose?
- 4. How will it be constructed?

## Investigating existing structures



**MOBILEFISH.COM** 



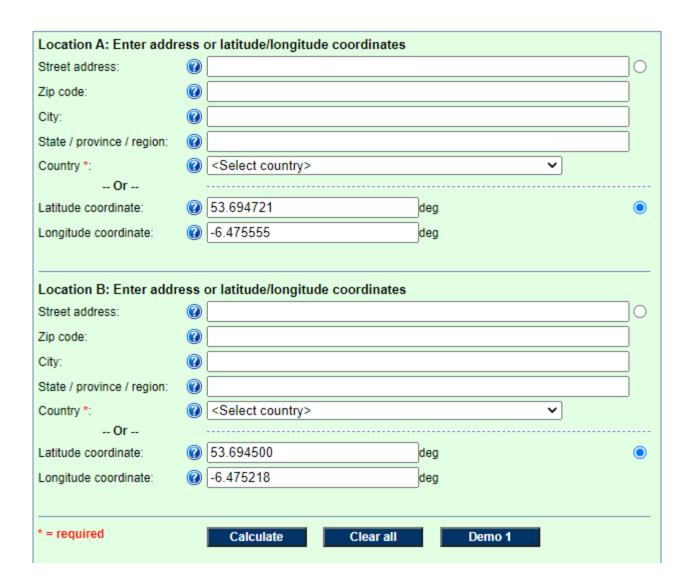
# Example: New Grange, Ireland



# Google Earth



### MobileFish

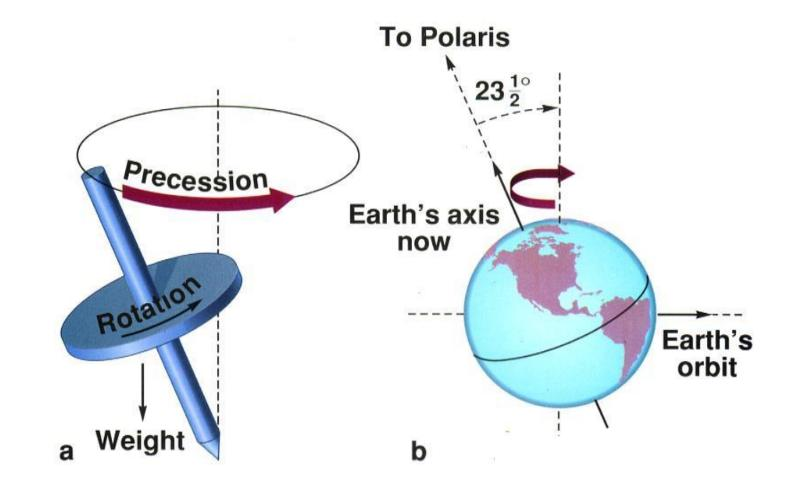


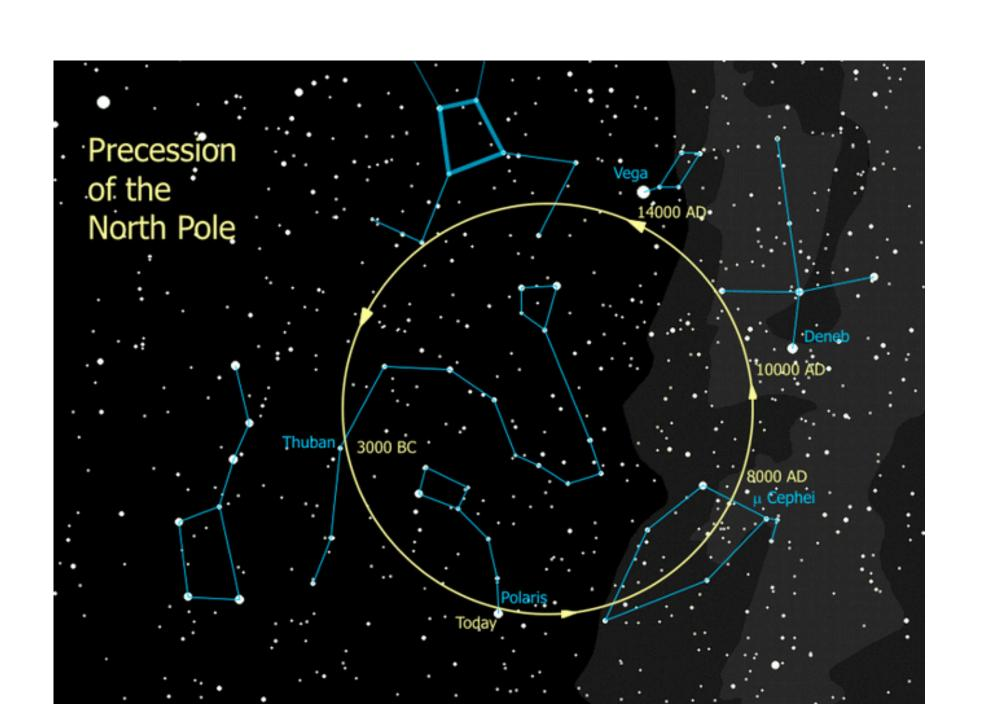


# Stellarium Sun Magnitude: -26.78 Absolute Magnitude: 4.83 RA/DE (J2000): 17h57m27.2s/-23° 26'14.3" RA/DE (of date): 17h58m47s/-23°26'18" Hour angle/DE: 20h48m56s/-23°26'18" Az/Alt(+137°)9'29"/+2°33'22" Distance: 0.38373625AU Apparent diameter: +0° 32'31.0" Earth, Newgrange Ireland, 38m 2021-12-21 09:12:59 FOV 60° 15.8 FPS

#### Uncertainties

- Refraction
- Absorption
- Precession (date?)
- And others....






#### Likelihood?

- Probability of alignment not being a fluke
- Null hypothesis
- Consider four cardinal and four solstitial points (sunrise and sunset, midsummer and midwinter)
- +/- 30' of arc (one degree overall)
- 16/360 = 0.044
- 2s accounts for 95.5% of normal distribution
- 2s just about ok!
- Can't repeat the experiment.....


# Other significant events?








## Alignment with geographical features

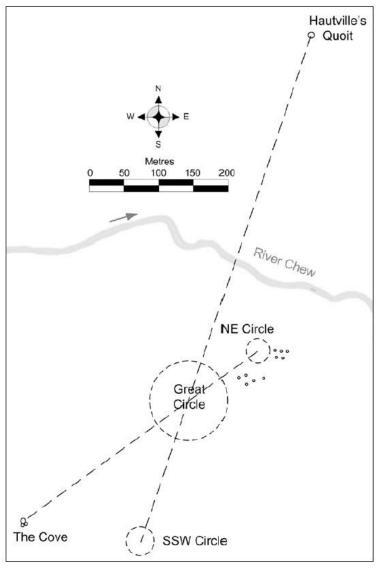


# Silbury Hill



#### Stanton Drew in Somerset, England






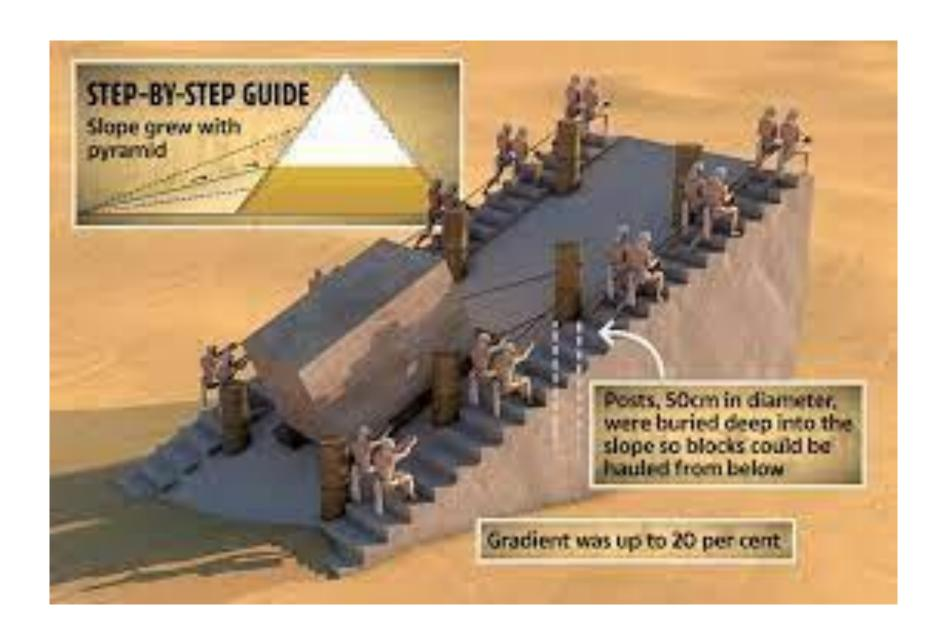
Alignments of the Stanton Drew circles and stones

## And how?





Working out how to do it.



# Meaningful for humans? Why do it?



# Al and Creativity







# Empathy: the necessity of being human?

- Self-awareness and identity
- Religious, cultural and sociological character
- More than just identifying patterns?
- Though that is a good start!







# Debating AI in Archaeology: applications, implications, and ethical considerations

Martina Tenzer, Giada Pistilli, Alex Brandsen and Alex Shenfield

Within archaeology, AI can process big data accumulated over decades of research and deposited in archives. By combining these capabilities, AI offers new insights and exciting opportunities to create knowledge from archaeological archives for contemporary and future research. However, the ethical implications and human costs are not yet fully understood. Therefore, we question whether AI in archaeology is a blessing or a curse.

# Debating AI in Archaeology: applications, implications, and ethical considerations

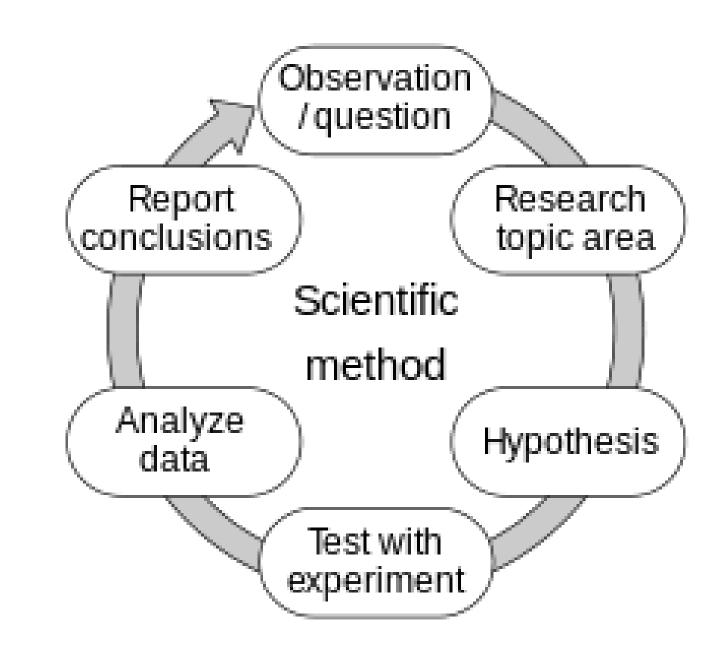
Martina Tenzer, Giada Pistilli, Alex Brandsen and Alex Shenfield

Within ASTRONOMY? AI can process big data accumulated over decades of research and deposited in archives. By combining these capabilities, AI offers new insights and exciting opportunities to create knowledge from archaeological archives for contemporary and future research. However, the ethical implications and human costs are not yet fully understood. Therefore, we question whether AI in archaeology is a blessing or a curse.

# A range of disciplines:

- Astronomy
- Anthropology
- History
- Geography
- Mathematics
- Religion
- Engineering
- Art and Design

Scientific Method exemplar



# Having a go!

- Google Earth
- MobileFish
- Stellarium



Q Search Wikipedia Search

#### List of stone circles

Contents [hide]

(Top)

Article Talk



#### **≡** List of stone circles

文 1 language ∨

Article Talk Read Edit View history Tools ✓

From Wikipedia, the free encyclopedia

This is an incomplete photographic list of stone circles.

#### Australia [edit]

See also Aboriginal stone arrangement Stone circles in Australia are sometimes revered as sacred sites by Australian Aboriginal people's. While often small, there are some large stones comparable to their European counterparts, particularly in Victoria. While some are small and not well attended, others are well-known, for instance the stone arrangements in Victoria at Carisbrook and Lake Bolac.<sup>[1]</sup>

#### Brazil [edit]

See also Parque Arqueológico do Solstício.[2]



# A range of disciplines:

- Astronomy
- Anthropology
- History
- Geography
- Mathematics
- Religion
- Engineering
- Art and Design
- Al
- Meteorology