The Arches Reference Data Management Tool

Alison Dalgity, Getty Conservation Institute Dennis Wuthrich, Farallon Geographics <u>Phil Carlisle, Historic England</u> Ioannis Avramides, World Monuments Fund David Myers, Getty Conservation Institute

Photo: https://www.flickr.com/photos/slaioo/







Categorize
Describe
Explain its significance

...as any fule kno...

<u>Acropolis</u>

Archaeological site Settlement Military Building



You need a knowledge organization system.







Silver (color)

Semantics are important

X TH OLYMPIAD

LOS ANGELES
1932

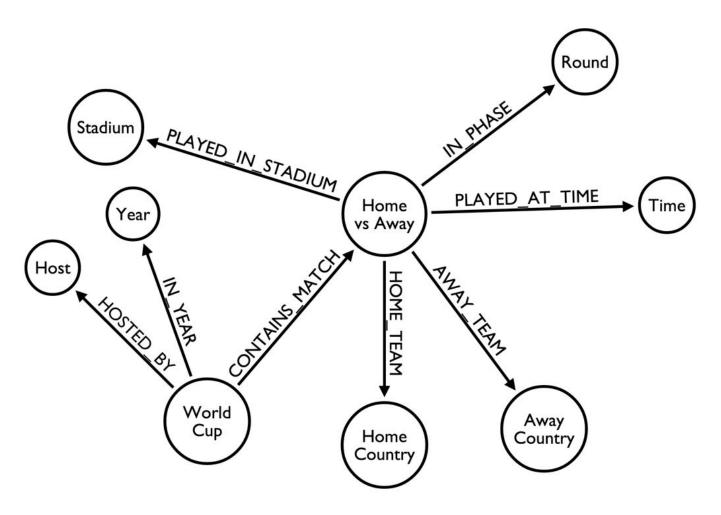


People, Events, Activities are important





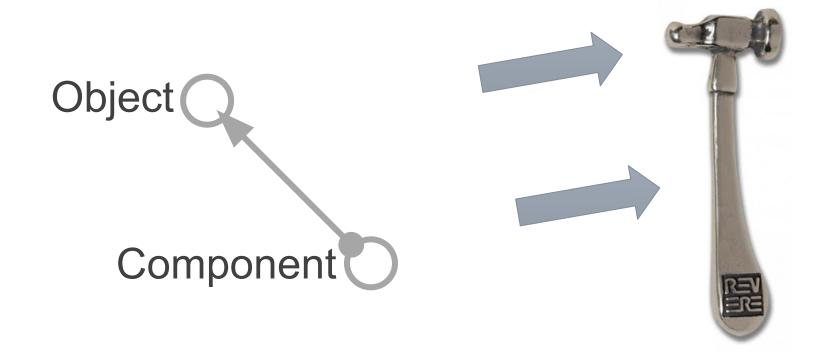
Graph Data Structure

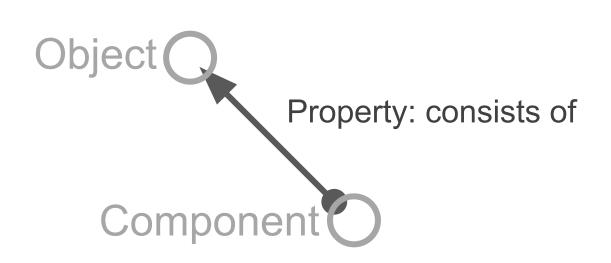




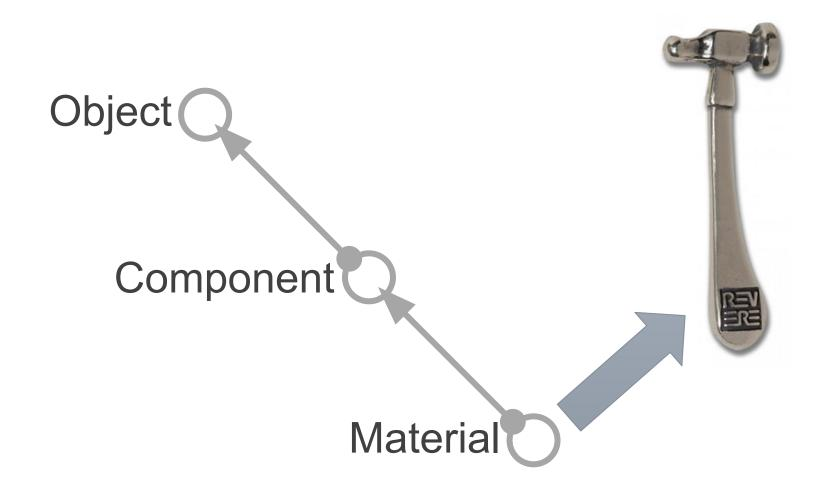
Object O

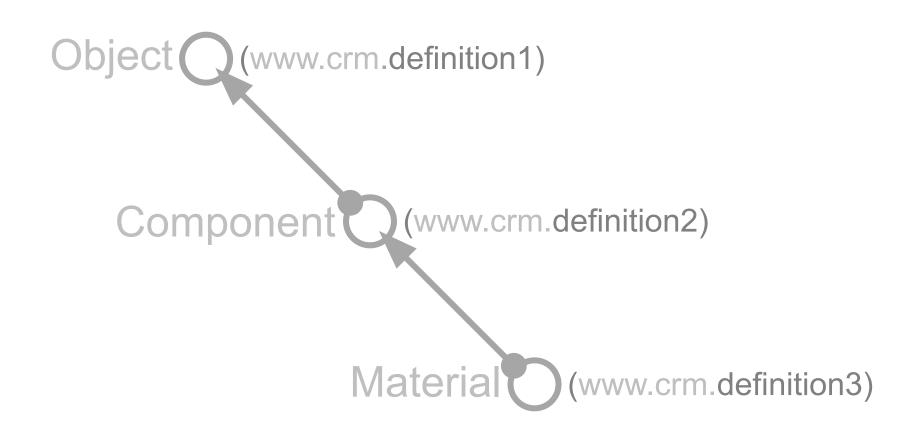


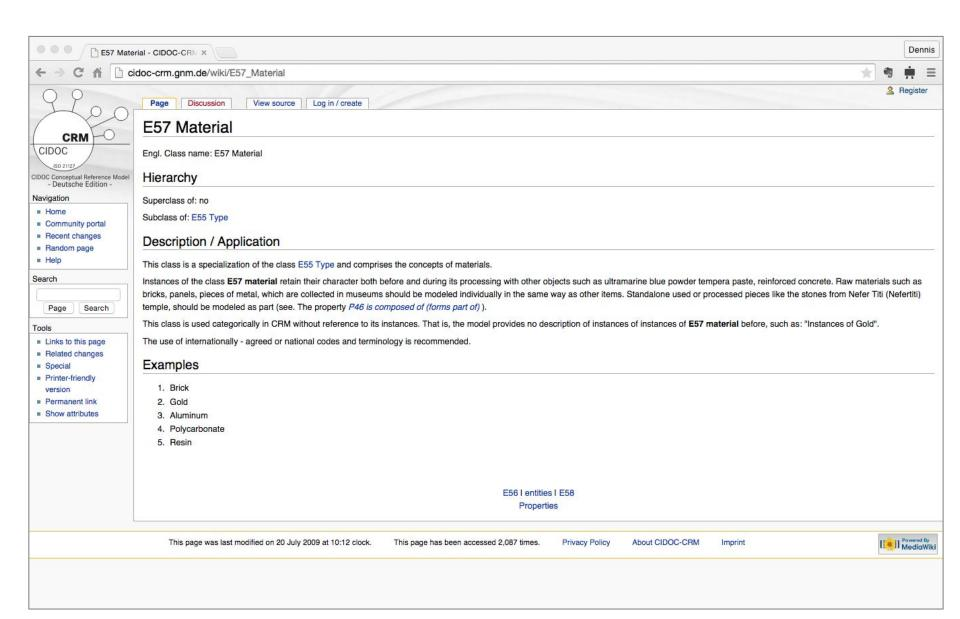


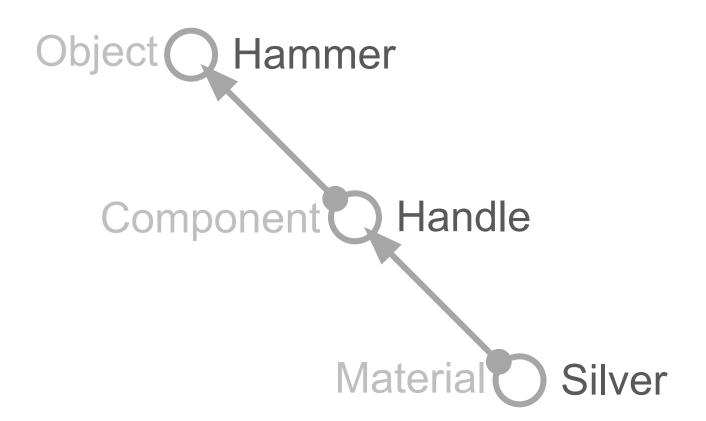




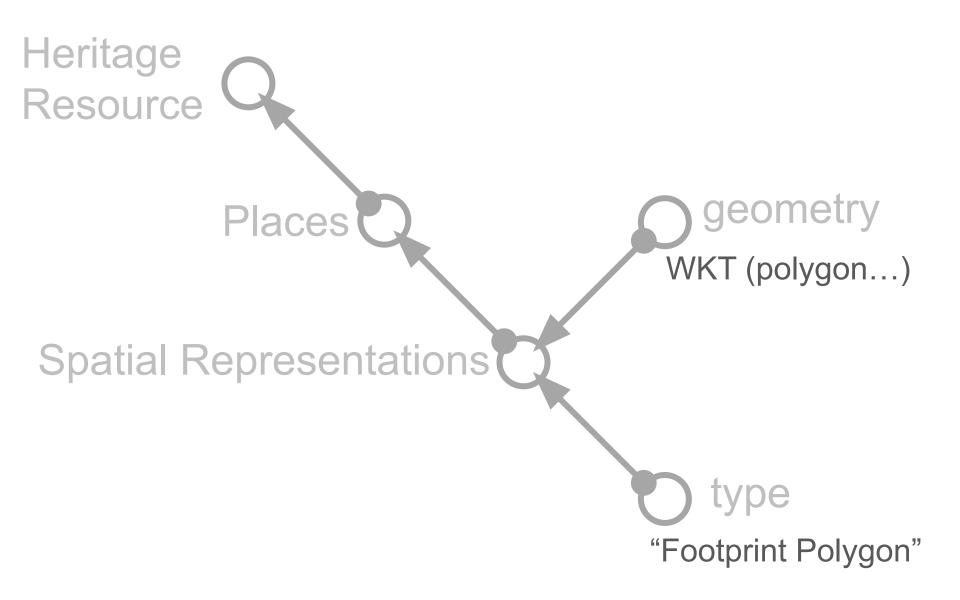








Silver, Silber, Plata, 銀, ασήμι

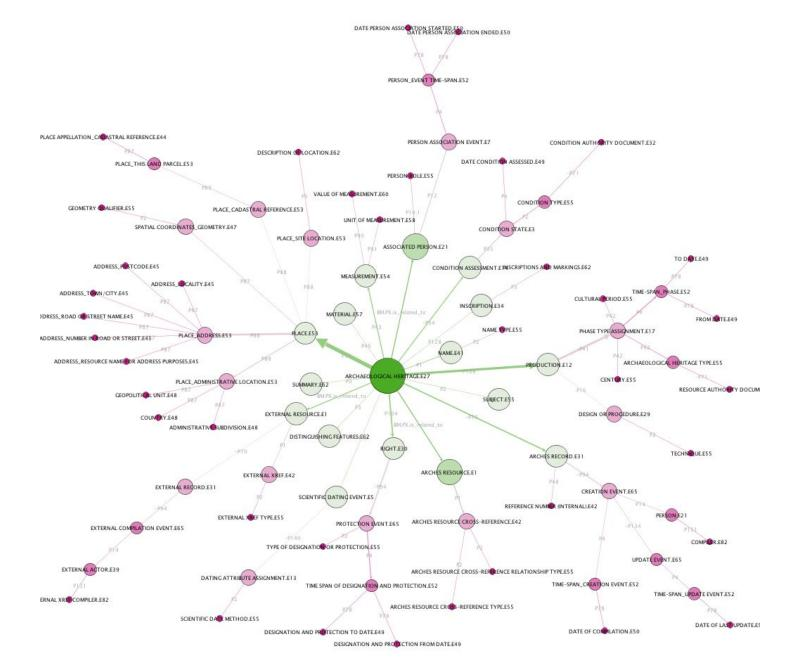


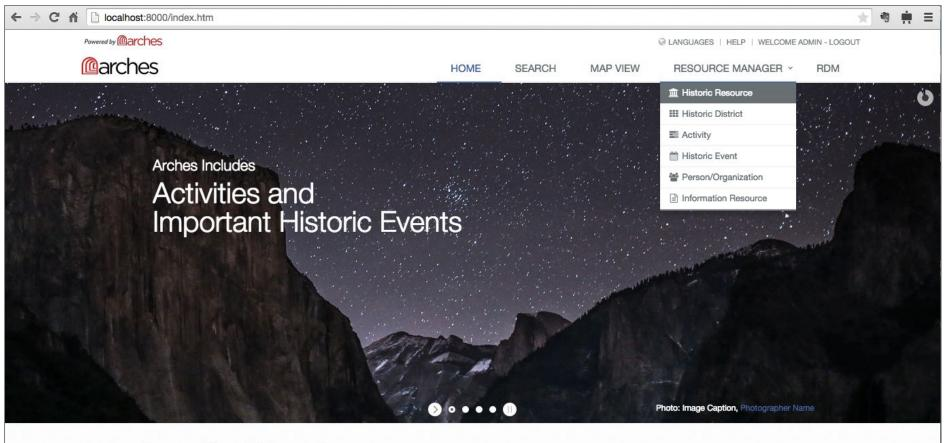
Resource

Places

Addresses
Silver Street

Spatial Representations





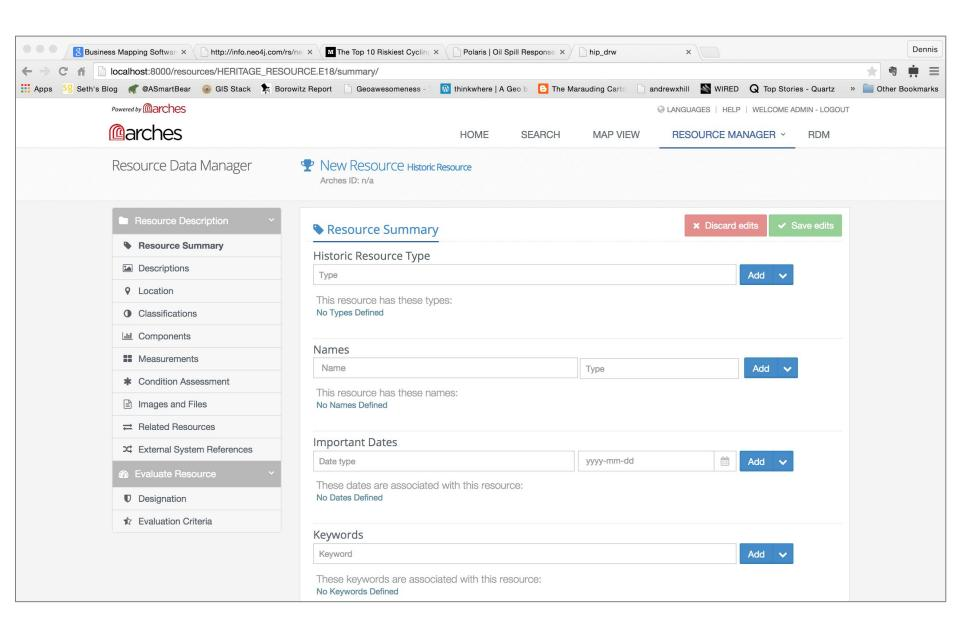
Arches Powers HistoricPlacesLA

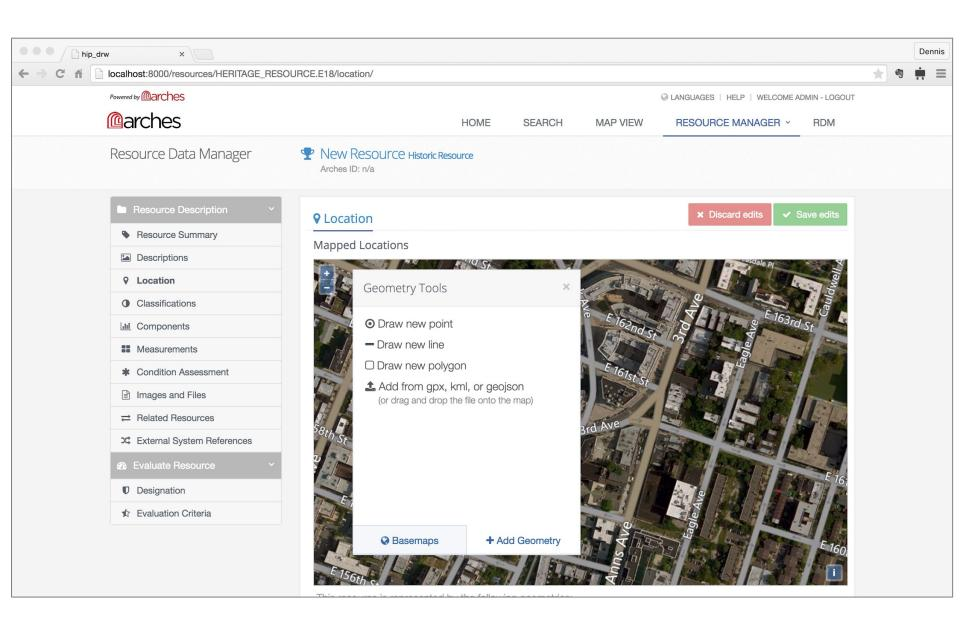
Los Angeles is taking a significant step to protect its rich heritage by publishing HistoricPlacesLA (HPLA) on Arches v3.0 and Arches-HIP 1.0. HPLA presents cultural heritage information collected as part of SurveyLA - a citywide survey to identify and document historic resources representing significant themes in the city's history.

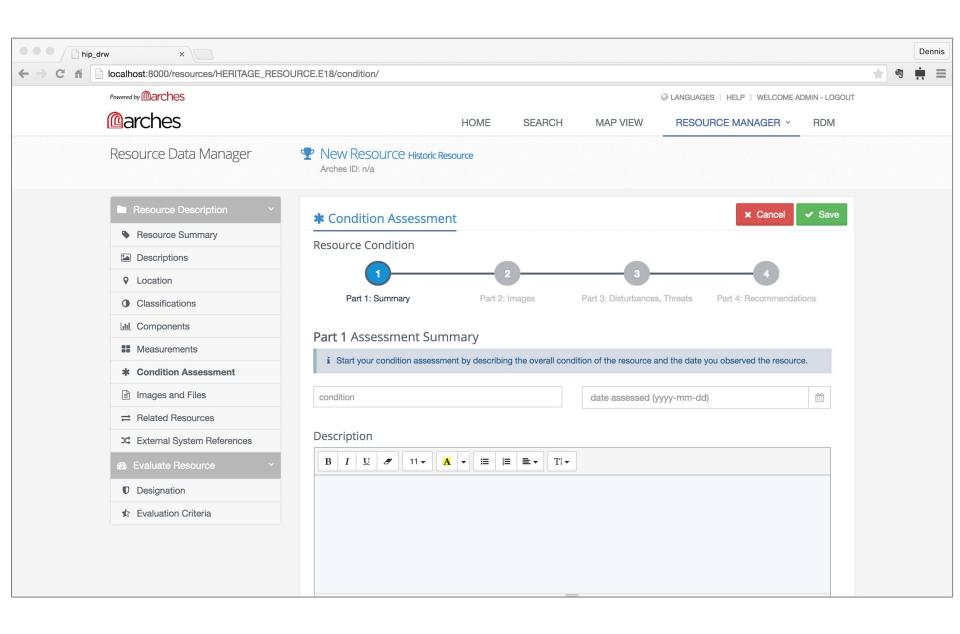


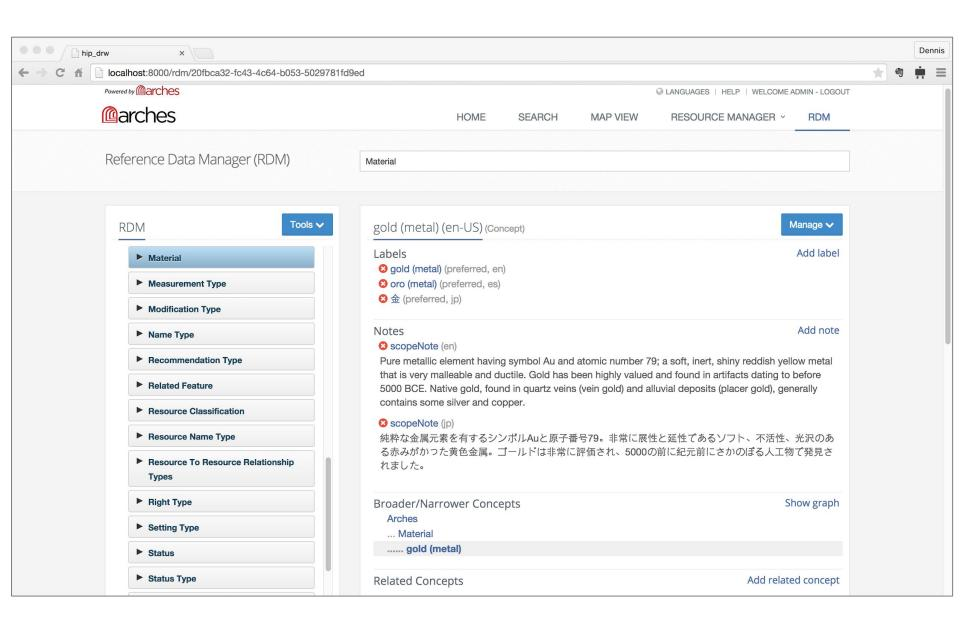
Featured Heritage

These are some of the interesting cultural heritage stories in Arches-HIP (Heritage Inventory Package)










Arches



creates self-describing data













Thanks.

www.archesproject.org

<u>dwuthrich@fargeo.com</u> <u>adalgity@getty.edu</u> <u>philip.carlisle@HistoricEngland.org.uk</u>